# Yakima River Basin Water Enhancement Project, Washington

# Damsite and Structure Review Team Report

Bureau of Reclamation Boise, Idaho January 1984

# TABLE OF CONTENTS

	Page
TRANSMITTAL	
Organization of Team and Purpose of Report	1
Summary and Conclusions	23
Concurrence	З
PURPOSE AND AUTHORITY	З
Location	3
PROBLEMS AND ISSUES	5
Water Shortage on Presently Irrigated Lands	5
New Irrigation Development on Yakima Indian Reservation	6
Anadromous Fish	б 7
Resident Fishery	7
Hydroelectric Power	7
	8
Water Quality	8
Wildlife	9
Recreation	9
New Irrigation Development of Nonreservation Lands	9
RESOURCE_CAPABILITY	9
MEASURES TO MEET NEEDS	11
Identification	11
Reservoirs and Hydroelectric Powerplants	13
PROJECT AREA	20
Regional Geology	15 .
Seismicity	16
SITES EXAMINED	17 '
BUMPING LAKE ENLARGEMENT	17
Introduction	17
Description	17
	18
Relocations	19
Breaching of Existing Dam	
Environmental Considerations	20
Geology of the Site	21
Data Reviewed	21
Damsite and Reservoir Geology	21
Design	24
Data Reviewed	24
	24
Spillway and outlet works	25
	25
For Appraisal Design	25
	25

	э <b>х</b>	Page
CLE ELUM ENLARGEMENT		
Introduction		26
Previous Studies		26
Description		26
Hydrology	• • • • •	27
Environmental Considerations		28
Geology of the Site		28
Data Reviewed	• • • • •	28
Site Geology		28
Design	• • • • •	
Data Reviewed		29
Structural Features		29
Embankment Dam		29
Embankment Dam		29
Spillway and Outlet Works		30
Additional Data Required		31
DE VIL 'S TABLE DAM AND RESERVOIR		31
Introduction	• • • • •	31
Description		31
Hydrology	• • • • •	31
Environmental Considerations		32
Geology of the Site		32
Data Reviewed		32
Site Geology		32
Design		33
Data Reviewed		33
Structural Features		33
Additional Data Required		33
For Elimination Process		33
For Appraisal Design		34
EAST SELAH REREGULATING RESERVOIR	• • • •	34
Introduction		34
Description		34
Feasibility Analysis and Conceptual Design		35
Gravel Pit Operation		35
Ground Water		35
Seepage		35
Dikes		36
Structures		36
Operation		37
Geology		38
Data Reviewed		38
Site Geology		38
Design		39
Data Reviewed		39
Structural Features		39
Additional Data Required		40

i

		Page
	FORKS DAM AND RESERVOIR	41
	Introduction	41
		41
		41
	Fruinemental Considerations	
	Environmental Considerations	42
	Geology of the Site	43
	Data Reviewed	43
	Site Geology	43
	Design	43
	Data Reviewed	43
	Structural Features	44
	Embankment Dam	44
	Spillway and Outlet Works	44
	RCC (Roller-Compacted Concrete)	
		44
	Additional Data Required	45
	For Elimination Process	45
	For Appraisal Design	46
	HORSETAIL DAM AND RESERVOIR	46
	Introduction	46
	Description	47
	Hydrology	47
	Environmental Considerations	47
	Geology of the Site	48
	Data Reviewed	48
	Site Geology	48
	Design	48
	Data Reviewed	
		48
	Structural Features	49
	Embankment Dam	49
	Concrete Arch Dam	49
	Roller-Compacted Concrete Dam (RCC)	50
	Spillway and Outlet Works for an Embankment Dam	50
	Additional Data Required	50
	For Elimination Process	50
	For Appraisal Design	50
	TIETON (RIMROCK) DAM AND RESERVOIR ENLARGEMENT	51
	Introduction	51
	Previous Studies	51
-	Description	52
		53
	Environmental Considerations	53
	Geology of the Site	54
	Data Reviewed	54
	Site Geology	54

13.17

1-10

:

•

i -

.....

۰.

ŀ

•

	Page
Design	55
Data Reviewed	
Structural Features	
Embankment Dam	55
Spillway and Outlet Works	56
Additional Data Required	56
For Elimination Process	56
For Appraisal Design	57
WYMER DAM AND RESERVOIR AND AFTERBAY DAM	58
Introduction	58
Description	58
Hydrology	58
Environmental Considerations	59
Geology of the Site	60 60
Data Reviewed	60
Design	60 60
Data Reviewed	60
Structural Features	61
Embankment Dam	61
Spillway and Outlet Works for Rockfill Dam	61
RCC (Roller-Compacted Concrete) or Concrete Buttress .	62
Additional Data Required	62
For Elimination Process	62
For Appraisal Design	62
SATUS DAM AND RESERVOIR	63
Introduction	63
Previous Studies	63
Description	63
Hydrology	64
Data Reviewed	- 64
Site Geology	64 65
Design	65
Data Reviewed	65
Structural Features	65
Embankment Dam	65
RCC (Roller-Compacted Concrete) Dam	66
Spillway and Outlet Works for an Embankment Dam	66
Additional Data for Appraisal Design	67
SIMCOE DAM AND RESERVOIR	67
Introduction	67
Previous Studies	67
Description	68
Hydrology	68

1

1

- 22.22

D 2

		Page
	Geology of the Site	69
	Data Reviewed	69
2	Site Geology	69
	Design	69
	Data Reviewed	69
	Structural Features	69
	Embankment Dam	69
	Spillway and Outlet Works for Embankment Dam	71
	Additional Data for Appraisal Design	71
TAMP	ICO DAM AND RESERVOIR	71
	Introduction	71
	Previous Studies	72
	Description	72
	Hydrology	73
	Geology of the Site	73
	Data Reviewed	73
	Site Geology	73
	Design	74
	Data Reviewed	74
	Structural Features	74
	Embankment Dam	74
	RCC (Roller-Compacted Concrete) Dam	74
	Spillway and Outlet Works for an Embankment Dam	75
	Additional Data Required	75

# TABLES

1.1.1


1. total

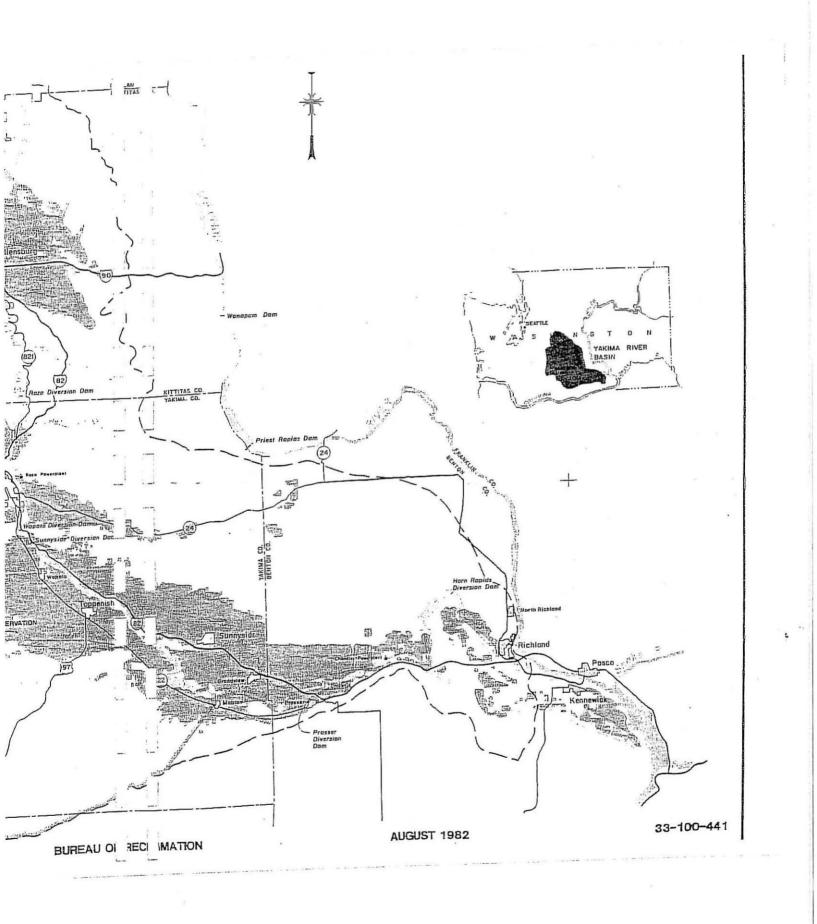
The second


#### Table No. P age 1 Recommended Daily Average Minimum and Optimum Instream Flows (Listed in Approximate Order Going Downstream) . . 6a Average Annual Flood Damages Anticipated in the 2 8 3 Potential Storage Sites Discarded During Phase 1 . . . 12 97 - E Potential Plan Elements for Consideration in Phase 2 . . 4 . 13 5 Hydrologic and Hydroelectric Power Data for Potential Reservoirs . . . . . . . 14

MAPS

Yakima River	Basin (3	3-100-141	) .			-							Precedes	Page	]
Yakima River	Basin Sc	hematic .								•			Follows	Page	4
Potential Re	servoir S	Sites (33-	100-4	44)		•	•	•		•	٠	-	Follows	Page	13
East Selah Re	eregulati	ng Reserv	oir (	33-	100	)-44	5)						Follows	Page	13







### DAMSITE AND STRUCTURE REVIEW TEAM REPORT

## YAKIMA RIVER BASIN

WATER ENHANCEMENT PROJECT, WASHINGTON

### TRANSMITTAL

### Organization of Team and Purpose of Report

The following report was prepared by the Damsite and Structure Review Team established to fulfill the requirements of reclamation Instructions, Part 133, which state in part that "As a part of the plan formulation process, a Damsite and Structure Review Team shall review damsites to be included in the feasibility report. The team will be composed of regional and project personnel, an earth dams designer, a concrete dams designer, and a geologist from the Engineering and Research Center."

A Damsite and Structure Review Team comprised of the following members was formed for this project:

John Doty	E&R Center	Western Geology Branch
Thomas Luebke	E&R Center	Embankment Dams Section
Harold Blair	E&R Center	Concrete Dams, Spillways,
		and Outlets Section
Dan Magleby	Regional Office	Geology Branch
Al Kennedy	Regional Office	Planning Engineering Branch
Gary Kitterman	Yakima River Basin	Civil Engineer (Study Team
· · · · · · · · · · · · · · · · · · ·		Leader)

Warren Dunkin, Plans Coordination and Engineering Branch, Division of Planning Technical Services, E&R Center, accompanied the team.

Travel period (dates): November 1, 1982, through November 8, 1982. E&R Center participants arrived Sunday evening, October 31, 1982, because commercial travel schedules into Yakima are limited.

Places or offices visited: Potential reservoir sites in the Yakima River basin and the Yakima Project Office.

Synopsis of Trip.--Regional and E&R Center personnel met in the conference room of the Yakima Project Office the morning of November 1, 1982. Also participating in the meeting were Steve Mitchell, Department of Ecology, State of Washington, and Onni Perala, Yakima Project Hydrologist.

Gary Kitterman, YRBWEP Study Team Leader, gave a brief history of the Yakima Project and explained the study team's report on Phase 1 of the YRBWEP feasibility study. This report identified 35 potential storage sites on the Yakima River basin. These sites were evaluated and the study recommended 11 sites for further detailed study which are scattered throughout the Yakima basin.

1

Onni Perala, Yakima Project Hydrologist, discussed the present operations of the Yakima project and explained the water shortages on presently irrigated lands in dry years.

The damsite review team then proceeded to inspect the ll potential storage sites recommended for further detailed study. The purposes of the review were to:

1. Familiarize the DSRT and the D-700 coordinator with the potential reservoir sites

2. Provide the DSRT an opportunity to evaluate each site

3. Provide the DSRT an opportunity to discuss the data requirements and deficiencies related to site evaluations

4. Provide the DSRT an opportunity to divide up assignments for preparation of the team report

 Make preliminary recommendations on the subsurface exploration program

6. Make recommendations for topographic and surface geologic mapping

Late Saturday afternoon, November 6, the DSRT returned to Wymer to look at the potential pumping plant site along the Yakima River. This was the last stop on the field inspection trips.

On Sunday, November 7, the DSRT met in the conference room of the Yakima Project Office to discuss the findings of the week's field inspection trips.

This report is a result of the Yakima River Basin Water Enhancement Project Damsite and Structure Review Team reviews.

# SUMMARY AND CONCLUSIONS

All 11 sites were visited and following is the type of dam recommended for each site:

1.	Bumping Lake Enlargement	Zoned earthfill embankment
2.	Cle Elum Enlargement	Earthfill embankment and dikes
3.	Devils Table	Eliminate, go to Mile 4 damsite
4.	East Selah Reregulating Reservoir	Earth dikes
5.	Forks	Earthfill embankment or RCC cent

Earthfill embankment or RCC center section with zoned earthfill dikes 6. Horsetail

7. Tieton Enlargement

B. Wymer

8a. Wymer Afterbay

9. Satus

10. Simcoe

11. Tampico

Thin arch concrete dam and rockfill dike

Rockfill embankment

Concrete-faced rockfill embankment

Same as Wymer

Zoned earthfill or RCC

Zoned earthfill

Zoned earthfill or RCC

There are many options for outlet structures and spillway structures, and these options are explained in the report.

# CONCURRENCE

3

This report was prepared in the Planning Branch of the Regional Office under the direction of the damsite review team leader. A copy was sent to each member of the review team and their comments have been incorporated into the final report.

The continuation of planning and design of selected projected features will be in accordance with the findings, procedures, and conclusions contained in this report.

Regional Director Pacific Northwest Region

Assistant Commissioner Engineering and Research

10-15-84

Date

Date