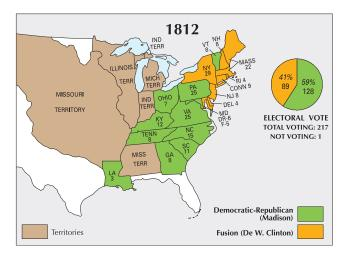
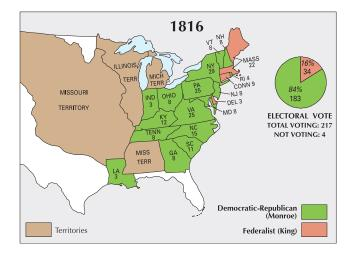
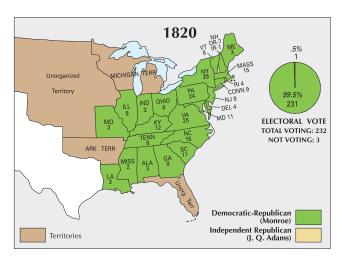
PRESIDENTIAL ELECTIONS 1812-1824

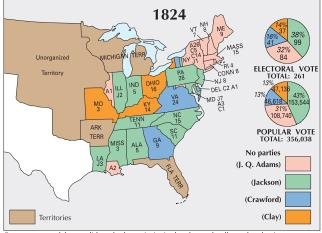
ELECTORAL VOTES

Page 2 in a set of 15.









Because none of the candidates had a majority in the electoral college, the election was decided in the House of Representatives, where J.Q. Adams was chosen President.



Electoral vote maps reproduced from the National Atlas map "Presidential Elections 1789–2008", published 2009.
Please consult the nationalatlas.gov™Web site for ordering information.

This map is available at: http://nationalatlas.gov/printable.html

Numbers within states reflect electoral vote by candidate. States are shown proportionately divided if electoral vote was split. 1796–1968 maps compiled by Hammond, Inc., 1969.

U.S. Department of the Interior U.S. Geological Survey