PRESIDENTIAL ELECTIONS 1892-1904

1896



ELECTORAL VOTE MINOR TOTAL: 447

POPULAR VOTE

TOTAL: 13,923,102

Republican (McKinley)

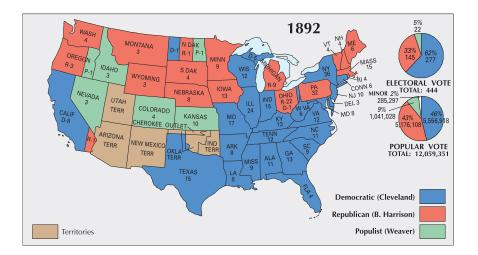
Democratic (Bryan)

CONN

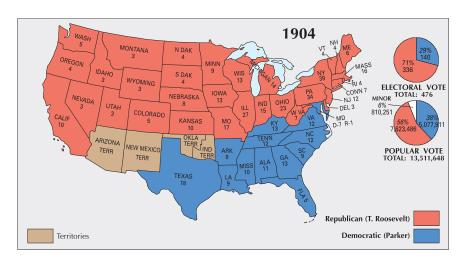
- NJ 10

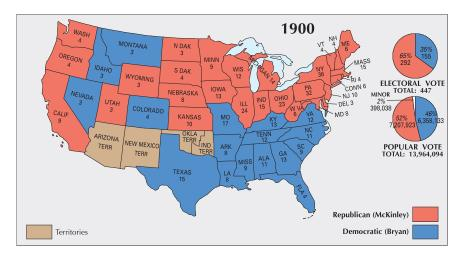
- DEL 3

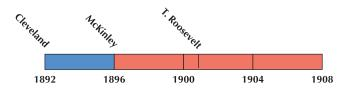
MD 8



national*atlas*.gov







4

NEVADA

UTAH

ARIZONA

TERR

OREGON

CALIF R-8

Territories

MONTANA

WYOMING

COLORADO

NEW MEXICO

TERR

N DAK

S DAK 4

NEBRASKA

KANSAS

10

OKLA TERR

TEXAS

IOWA

MO 17

Electoral vote maps reproduced from the National Atlas map "Presidential Elections 1789–2008", published 2009. Please consult the nationalatlas.gov™ Web site for ordering information.

This map is available at: http://nationalatlas.gov/printable.html

Numbers within states reflect electoral vote by candidate. States are shown proportionately divided if electoral vote was split. 1796–1968 maps compiled by Hammond, Inc., 1969.

U.S. Department of the Interior U.S. Geological Survey

The National Atlas of the United States of America