
national atlas. gov Mere We Are

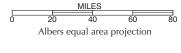
SOUTH DAKOTA

PRECIPITATION

Precipitation varies widely across the United States, from a low of 2.3 inches per year in California's Death Valley to a high of 460 inches on Hawaii's Mount Waialeale. Nevada ranks as the driest state, with an average annual precipitation of 9.5 inches, and Hawaii is the wettest, at 70.3 inches. The average annual precipitation for South Dakota is 19.11 inches.

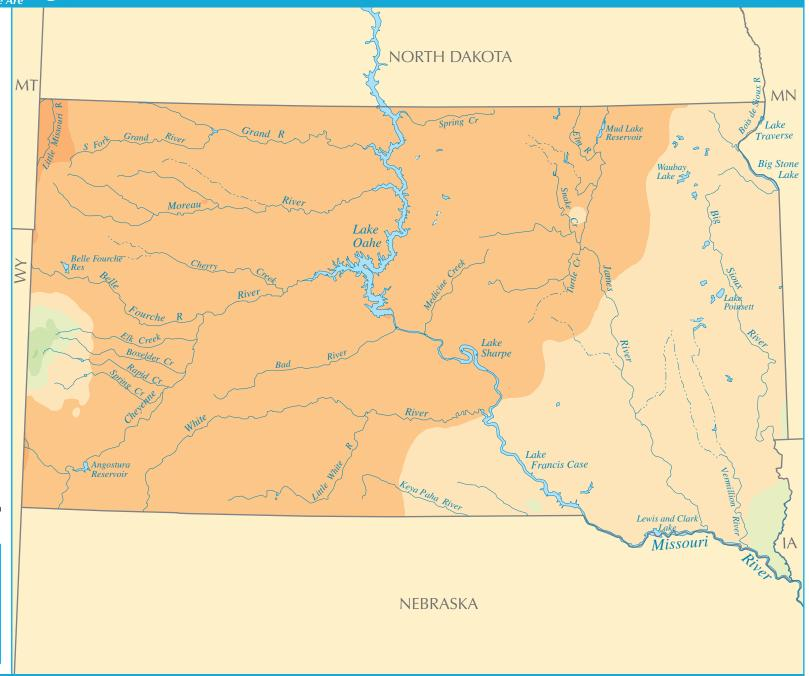
Average Annual Precipitation (in inches)







U.S. Department of the Interior U.S. Geological Survey



The National Atlas of the United States of America®