Pre-Release Media Webinar for the 2010 Census Demographic Profiles

Access the Audio:

Toll free number: 888-324-9312 Participant passcode: CENSUS

Webinar Presented on April 27, 2011



Speakers

Stacy Vidal, Public Information Office

 Louisa F. Miller, assistant division chief, Census Programs, Population Division

 Rob Chestnut, chief, Requirements and Stakeholder Relations Branch, Decennial Systems Contract Management Office



Topics

- New data in the 2010 Census Demographic Profile
- Geography
- Release dates for the Demographic Profile
- How to find the Demographic Profile on American FactFinder
- Release logistics



2010 Demographic Profile

- Brief summary of data
- Similar content as the Census 2000 Profile
- Expanded to show more data
- Comparable 2000 data in Demographic Profile or Summary File 1



Age and Sex



Total population

Under 5 years 5 to 9 years 10 to 14 years

. . .

75 to 79 years 80 to 84 years 85 years and over

Male

Under 5 years 5 to 9 years 10 to 14 years

. . .

75 to 79 years 80 to 84 years 85 years and over

Female

Under 5 years 5 to 9 years 10 to 14 years

. . .

75 to 79 years 80 to 84 years 85 years and over

POPULATION

16 YEARS AND OVER BY SEX 18 YEARS AND OVER BY SEX 21 YEARS AND OVER BY SEX 62 YEARS AND OVER BY SEX 65 YEARS AND OVER BY SEX

MEDIAN AGE BY SEX

Both sexes Male Female

2000 SF-1 tables: P12, PCT12



Race

Total population

One Race

White

Black or African American

American Indian and Alaska Native

Asian

Asian Indian

Chinese

Filipino

Japanese

Korean

Vietnamese

Other Asian

Native Hawaiian and Other Pacific Islander

Native Hawaiian

Guamanian or Chamorro

Samoan

Other Pacific Islander

Some Other Race

Two or More Races

White; American Indian and Alaska Native

White; Asian

White: Black or African American

White; Some Other Race

NEW!

Detailed Asian checkbox groups

Detailed Native Hawaiian and Other Pacific Islander checkbox groups

2000 SF-1 tables: P3, PCT5, PCT8



Hispanic or Latino Origin

NEW!

Total population

Hispanic or Latino (of any race)

Mexican

Puerto Rican

Cuban

Other Hispanic or Latino

Not Hispanic or Latino

Detailed Hispanic origin checkbox groups

2000 SF-1 table: PCT11

Questions on race and Hispanic origin?

"Webinar: Race and Hispanic Origin in the 2010 Census"

http://2010.census.gov/news/pdf/03-22-2011_webinar_slides.pdf



Relationship to Householder

Total population

In households

Householder

Spouse

Child

Own child under 18 years

Other relative

Under 18 years

65 years and over

Nonrelative

Under 18 years

65 years and over

Unmarried partner

In group quarters

Institutionalized population

Male

Female

Noninstitutionalized population

Male

Female

NEW!

2000 SF-1 tables: P27, P29, P30, P38, PCT15



Households by Type

Total households

Family households (families)

With own children under 18 years

Husband-wife family

With own children under 18 years

Male householder, no wife present

With own children under 18 years

Female householder, no husband present

With own children under 18 years

Nonfamily households

Householder living alone

Male

65 years and over

Female

65 years and over

Households with individuals under 18 years Households with individuals 65 years and over

NEW!

AVERAGE HOUSEHOLD SIZE

AVERAGE FAMILY SIZE

2000 SF-1 tables: P17, P19, P20, P23, P30, P33



Housing Occupancy and Vacancy Rates



Total housing units

Occupied housing units

Vacant housing units

For rent

Rented, not occupied

For sale only

Sold, not occupied

For seasonal, recreational, or occasional use

All other vacants

HOMEOWNER VACANCY RATE

RENTAL VACANCY RATE

2000 SF-1 tables: H4, H5



Housing Tenure NEW!

Owner-occupied housing units

Population in owner-occupied housing units
Average household size of owner-occupied units

Renter-occupied housing units

Population in renter-occupied housing units Average household size of renter-occupied units

2000 SF-1 tables: H4, H11, H12,



Geography

- United States
- Regions
- Divisions
- States
- Counties
- Functioning Minor Civil Divisions (20 States)
- Places (Incorporated and Census Designated Places)
- American Indian and Alaska Native Areas
- Hawaiian Home Lands
- Core Based Statistical Areas
- Congressional Districts
- State Legislative Districts



Release of the Demographic Profiles

- First 13 states (or state equivalents) to be released the first week of May:
 - District of Columbia
 - Florida
 - Kentucky
 - Maine

- Michigan
- Mississippi
- New Mexico
- North Dakota
- Massachusetts
 Rhode Island

- South Carolina
- Tennessee
- West Virginia

- National Data:
 - Released with the last 13 states during the last week of May



Demographic Profiles Availability

- Demographic Profiles:
 - Available in American FactFinder

- Demographic Profiles Summary File:
 - Available via FTP



Accessing Demographic Profiles using American FactFinder

http://factfinder2.census.gov/main.html



Step - 1: Make "Your Selections"



From the Main page:

- Select "Topics"
- The Search Results page displays



Step – 2: Select a Year & Dataset





Expand "Year":

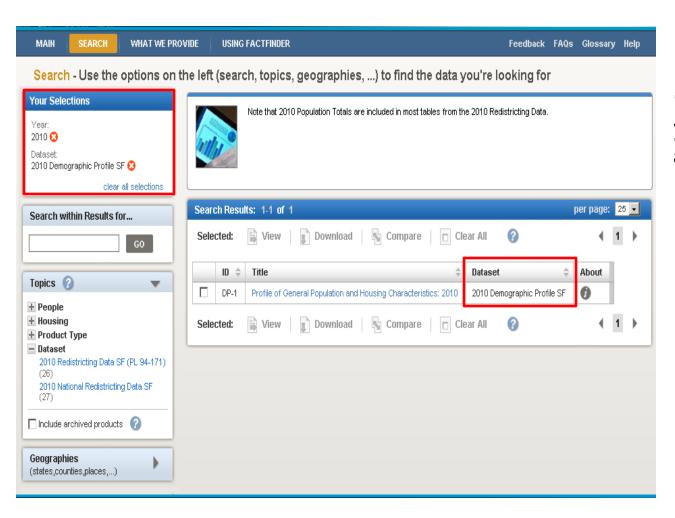
Select "2010"

Expand "Dataset":

 Select "2010 Demographic Profile SF"



Step – 2: Select a Year & Dataset



"Your Selections" and your "Search Results" are updated.

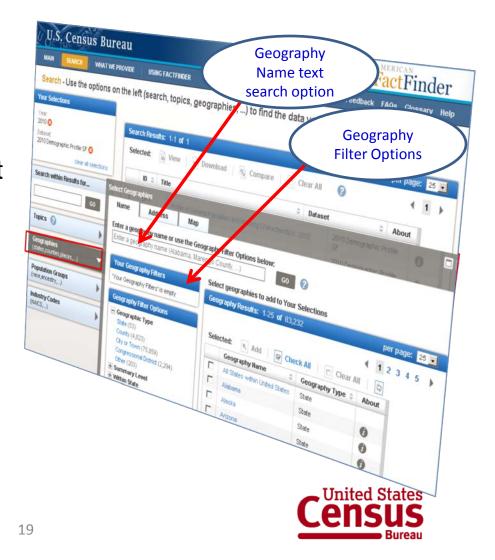
Only the 2010
 Demographic
 Profile Summary
 File tables display in the Search Results
 list



Step – 3: (Optional) Select Geographies

Select "Geographies":

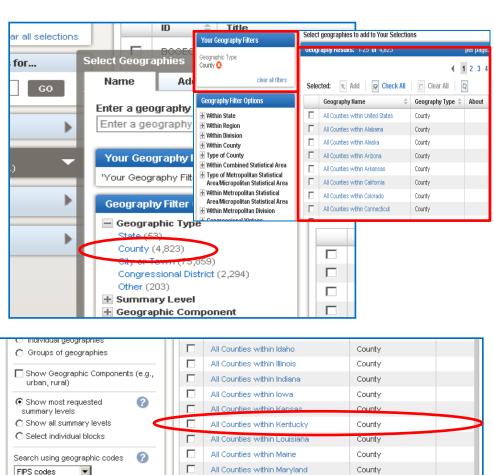
- The Geographies Search overlay window displays
- Your Search Results remain behind the overlay
- Use the Geography Name text search option or Geography Filter Options to select Geographies



Step – 3: (Optional) Select Geographies

EXAMPLE: Select "All Counties in Kentucky"

- Use the Geography Filter
 Options to select "Your
 Geography Filters"
 - Select the Geographic Type "County"
 - Your Geography
 Filters & Geography
 Results are updated
- Select "All Counties in Kentucky"
 - Close the Geographies
 Search overlay window
 - "Your Selections" & "Search Results" are updated



All Counties within Massachusetts

All Counties within Michigan

All Counties within Minnesota

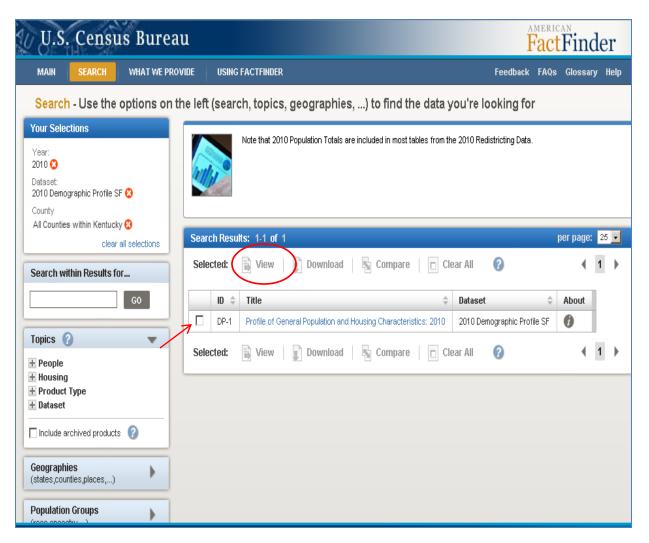


County

County

County

Step – 4: Select & View Products



Select the Demographic Profile Summary File table from the Search Results list:

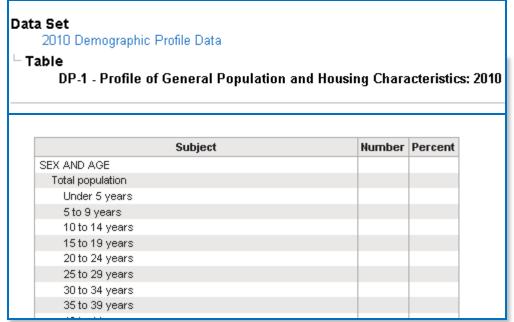
 Click on the hyperlinked table Title to view the table

OR

- Use the checkbox and the "View" button to view the table
- •Note: Use the Download option to download the table in a database compatible format from the Search Results page.

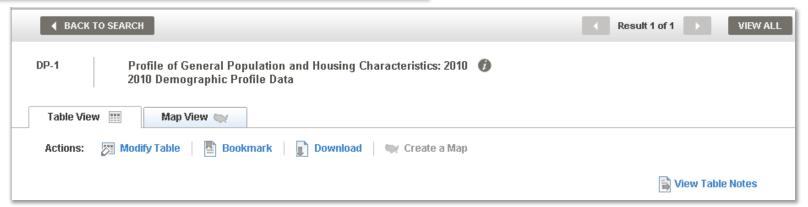


Step – 4: Select & View Products



The selected table is displayed;

- •Use the "Actions" menu options to:
 - Modify Table
 - Bookmark
 - Download
 - Create Map (only applies when you have 2 or more "like" geography types selected (i.e., 2 or more counties, 2 or more states, etc.)
 - -View Table Notes





Accessing the Census 2000 Demographic Profile for Comparison



Step - 1: Make "Your Selections"



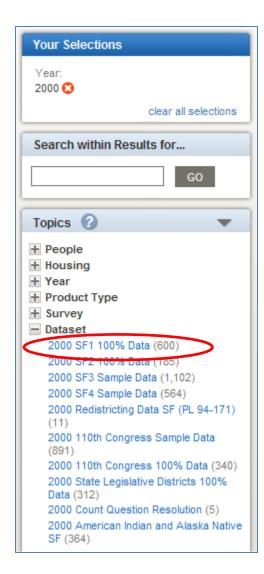
From the Main page:

- Select "Topics"
- The Search Results page displays



Step – 2: Select a Year & Dataset





Expand "Year":

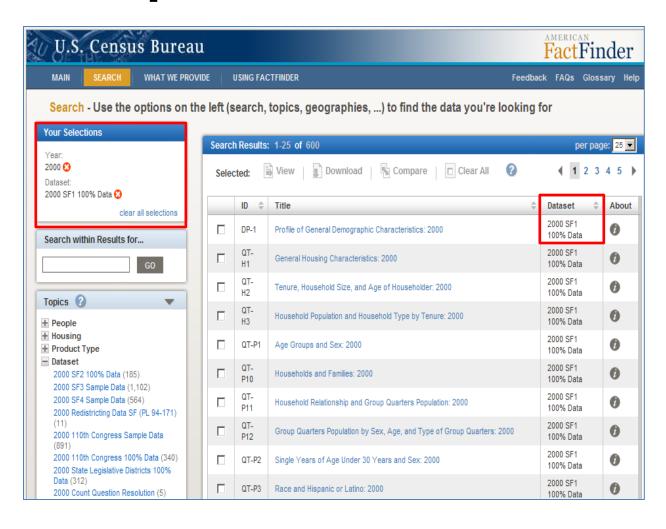
Select "2000"

Expand "Dataset":

 Select "2000 SF 1 100% Data"



Step – 2: Select a Year & Dataset



"Your Selections" and your "Search Results" are updated.

The 2000
 Demographic
 Profile displays at the top of your
 Search Results list



2010 Census Data Products: At a Glance

www.census.gov/population/www/cen2010/glance/index.html

Planned		Lowest Level
Release Date ¹	Data Products	Geography
States:	2010 Census Redistricting Data (P.L. 94-171) Summary File:	Blocks
Released	State population counts for race and Hispanic or Latino categories	
February 3, 2011— March 24, 2011	State housing unit counts by occupancy status (occupied units, vacant units) Media: Internet tables, DVD, download capability	
<u>National:</u> APR 14, 2011	National Summary File of Redistricting Data: • Population and housing unit counts for the United States, regions, divisions, and American Indian, Alaska Native, and Native Hawaiian Areas	American Indian, Alaska Native, and Native Hawaiian areas
	Media: Internet tables, download capability	
MAY 2011	Demographic Profile:	Places/Functioning
	Selected population and housing characteristics	Minor Civil Divisions ²
	Includes Congressional Districts of the 111 th Congress Media: Internet quick tables, download capability	
States:	Summary File 1 (SF 1):	
JUN 2011 - AUG 2011	Population counts for 63 race categories and Hispanic or Latino	Blocks
	Population counts for many detailed race and Hispanic or Latino categories, and American Indian and Alaska Native tribes. Selected population and housing characteristics.	Census Tracts Blocks/Census Tracts
National Update: NOV 2011	National Update: • Counts for the United States, regions, divisions, and geographic areas that cross state lines such as American Indian Areas and Core-Based Statistical Areas	American Indian Areas



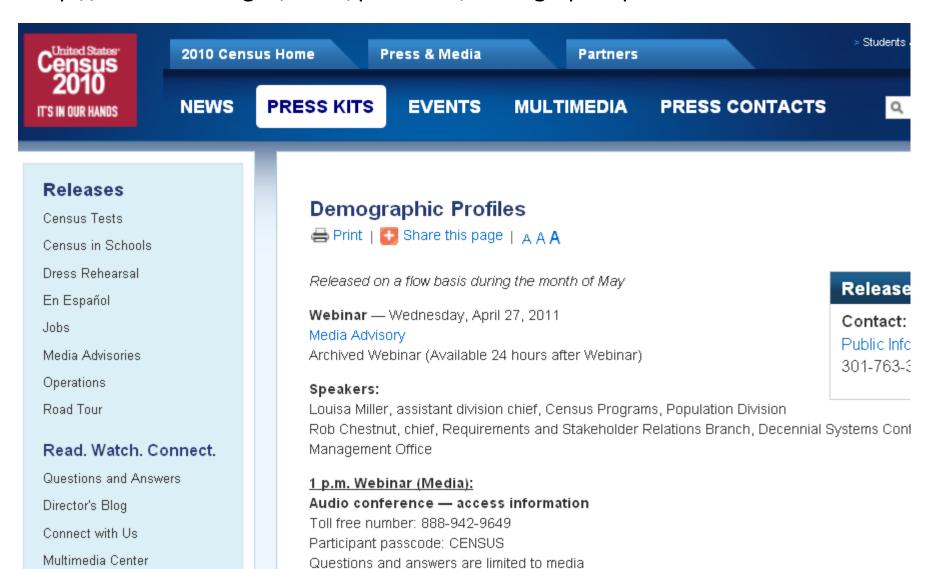
Data Release Process

- Thirteen states per week (Thursday mornings)
- Week-ahead announcement



Additional Resources: Online Press Kit

http://2010.census.gov/news/press-kits/demographic-profiles.html



Contact Us

Public Information Office (PIO)

301.763.3030

pio@census.gov

