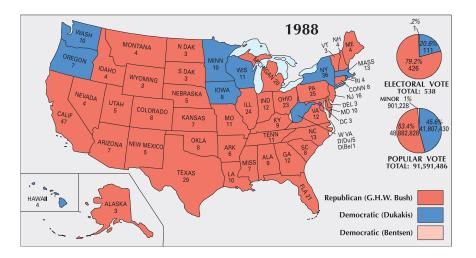
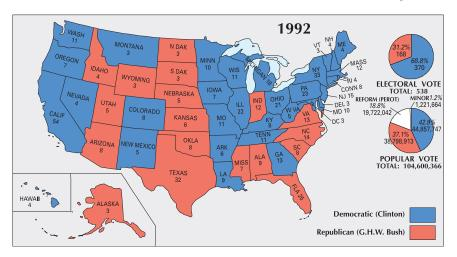
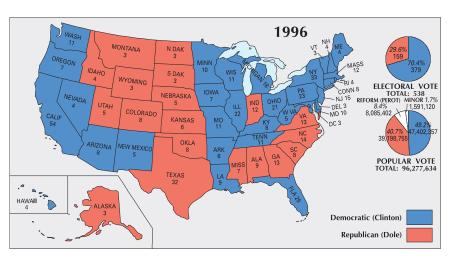
## PRESIDENTIAL ELECTIONS 1988-2000

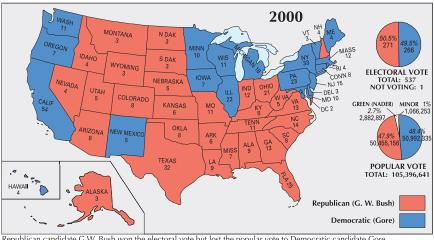
LECTORAL VOTES

Page 13 in a set of 15.

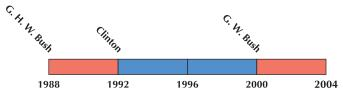








Republican candidate G.W. Bush won the electoral vote but lost the popular vote to Democratic candidate Gore. One elector from the District of Columbia abstained from voting.



"Presidential Elections 1789–2008", published 2009.
Please consult the nationalatlas gov™ Web site for ordering information.

Electoral vote maps reproduced from the National Atlas map

This map is available at: http://nationalatlas.gov/printable.html

Numbers within states reflect electoral vote by candidate. States are shown proportionately divided if electoral vote was split. 1988–2000 maps prepared from data compiled by Election Data Services, 1989–2000, and Federal Election commission, 2001.

U.S. Department of the Interior U.S. Geological Survey

The National Atlas of the United States of America®