

Burden: 1.5 hours

Monthly Gas Processing and Liquids Report Form EIA-915

PURPOSE

The U.S. Energy Information Administration's (EIA) Form EIA-915, *Monthly Gas Processing and Liquids Report*, collects inlet data of natural gas volumes, the final disposition of all plant products including fuel and nonhydrocarbons, and end-of-month plant liquid stocks from natural gas processing plants and fractionators. The data collected are used to estimate production of marketed natural gas, dry natural gas, and natural gas plant liquids. A summary of the data will appear in the following EIA publications: *Natural Gas Monthly*, *Natural Gas Annual*, *Petroleum Supply Monthly*, *Monthly Energy Review*, *Annual Energy Review*, the *Annual Energy Outlook*, and the EIA website.

REQUIRED RESPONDENTS

Form EIA-915 is **mandatory** pursuant to Section 13(b) of the Federal Energy Administration Act of 1974 (Public Law 93-275, codified at 15 U.S.C. 772[b]) and must be completed by the operators of **all plants** that extract liquid hydrocarbons from a natural gas stream (natural gas processing plants) and/or separate a liquid hydrocarbon stream into its component products (fractionators). In addition, gas sweetening plants (plants that extract CO2, H2S, sulfur, etc.) will be required to submit this form.

If your company operates more than one plant, a separate Form EIA-915 must be submitted for each plant. An EIA ID Number has been assigned to each plant and must be included when filing this form. If you do not have an EIA ID Number, contact the EIA at (202) 586-6284 and an EIA ID Number will be assigned to you.

DUE DATE

The monthly reporting period begins at 12:01 a.m. on the first day of the month and ends at midnight of the last day of the month. The data must be submitted on a monthly basis within 20 days after the reporting period. For example, data reported for January 2012 must be submitted no later than February 20, 2012. If the 20th day falls on a weekend or national holiday, the data must be submitted by the next business day.

RESUBMISSIONS

Submit a revised EIA-915 form in its entirety **if any** of the following conditions apply:

- If any data in Parts 2-4 have changed more than +/- 5,000 Mcf in the past 3 months, including the current reporting month.
- If any data in Part 5 has changed +/- 5% in the past 3 months, including the current reporting month.

Note that under extenuating circumstances, EIA reserves the right to request additional resubmissions.

HOW TO FILE A RESPONSE

The Form EIA-915 is collected using the **Secure File Transfer System**.

Instructions: Save this file to your desktop. Open the saved file in Excel and enter the data. Resave the Excel file to your desktop before you send it by Secure File Transfer. Submit the Excel file by going to the the Secure File Transfer System website:

https://signon/eia.doe.gov/upload/noticeoog.jsp

If you are unable to use Secure File Transfer, you may submit your form through conventional email or fax. Email your submission to: EIA-915@eia.gov or fax it to: (202) 586-1076, Attn: EIA-915. Note that commonly used facsimile and email transmissions travel over ordinary telephone lines are not considered secure electronic methods of transmitting survey data.

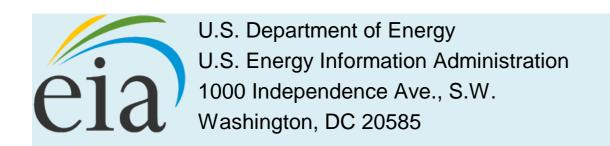
Please retain a copy of your submission for your files.

QUESTIONS

For questions or additional information regarding the Form EIA-915, contact the Survey Manager:

Name: Jeffrey Little

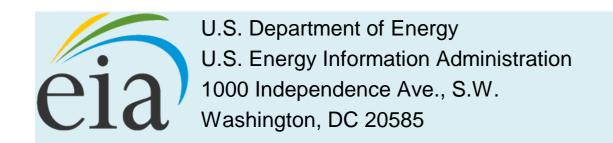
Telephone: (202) 586-6284 Email: EIA-915@eia.gov



Burden: 1.5 hours

PART 1: IDENTIFICATION INFORMATION

	e an EIA ID Number, and physical location for the perfect of the EIA at (202) 586-	-	_		
Plant Name:		EIA ID Number:			
Physical Address:		County:			
City:	State	e:	Zip Code:		
2. What is the name	of the company that owns this plant?				
Company Name:		Doing Business As:			
Mailing Address:					
City:	State	e:	Zip Code:		
3. What is your cont	act information?				
Contact Name:		Email Address:			
Phone Number:	(Ext:	Fax N	umber: ()		
Company Name:					
Mailing Address:					
City:	State:		Zip Code:		
4. What is the conta	ct information for an alternative contact that ca	n report for this plant?			
Contact Name:		Email Address:			
Phone Number:	(Ext:	Fax N	umber: ()		
 5. Is this a resubmission to previously submitted data? Submit a revised EIA-915 form in its entirety if any of the following conditions apply: If any data in Parts 2-4 have changed more than +/- 5,000 Mcf in the past 3 months, including the current reporting month. If any data in Part 5 has changed +/- 5% in the past 3 months, including the current reporting month. Yes — If yes, which Part(s) have changed? Part 1 Part 2 Part 3 Part 4 Part 5 No 					
·	ting period for this submission or resubmission or the first day o		idnight of the last day of the month.		
Month:	Year:				



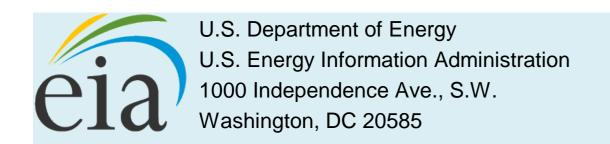
Burden: 1.5 hours

PART 2: INLET VOLUME OF NATURAL GAS PROCESSED

Report:

- Measureable volumes whenever possible.
- Natural gas values at a pressure of 14.73 psia and 60 degrees Fahrenheit.
- Natural gas values in thousands of cubic feet (Mcf) rounded to the nearest Mcf.

	State or Federal Offshore Area or Country	Plant Name	Plant ID	Volume
1. What is the total inlet volume of natural gas processed at this plant?				Mcf
1a. What is the volume of natural gas received from operators, natural gas gatherers, and pipelines that is produced within the same state as your plant?				Mcf
1b. What is the volume of natural gas received from operators, natural gas gatherers, and pipelines that is produced in another state or country ? Use the drop-down box to the right to select the appropriate state or country.				Mcf
				Mcf Mcf Mcf
1c. What is the volume of natural gas received from operators, natural gas gatherers, and pipelines that is produced in a federal offshore area? Use the drop-down box to the right to select the appropriate federal offshore area.				Mcf
1d. What is the volume of natural gas received from other processing plants? Use the excel worksheet titled 'Plant Names and Plant IDs'				Mcf
to select the appropriate State, Plant Name and Plant ID.				Mcf
1e. What is the volume of natural gas received from unknown origins ?				Mcf
2. Total inlet volume of natural gas processed at this plant. Total for Part 2, Items 1a-1e should equal Part 2, Item 1. If it does not, explain in the comment box below.				0 Mcf
3. Do you have any comments for Part 2?				



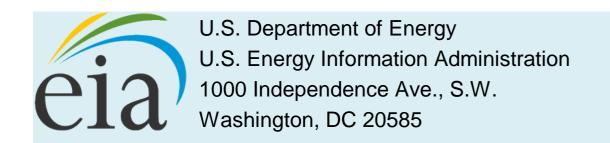
Burden: 1.5 hours

PART 3: DISPOSITION OF NATURAL GAS PROCESSING

Report:

- Measureable volumes whenever possible.
- Natural gas values at a pressure of 14.73 psia and 60 degrees Fahrenheit.
- Natural gas values in thousands of cubic feet (Mcf) rounded to the nearest Mcf.

rtatarar gas varass in this	outland of cable foot (Mor) fourland to the floor	
		Volume
1. What is the volume of na processing (plant outlet, ta	ntural gas that exits the plant after ill gas)?	Mcf
In order to calculate the equiliple liquids components, multiply	atural gas volume of the extracted liquids? ivalent natural gas volume for the natural gas the specific liquid product by the appropriate e table, below, and sum the values.	Mcf
Component or Product	Conversion Factor (Mcf/Bbl or MMcf/MBbls)	
Ethane		
Propane	1.499	
Isobutane	1.245	
Normal Butane	1.288	
Isopentane	1.095	
Natural Gasoline	0.940	
Plant Condensate	0.940	
Other Products	0.940	
volume: 50,000 barrels m	arrels of propane to equivalent natural gas nultiplied by 1.499 = 74,905 Mcf onhydrocarbons gases removed? Include	
	hydrogen sulfide, nitrogen, and helium.	Mcf
4. What is the volume of hy processing?	drocarbon gases used as fuel for gas	Mcf
5. What is the volume of hy or flaring?	drocarbon gases disposed of by venting	Mcf
6. What is the remaining volume in the o	_	Mcf
7. Total inlet volume of nat Total for Part 3, Items 1-6 sh	ural gas processed. ould equal Total for Part 2, Item 2.	0 Mcf
	Part 2, Item 2. Explain the difference in the otal is different than the total reported above	0 Mcf
8. Do you have any comme	ents for Part 3?	



Burden: 1.5 hours

PART 4: DISPOSITION OF THE PLANT OUTLET NATURAL GAS

Report:

- Measureable volumes whenever possible.
- Natural gas values at a pressure of 14.73 psia and 60 degrees Fahrenheit.
- Natural gas values in thousands of cubic feet (Mcf) rounded to the nearest Mcf.

	State	Plant Name	Plant ID	Volume
1. What is the volume of natural gas injected into oil and gas formations (return to the field) in order to effect greater ultimate recovery of liquids?				Mcf
2. What is the volume of natural gas returned for fuel use in oil and gas field production operations? For example, gas used in production operations, heaters, dehydration, field compressors, and pumps.				Mcf
3. What is the volume of natural gas sent to fractionators for fuel use?				Mcf
4. What is the volume of natural gas delivered to other processing plants? Use the excel worksheet titled 'Plant Names and Plant IDs' to select the appropriate State, Plant Name and Plant ID.				Mcf Mcf Mcf
5. What is the volume of natural gas sent to transmission lines (pipelines)? Exclude volumes reported in Part 4, Items 1-4.				Mcf
6. What is the remaining volume of natural gases? Describe that volume in the comment box below.				Mcf
7. Total volume of natural gas that exit the plant after processing. Total for Part 4, Items 1-6 should equal Total for Part 3, Item 1.				0 Mcf
This is the reported total for Part 3, Item 1. Explain the difference in the comment box, below, if this total is different than the total reported above in Part 4, Item 7.				Mcf
8. Do you have any comments for Part 4?				

Burden: 1.5 hours

PART 5: NATURAL GAS LIQUIDS ACTIVITY

Report:

- Stock quantities from actual measured inventories
- Measurements using Barrel (Bbl)
- A value of zero (0) if there are no natural gas liquids volume activity
- Not applicable (N/A) if the natural gas liquids volume activity does not apply to your plant

1. What is the natural gas liquids activity at this plant?

Stocks Beginning of Month and Stocks End of Month

Report:

- All stocks in the custody of the plant regardless of ownership.
- All stocks as of midnight on the last day of the month:
 - Beginning stocks are from the previous month.
 - End stocks are from the current month.
- All stocks corrected to 60°F less basic sediment and water (BS&W).
- All domestic and foreign stocks held at plants and in transit, **EXCEPT** those in transit by pipeline. Petroleum products in transit by pipeline are reported on Form EIA-812. **Include** foreign stocks only after entry through Customs.

For purposes of this report, "after entry through Customs" is said to occur on:

- The "entry date" specified in block 7 of the U.S. Customs and Border Protection CBP Form 7501, "Entry Summary;" (The entry date for a warehouse withdrawal is the date of withdrawal) or
- The "import date" specified in block 5 of the U.S. Customs and Border Protection CBP Form 214A (Statistical Copy), "Application for Foreign Trade Zone Administration and/or Status Designation;" or
- The "export date" specified in block 4 of the U.S. Department of Commerce Form 7525-V, "Shipper's Export Declaration," for shipments from Puerto Rico to the 50 States and the District of Columbia.

Exclude stocks of foreign origin held in bond.

Receipts During Month

Report:

• All receipts at the plant and in transit, **EXCEPT** pipelines, using the same criteria as those used to report **Stocks Beginning of Month** and **Stocks End of Month**. **Include** intra-company transactions.

Inputs During Month

Report:

• Only inputs of normal butane being converted by an isomerization process into isobutane.

Page 6

Production During Month

Report:

- Production during the month by individual components as determined by chemical analysis (i.e., ethane, propane, normal butane, isobutane, and pentanes plus).
- As production during the month the quantity of product converted through isomerization into a different product.

Shipments During Month

Report:

• All shipments, including intracompany shipments to other plants, storage plants, refineries, chemical plants or fractionating plants.

Plant Fuel Use & Losses During Month

Report:

- All products consumed at this plant for all purposes during the month.
- All nonprocessing losses during the month by product, for example spills, fire losses, and contamination.

Special Instructions for Plants that are only Fractionators

Report:

- Only Stocks End of Month for each of the products identified in Part 5.
- All mixes of natural gas plant liquids (including unfractionated streams) by the individual components as determined by chemical analysis (i.e., ethane, propane, normal butane, isobutane, and pentanes plus).

Note:

• If the fractionation facility also has isomerization units, report inputs and production of the products being converted.

Explain any unusual reporting activity in the comment box below.

NATURAL GAS LIQUIDS ACTIVITY AT THIS PLANT

2. Do you have any comments for Part 5?

Item Description	Product Code	Stocks Beginning of Month	Receipts During Month	Inputs During Month		Production During Month		Shipments During Month			ant Fuel Use osses During Month			Stocks End of Month	
Ethane	243	Bb	۱ +	Bbl	_ +		Bbl -		Bbl	- [Bbl	= [Bbl
Propane	248	Bb	+	Bbl	_ +		Bbl -		Bbl	-		Bbl	=		Bbl
Normal Butane	249	Bb	+	Bbl -	Bbl +		Bbl -		Bbl	-		Bbl	=		Bbl
Isobutane	247	Bb	l +	Bbl	+		Bbl -		Bbl	-		Bbl	=	L	Bbl
Pentanes Plus / Plant Condensate	220	Bb	l +	Bbl	+]Bbl -		Вы	- [Bbl	= [Вы

Burden: 1.5 hours

DEFINITIONS

Extraction Loss: The reduction in volume of natural gas due to the removal of natural gas liquids constituents such as ethane, propane, and butane at natural gas processing plants.

Flared Hydrocarbon Gas: Gas disposed of by burning in flares usually at the processing sites or at gas processing plants.

Lease Fuel: Natural gas used in well, field, and lease operations, such as gas used in production operations, heaters, dehydrators, and field compressors.

Natural Gas Transmission Line (Pipeline): Natural gas that is sent through pipelines for consumption.

Nonhydrocarbons Gases: Typical nonhydrocarbons gases that may be present in reservoir natural gas, such as carbon dioxide, helium, hydrogen sulfide, and nitrogen.

Plant Fuel: Natural gas used as fuel in natural gas processing plants.

Plant Inlet: The volume of gas that enters the gas processing plant at the inlet meter(s).

Plant Outlet: The volume of gas that exits the gas processing plant at the outlet meter(s).

Repressuring: The injection of gas into oil or gas formations to effect greater ultimate recovery.

Vented Hydrocarbon Gas: Gas released into the air on the processing site or at processing plants.

SANCTIONS

The timely submission of Form EIA-915 by those required to report is mandatory under Section 13(b) of the Federal Energy Administration Act of 1974 (Public Law 93-275), as amended. Failure to respond may result in a civil penalty of not more than \$2,750 each day for each violation, or a fine of not more than \$5,000 for each willful violation.

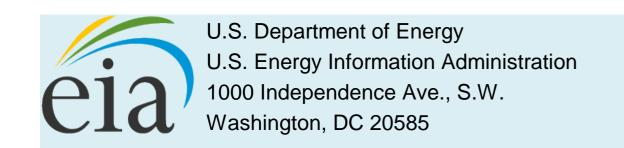
The government may bring a civil action to prohibit reporting violations which may result in a temporary restraining order or a preliminary or permanent injunction without bond. In such civil action, the court may also issue mandatory injunctions commanding any person to comply with these reporting requirements.

REPORTING BURDEN

Respondents are not required to file or reply to any Federal collection of information unless it has a valid OMB control number. Public reporting burden for this collection of information is estimated to average 1 hour and 35 minutes per response. This includes the time for reviewing instructions, searching existing data sources, gathering and maintaining the data needed, and completing and reviewing the collection of information. Send comments regarding this burden estimate or any other aspect of this collection of information including suggestions for reducing this burden to: Energy Information Administration, Survey Development and Statistical Integration, EI-21, 1000 Independence Avenue, S.W., Washington, D.C. 20585; and to the Office of Information and Regulatory Affairs, Office of Management and Budget, Washington, D.C. 20503.

DISCLOSURE OF INFORMATION

Contact information and address information for the plant facility reported in Part 1 of Form EIA-915 will be protected and not disclosed to the public to the extent that it satisfies the criteria for exemption under the Freedom of Information Act (FOIA), 5 U.S.C. §552, the DOE regulations, 10 C.F.R. §1004.11, implementing the FOIA, and the Trade Secrets Act, 18 U.S.C. §1905. All other information reported on Form EIA-915 is considered public information and may be publicly released in company or individually identifiable form.



Burden: 1.5 hours

Plant Names and Plant IDs

Use the filtering functionality in the drop-down arrows in the State, County, Plant Name and Plant ID columns below to find the appropriate State, Plant Name and Plant ID to report in **Part 2**, **Item 1d** and **Part 4**, **Item 4**.

Type the key 'F1' if you need assistance in using the filtering functionality in Excel.

State	County	Plant Name	Plant ID
AK	ANCHORAGE	ENDICOTT	0625956001
AK	FAIRBANKS NORTH STAR	PBU CENTRAL	0625956004
AK	FAIRBANKS NORTH STAR	LISBURNE PRODUCTION CENTER	0625956005
AL	MOBILE	HATTERS POND	004900A045
AL	MOBILE	CHUNCHULA	004900M001
AL	MONROE	WILDFORK	0163721003
AL	MOBILE	MOBILE BAY PROCESSING PLANT	1320320082
AL	ESCAMBIA	BIG ESCAMBIA CREEK	1519775001
AL	CONECUH	CASTLEBERRY	1975690001
AL	MONROE	NORTH FRISCO CITY	2372741007
AL	MONROE	MONROEVILLE	3806970003
AL	CONECUH	NORTH BEACH GAS FACILITY	400136A004
AL	CHOCTAW	WOMACK HILL GAS PLANT	4082550002
AL	WASHINGTON	CHATOM PLANT	4108720002
AL	PICKENS	GORDO	4424980002
	MOBILE	MOBILE BAY	5471317001
AL AD		MCKAMIE	
AR	LAFAYETTE		0590931001
AR	COLUMBIA	DORCHEAT MACEDONIA	0590931002
AR	WHITE	SEARCY DEW POINT	2839059002
AR	COLUMBIA	GRAYSON	3927050002
CA	LOS ANGELES	HARBOR CITY	0032000004
CA	KERN	MCKITTRICK	004900A004
CA	KERN	BELRIDGE	0222001003
CA	VENTURA	SANTA CLARA VALLEY	0231704008
CA	KERN	35R	0231707001
CA	KERN	TAFT 1C	0231707002
CA	KERN	SOUTH COLES LEVEE	0916730001
CA	KERN	GREELEY	1201270001
CA	FRESNO	RIVERDALE	1201270003
CA	SANTA BARBARA	LAS FLORES CANYON	1667020003
CA	SANTA BARBARA	LAS FLORES CANYON	1667020040
CA	KERN	NORTH COLES LEVEE	2543593002
CA	ORANGE	STEARNS	3053801001
CA	LOS ANGELES	INGLEWOOD 3	4002100001
CA	SANTA BARBARA	HS & P GAS PLANT	4002100002
CA	VENTURA	VENTURA	4356515003
CA	KERN	KERNRIDGE	4356515006
CA	LOS ANGELES	LOMITA	4588770001
CA	SANTA BARBARA	CARPINTERIA	5239920001
CA	SANTA BARBARA	SOUTH ELWOOD	5239920002
CO	RIO BLANCO	RANGELY	0049001027
CO	RIO BLANCO	WILSON CREEK	0049007010
CO	WELD	FORT LUPTON	0179557001
CO	WELD	PLATTE VALLEY	0179557001
	VVELD	FLATIE VALLET	0179007002

СО	WELD	TERRACE FIELD	0204660001
CO	ADAMS	WATTENBERG	062595C051
CO	ARAPAHOE	MOUNT PEARL	0992650016
CO	MOFFAT	BUCK PEAK	1238350002
CO	WELD	ROGGEN	1320320001
СО	WELD	EATON	1320320002
СО	WELD	MEWBOURNE	1320320003
СО	WELD	GREELEY	1320320004
СО	WELD	LUCERNE	1320320005
СО	WELD	SPINDLE	1320320010
СО	CHEYENNE	LADDER CREEK	1320320031
СО	WELD	PLATTEVILLE	1320320069
СО	MESA	PLATEAU CREEK PLANT	1609562009
СО	RIO BLANCO	DRAGON TRAIL	1609562023
СО	RIO BLANCO	NORTH DOUGLAS CREEK	1616074001
СО	RIO BLANCO	FOUNDATION CREEK	1616074002
СО	MESA	DEBEQUE	1616074004
СО	RIO BLANCO	MEEKER	1622244018
СО	RIO BLANCO	PICEANCE CREEK	2601105001
CO	HUERFANO	LA VETA GAS PLANT	3205150001
CO	LOGAN	YENTER	3208201004
CO	ROUTT	BEAR RIVER	3466450002
СО	CHEYENNE	MULL UNIT	3541050001
CO	WELD	LILLI D SAND UNIT	3642830002
СО	SAN MIGUEL	ANDYS MESA	3996610001
CO	PROWERS	CLYDE GASOLINE	4082110001
CO	MOFFAT	SKULL CREEK DEW POINT	4111821002
CO	MONTEZUMA	CUTTHROAT B	4111822003
CO	RIO BLANCO	PICEANCE CREEK	4675111001
CO	WELD	GILCREST	4684281002
CO	MORGAN	WIGGINS	5410950001
CO	GARFIELD	PARACHUTE CREEK GAS PLANT	5471311001
CO	LA PLATA	IGNACIO	5471316003
co	RIO BLANCO	WILLOW CREEK	5471316006
co	GARFIELD	GRAND VALLEY GAS PLANT	5471600002
co	RIO BLANCO	SAGEBRUSH	5471600008
CO	GARFIELD	RIFLE CREEK	5560970002
CO	GARFIELD	BAXTER PASS	5560970003
KS	GRANT	HUGOTON JAYHAWK	062595C067
KS	SEWARD	NATIONAL HELIUM	1320320025
KS	KINGMAN	MATLI	2372550006
KS	SCOTT	SCOTT CITY GASOLINE HELIUM	3749672008
KS	SEDGWICK	CHENEY	3749673001
KS	HARPER	SPIVEY	3987370001
KS	GRANT	SATANTA	3987880001
KS	KINGMAN	KINGMAN	4684282002
KY	PIKE	BOLDMAN	3226770007
KY	FLOYD		
KY	CLAY	MAYTOWN FALL ROCK	3226774001 5260760001
LA	VERMILION	SEA ROBIN	0008000005
LA	DE SOTO	DESOTO	0488150004
LA	SAINT JAMES	COLLEGE POINT GAS PLANT	
LA	SAINT JAINES SAINT HELENA	CHIPOLA	0488150007 0655351001
LA	TERREBONNE	CRESCENT FARMS	0703260001
LA LA	CADDO	VIVIAN	0879850001
LA	BOSSIER	SLIGO	0903751001

LA	BOSSIER	ELM GROVE PLANT	0903751007
LA	WEBSTER	COTTON VALLEY	1209250009
LA	TERREBONNE	GIBSON	1210873001
LA	LAFAYETTE	PLAQUEMINE	1210873005
LA	SAINT LANDRY	EUNICE	1210874016
LA	ACADIA	BLUEWATER	1210874019
LA	CAMERON	SABINE PASS	1210875018
LA	SAINT MARY	PELICAN	1210876009
LA	WEBSTER	MINDEN BEACON	1320320006
LA	BOSSIER	ROCKY MOUNT	1379053002
LA	SAINT MARTIN	LAKE LA ROSE	1616075001
LA	SAINT MARY	CALUMET	1622244012
LA	SAINT MARY	NEPTUNE GAS PLANT	1622244014
LA	TERREBONNE	NORTH TERREBONNE	1622244015
LA	SAINT BERNARD	TOCA	1622244016
LA	SAINT MARY	BURNS POINT	1622244020
LA	DE SOTO	STATE LINE PLANT	1622244027
LA	WEST BATON ROUGE	BATON ROUGE	1667020037
LA	SAINT LANDRY	ELBA GAS	2605300001
LA	SAINT LANDRY	KROTZ SPRINGS	2605300003
LA	ALLEN	INDIAN VILLAGE	2605300005
LA	BOSSIER	PLAIN DEALING	3927050003
LA	SAINT LANDRY	BASILE GAS PLANT	400136A001
LA	SAINT MARY	PATTERSON II	400136A002
LA	CAMERON	GRAND CHENIER PLANT	400136A003
LA	VERMILION	PSI KAPLAN	4084090001
LA	CAMERON	CAMERON MEADOWS	4084090002
LA	LINCOLN	DUBACH	4209061002
LA	BOSSIER	ELM GROVE DEW PT	4209061005
LA	WEBSTER	DUBBERLY PLANT	4209061006
LA	BOSSIER	BENTON FIELD PLANT	4424981001
LA	BOSSIER	ROCKY MOUNT	4424981002
LA	JACKSON	TOWNSEND	4424981003
LA	CAMERON	STINGRAY	4916171004
LA	CAMERON	BARRACUDA	4916171005
LA	PLAQUEMINES	VENICE	4916171007
LA	SAINT BERNARD	YSCLOSKEY	4916171008
LA	ACADIA	ACADIA	4916171009
LA	JEFFERSON DAVIS	LOWRY	4916171010
LA	CALCASIEU	GILLIS 29	4916171011
LA	DE SOTO	KINGSTON HWY 5 PRCS FAC	5151950003
LA	DE SOTO	CASPIANA GRAVEL POINT PLANT	5151950004
LA	ALLEN	CASTOR CREEK	5171952001
LA	LAFOURCHE	LAROSE	5471314001
MI	OGEMAW	WEST BRANCH	0125431002
MI	IOSCO	RENO	0125431004
MI	ISABELLA	ROSEBUSH	0289551001
MI MI	CRAWFORD BAY	BEAVER CREEK FRASER 8	0645752001
			0645752002
MI	BAY OSCEOLA	MONITOR 11	0645752004
MI	OSCEOLA	SHERMAN 35	0645752005
MI	OSCEOLA	MARION	1292301001
MI	OSCEOLA	GOOSE LAKE	1292301002
MI	MANISTEE	MANISTEE	2664750001 3356430001
MI	IOSCO	MENTOR	3356430001 3356430008
MI	KALKASKA	KALKASKA	3356430008

MI	OAKLAND	HARTLAND 36 PROCESSING PLANT	3356430010
MI	MACOMB	LENNOX 36	3356430011
MS	WAYNE	BAZOR RIDGE	0163721001
MS	JACKSON	PASCAGOULA	062595C012
MS	MONROE	CORRINE	4424980003
MT	RICHLAND	BAKKEN PROCESSING PLANT	2372550003
MT	TOOLE	ALOE VENTURES	2946750001
MT	GLACIER	CUT BANK	3747941001
MT	FALLON	BAKER	3749679003
MT	CARBON	DRY CREEK	4410550001
ND	WILLIAMS	TIOGA	0008000003
ND	MOUNTRAIL	ROBINSON LAKE	0125432003
ND	BURLEIGH	RED WING CREEK	0339000003
ND	WILLIAMS	NESSON	1209250040
ND	BOWMAN	BADLANDS	2372550004
ND	DIVIDE	NORSE GAS PLANT	2372550007
ND	DIVIDE	AMBROSE	3208201005
ND	BURLEIGH	MCKENZIE	3749679001
ND	SLOPE	MARMARTH	3749679002
ND	BURKE	LIGNITE	3749679004
ND	DUNN	LITTLEKNIFE	3929320001
NM	EDDY	INDIAN BASIN	023170C001
NM	SAN JUAN	SAN JUAN RIVER	0365000042
NM	LEA	EAST VACUUM LIQ	1115470076
NM	SAN JUAN	SAN JUAN BASIN	1115470085
NM	LEA	LINAM RANCH	1320320009
NM	EDDY	PECOS DIAMOND	1320320015
NM	EDDY	ARTESIA	1320320038
NM	EDDY	CARLSBAD	1320320045
NM	LEA	EUNICE	1320320049
NM	LEA	ANTELOPE RIDGE	1320320078
NM	LEA	HOBBS CRYOGENIC	1320320079
NM	SAN JUAN	NEW CHACO	1622244021
NM	EDDY	SOUTH CARLSBAD DEW POINT PLANT	1622244022
NM	EDDY	CARLSBAD CHAPARRAL	1622244023
NM	LEA	DENTON	2601105014
NM	LEA	MALJAMAR	4684283001
NM	LEA	EMPIRE ABO	4684283002
NM	LEA	JAL 3	4702161003
NM	LEA	SAUNDERS 146	4916171013
NM	LEA	EUNICE	4916173002
NM	LEA	MONUMENT	4916173003
NM	SANDOVAL	LYBROOK	5471316002
NM	SAN JUAN	KUTZ CANYON 1 & 2	5471316004
OK	TEXAS	DRY TRAIL	0125432001
OK	STEPHENS	VELMA	0285951001
OK	MAJOR	CHANEY DELL	0285951029
OK	MARSHALL	MADILL	0869570001
OK	BEAVER	CAMERICK	0869570002
OK	OSAGE	OSAGE HILLS GAS PLANT	0869571001
OK	COAL	COALGATE PLANT	0903751011
OK	DEWEY	LEEDY	0903751011
OK	LINCOLN	MILFAY	1153402001
OK	OKMULGEE	GLENPOLE	1153402002
OK OK	OKLAHOMA	PADEN SOUTHERN DOME	1153402003
OK	OKLAHOMA	SOUTHERN DOME	1153402004

OK	TEXAS	TYRONE	1209250001
OK	GRADY	CHITWOOD	1320320019
OK	STEPHENS	SHOLEM ALECHEM	1320320020
OK	KAY	MUSTANG	1320320053
OK	DEWEY	CIMARRON	1320320055
OK	KINGFISHER	OKARCHE	1320320056
OK	KINGFISHER	KINGFISHER	1320320057
OK	WOODWARD	MOORELAND	1320320065
OK	CADDO	CYRIL	1320320081
OK	HUGHES	NORTHRIDGE GAS PLANT	1379050009
OK	CANADIAN	CANA PLANT	1379050010
OK	BECKHAM	ELK CITY	1609459001
OK	KAY	TECUMSEH	1611071005
OK	ALFALFA	EAGLE CHIEF	2372550005
OK	GARFIELD	WATFORD CITY	2372550008
OK	GARVIN	ANTIOCH	3073740001
OK	GARVIN	ELMORE CITY	3179632001
OK	CUSTER	ARAPAHO PROCESSING PLANT	3226771001
OK	GARFIELD	RODMAN	3556051004
OK	CADDO	BINGER	3556051005
OK	MAJOR	RINGWOOD	3556051006
OK	KINGFISHER	DOVER HENNESSEY	3556051007
OK	CADDO	BINGER	3637951001
OK	ATOKA	ATOKA	3734772001
OK	CANADIAN	CALUMET	3734772002
OK	CUSTER	WETUMKA	3734772003
OK	CANADIAN	SOUTH CANADIAN	3734772004
OK	GRADY	COX CITY	3734772011
OK	WASHITA	CANUTE	3734772012
OK	CUSTER	THOMAS STRADDLE	3734772014
OK	CUSTER	CLINTON	3734772015
OK	WOODWARD	WOODWARD	3749672001
OK	CUSTER	CUSTER	3749672002
OK	ROGER MILLS	ANTELOPE HILLS	3749672005
OK	STEPHENS	STEPHENS	3749672006
OK	CUSTER	PANTHER CREEK	3749672007
OK	DEWEY	LEEDEY	3749672020
OK	GARVIN	MAYSVILLE	3749672023
OK	BEAVER	BEAVER	3887771002
OK	LOGAN	CRESCENT	3887771004
OK	BEAVER	MOCANE	4209061004
OK	OKLAHOMA	HARRAH	4487311003
OK	GRANT	NASH	4517026002
OK	WOODS	HOPETON	4517026003
OK	GRADY	AMBER PLANT	4684282001
OK	OSAGE	GREY HORSE GAS PLANT	4684282003
OK	PAYNE	MEHAN	4909850002
OK	KINGFISHER	CASHION	5171953001
OK	GRADY	MINCO	5171953005
OK	LINCOLN	PERKINS	5171953006
PA	MCKEAN	KANE	1579781001
PA	WARREN	KEYSTONE	1579781002
PA DA	WARREN	ROYSTONE	1579781003
PA	MCKEAN	LEWIS RUN	1579781004
PA DA	MCKEEN	WHITETAIL PLANT	1579782001
PA	WARREN	GRUNDER RUN PLANT	2781270001

PA WASHINGTON HOUSTON PLANT 2026773002 PA MOKEAN LARAYETTE 3554710001 PA WASHINGTON STEWART 423822002 PA WASHINGTON MOGENERYLE CHYD PLANT 423822003 TX MARKINS SSAU CO2 000000000 TX GAINES SSAU CO2 000000000 TX GAINES SSAU CO2 000000000 TX CROCKETT CO20NA U04000002 TX CROCKETT CO20NA U04000002 TX CARA ZANDT VAN AUGENOUGE TX CARA ZANDT VAN AUGENOUGE TX CARADE DULATHIBLE 004000000 TX TARAGE CRANE U02820003 TX TARAGE				
PA WASHINGTON STEWART 4200822002 PA WASHINGTON ROBERSULE GRYD PLANT 450131001 TN HAWKINS SAN LOG2 0008000002 TX GAINES SSAU CO2 0008000002 TX MIDLAND BRADPORD RANCH 004000A013 TX CROCKETT CZONA 004000A012 TX ECTOR HEALEE DEVONAN 004000M002 TX ANDREWS DOLLARHIDE 004000M002 TX ANDREWS DOLLARHIDE 004000M002 TX YORDEN HANDVER RENECRE 004900M002 TX YORDEN HANDVER RENECRE 004900M002 TX YORDEN MALLET CO2 0237704001 TX TERRY MALLET CO2 0237704003 TX TERRY SLAUGHTER 0237704003 TX TERRY SLAUGHTER 0237704003 TX TERRY SLAUGHTER 0237704007 TX GANES WPHT NSL, GAS CAP PLANT 0237704000 <td>PA</td> <td>WASHINGTON</td> <td>HOUSTON PLANT</td> <td>3226773002</td>	PA	WASHINGTON	HOUSTON PLANT	3226773002
PA	PA	MCKEAN	LAFAYETTE	3534710001
TN	PA	WASHINGTON	STEWART	4230823002
TX GAINES SSAU CO2 0000000002 TX MIDLAND BRADFORD RANCH 001900A003 TX CROCKETT OZDNA 001900B0A028 TX ECTOR HEADLEE DEVONIAN 001900A028 TX ANDREWS DOLLARHIDE 0049000001 TX ANDREWS DOLLARHIDE 0049000001 TX SORDEN HANOVER REINECKE 0040000002 TX YOUNG INDIAN MOUND 0072727001 TX CRANE CRANE 028370003 TX YOAKUM WASSON 0231774002 TX YOAKUM WASSON 0231774002 TX YOAKUM DENVER COZ 0231774002 TX TERRY WILLARD 023174006 TX TERRY WILLARD 0231740007 TX TERRY WILLARD 0231740007 TX GAANE BUFFIN MINISTRANCH 0231740007 TX GAANE BUFFIN MINISTRANCH 0231700007 <t< td=""><td>PA</td><td>WASHINGTON</td><td>ROBINHILL PLANT</td><td>4230823003</td></t<>	PA	WASHINGTON	ROBINHILL PLANT	4230823003
TX MIDLAND BRADFORD RANCH 004900A003 TX CROCKETT OZONA 004900A003 TX CETOR HEADLEE DEVONIAN 004900A002 TX VAN ZANDT VAN 004900M002 TX ANDREWS DOLLARHIDE 004900M007 TX ANDREWS DOLLARHIDE 004900M007 TX YOUNG INDIAN MOUND 0072770001 TX CRANE C828920003 TX TERRY MALLET CO2 023176002 TX YOAKUM WASSON 023176002 TX YOAKUM DENIVER CO2 023176003 TX TERRY SLALGHTER 023176007 TX CERRY SLALG	TN	HAWKINS	ROGERSVILLE CRYO PLANT	4516131001
TX CROCKETT OZONA 0448004017 TX ECTOR HEADLEE DEVONIAN 0048000408 TX VAN ZANDT VAN 0048000401 TX ANDREWS DOLLARHIDE 004000001 TX BORDEN HANOVER REINECKE 0048000101 TX YOUNG INDIAN MOUND 0072770001 TX CRANE 0208500003 TX TERRY MALLET CO2 0231704001 TX YOAKUM WASSON 0231704002 TX YOAKUM DENVER CO2 0231704004 TX YOAKUM DENVER CO2 0231704004 TX TERRY SLAUGHTER 0231704006 TX TERRY SLAUGHTER 0231704007 TX SCURRY SALT CREEK 0231704007 TX SCURRY SALT CREEK 0231704009 TX CRANE BUYMT NGL CAS CAP PLANT 0231704007 TX CRANE BUYMT NGL CAS CAP PLANT 0231704007 TX	TX	GAINES	SSAU CO2	0008000002
TX ECTOR HEADLEE DEVONIAN 0049004002 TX VAN ZANDT VAN 00490000001 TX ADREWS DOLLARHIDE 0049000001 TX BORDEN HANOVER REINECKE 0049000007 TX YOUNG INDIAN MOUND 0072270001 TX YOAKUM CRANE 0208050003 TX TYARIM WASSON 0231704001 TX YOAKUM WASSON 0231704003 TX YOAKUM DENVER CO2 0231704003 TX TYORIUM DENVER CO2 0231704003 TX TYORKUM DENVER CO2 0231704006 TX TYORKUM DESTORATION CO2 0231704007 TX TX TYORKUM DESTORATION CO2 0231704007 TX TX GERRY WILLARD 0231704007 TX SCURRY SALT CREEK 0231704007 TX CANNE BLOCK S1 0231704007 TX CANNE BLOCK S1 0231704	TX	MIDLAND	BRADFORD RANCH	004900A003
TX VAN ZANDT VAN 004000M002 TX ANDREWS DOLLARHIDE 0040000001 TX YOUNG INDIAN MOUND 0072270001 TX CRANE CRANE 0208280003 TX CRANE CRANE 0208280003 TX TERRY MALLET CO2 0231704001 TX YOAKUM DENVER CO2 0231704002 TX YOAKUM DENVER CO2 0231704004 TX TERRY SLUGHTER 0231704006 TX TERRY WILLARD 0231704006 TX TERRY SALT CREEK 0231704000 TX GAINES VIPMT NOL GAS CAP PLANT 0231704000 TX CRANE BLOCK 31 0231704000 TX CRANE BLOCK 31 0231704000 TX HEMPHILL HEMPHILL HEMPHILL 0823170000 TX HEMPHILL HEMPHILL 0823170000 023170000 TX GEASTLAND DESDEMONA 08383110	TX	CROCKETT	OZONA	004900A017
TX ANDREWS DOLLANHIDE 044000U001 TX BORDEN HANDVER REINECKE 0040000002 TX YOUNG INDIAM MOUND 0072770001 TX CRANE 0208250003 TX TERRY MALET CO2 0231704001 TX YOAKUM WASSON 0231704003 TX YOAKUM DENVER CO2 0231704003 TX TERRY SLAUCHTER 0231704004 TX TERRY SLAUCHTER 0231704006 TX TERRY WILLARD 0231704007 TX SCURRY SALT CREEK 0231704009 TX GANES WPMT NGL GAS CAP PLANT 0231704009 TX CERANE BLOCK S1 0231704009 TX LERRY SALT CREEK 0231704009 TX LERRY	TX	ECTOR	HEADLEE DEVONIAN	004900A028
TX BORDEN HANOVER REINECKE 004000002 TX YOUNG INDIAN MOUND 0072270001 TX CRANE 020820003 TX TERRY MALLET CO2 0231704001 TX YOAKUM WASSON 0231704002 TX YOAKUM DENVER CO2 0231704004 TX TERRY SLAUGHTER 0231704006 TX TERRY SLAUGHTER 0231704007 TX SURRY SALT GREEK 0231704009 TX GAINES WPMT NOL GAS CAP PLANT 0231704009 TX CERANE BLOCK 31 0231704009 TX CERANE BLOCK 31 0231704009 TX UPTON MIDIKIFF BENEDUM MIDDLE CONCHO 028370400 TX LEMPHILL HEMPHILL HEMPHILL 028385001 TX LEMPHILL HEMPHILL 028385001 TX CLAY BRIDWELL RIVER RANCH 068580001 TX CLAY BRIDWEL RIVER RANCH 068580001	TX	VAN ZANDT	VAN	004900M002
TX YOUNG INDIAN MOUND 0072270001 TX CRANE CRANE 0208250003 TX TERRY MALLET CO2 0231704001 TX YOAKUM WASSON 0231704002 TX YOAKUM DENVER CO2 0231704003 TX TERRY SIALUSHTER 0231704006 TX TERRY WILLARD 0231704007 TX SCURRY SALT CREEK 0231704007 TX SCURRY SALT CREEK 0231704007 TX CRANE BLOCK 31 0231704009 TX CRANE BLOCK 31 0231704009 TX CRANE BLOCK 31 0231704009 TX UPTON MIDNIFF BENEDUM MIDDLE CONCHO 0236961021 TX UPTON MIDNIFF BENEDUM MIDDLE CONCHO 0236961021 TX CHANE SUNRAY 062595C015 TX CHAY BRIDWELL RIVER RANCH 0655360001 TX CRAY MCLEAN PLANT 062595C015 <t< td=""><td>TX</td><td>ANDREWS</td><td>DOLLARHIDE</td><td>004900U001</td></t<>	TX	ANDREWS	DOLLARHIDE	004900U001
TX CRANE CRANE 0208250003 TX TERRY MALLET CO2 0231704001 TX YOAKUM WASSON 0231704003 TX YOAKUM DENVER CO2 0231704003 TX TERRY SLAUGHTER 0231704006 TX TERRY SULURITER 0231704007 TX SCURRY SAL TOREEK 0231704007 TX GAINES WPHIT NGL GAS CAP PLANT 0231704009 TX GRANES WPHIT NGL GAS CAP PLANT 0231704000 TX GRANE BLOCK 31 0231704000 TX LENDY MIDMIFF BENEDUM MIDDLE CONCHO 0285950014 TX HEMPHILL HEMPHILL 062595C015 TX HEMPHILL HEMPHILL 062595C015 TX HEMPHILL HEMPHILL 065595001 TX HEAPH JOAQUIN PLANT 068550001 TX GRAY MCLEAN PLANT 068550001 TX SHEBY STOCKMAN PLANT 0903751010	TX	BORDEN	HANOVER REINECKE	004900U002
TX TERRY MALLET CO2 0231704001 TX YOAKUM WASSON 0231704002 TX YOAKUM DENVER CO2 0231704003 TX TERRY SLAUGHTER 0231704006 TX TERRY WILLARD 0231704006 TX SCURRY SALT CREEK 0231704007 TX GAINES WPMIT NGL CAS CAP PLANT 0231704009 TX CRANE BLOCK 31 0231704009 TX CRANE BLOCK 31 0231704009 TX UPTON MIDNIFF BENEDUM MIDDLE CONCHO 0285951021 TX UPTON MIDNIFF BENEDUM MIDDLE CONCHO 02859501621 TX HEMPHILL HEMPHILL HEMPHILL TX MOORE SUNRAY 0625950014 TX CLAY BRIDWELL RIVER RANCH 0655950001 TX CLAY BRIDWELL RIVER RANCH 0655950001 TX CRAY MCLEAN PLANT 0635950001 TX SHELBY JOAQUIN PLANT 06	TX	YOUNG	INDIAN MOUND	0072270001
TX YOAKUM WASSON 0231704002 TX YOAKUM DENVER CO2 0231704003 TX TERRY SLAUGHTER 0231704004 TX TERRY WILLARD 0231704006 TX SCURRY SALT CREEK 0231704007 TX GAINES WPMT NGL GAS CAP PLANT 0231704009 TX CRANE BLOCK 31 023170C002 TX UPTON MIDIGIF BENEDUM MIDDLE CONCHO 0285950C14 TX UPTON MIDIGIF BENEDUM MIDDLE CONCHO 0285950C14 TX HEMPHILL HEMPHILL 062595C015 TX HEMPHILL HEMPHILL 062595C015 TX CLAY BRIDWELL RIVER RANCH 065395001 TX EASTLAND DESDEMONA 08939311001 TX EASTLAND DESDEMONA 0893951003 TX SHELBY JOAQUIN PLANT 0903751009 TX SHELBY JOANDIN STATE 0967881003 TX SHELBY JOHNSON STATE	TX	CRANE	CRANE	0208250003
TX YOAKUM DENVER CO2 0231704003 TX TERRY SLAUGHTER 0231704004 TX TERRY WILLARD 0231704006 TX SCURRY SALT CREEK 0231704007 TX GAINES WPMT NGL GAS CAP PLANT 0231704009 TX CRANE BLOCK 31 023170C002 TX LUPTON MIDISHE BENEDUM MIDDLE CONCHO 023505021 TX HEMPHILL HEMPHILL 062595C014 TX MOORE SUNRAY 062595C014 TX MOORE SUNRAY 062595C015 TX CLAY BRIDWELL RIVER RANCH 062595C014 TX CLAY BRIDWELL RIVER RANCH 062595C014 TX CLAY BRIDWELL RIVER RANCH 062595C015 TX CLAY BRIDWELL RIVER RANCH 062595C015 TX CLAY BRIDWELL RIVER RANCH 062595C015 TX SEREBY JOAQUIN PLANT 06895350003 TX SELBY STOCKMANDLANT	TX	TERRY	MALLET CO2	0231704001
TX TERRY SLAUGHTER 0231704004 TX TERRY WILLARD 0231704006 TX SCURRY SALT CREEK 0231704007 TX GAINES WPMT NGL GAS CAP PLANT 0231704009 TX CRANE BLOCK 31 0231704009 TX UPTON MIDKIFF BENEDUM MIDDLE CONCHO 0285951021 TX UPTON MIDKIFF BENEDUM MIDDLE CONCHO 028595014 TX HEMPHILL HEMPHILL 0625950014 TX MORE SUNRAY 0625950015 TX CAY BRIDWELL RIVER RANCH 0695050001 TX CASTAND DESDEMONA 0835311001 TX GRAY MCLEAN PLANT 0803751009 TX SHELBY JOAQUIN PLANT 0903751010 TX SHELBY STOCKMAN PLANT 0903751010 TX SHELBY STOCKMAN PLANT 0903751010 TX HUTCHINSON PANTEX 11154001 TX HOOD COWTOWNCORVETTE	TX	YOAKUM	WASSON	0231704002
TX TERRY WILLARD 0231704006 TX SCURRY SALT CREEK 0231704007 TX GAINES WPMT NGL GAS CAP PLANT 0231704009 TX CRANE BLOCK 31 0231700002 TX UPTON MIDKIFF BENEDUM MIDDLE CONCHO 0285951021 TX UPTON MIDKIFF BENEDUM MIDDLE CONCHO 0285950015 TX HEMPHILL HEMPHILL 0625950015 TX CLAY BRIDWELL RIVER RANCH 0655390001 TX CLAY BRIDWELL RIVER RANCH 0655390001 TX EASTLAND DESDEMONA 0835311001 TX GRAY MCLEAN PLANT 0806970003 TX SHELBY JOAQUIM PLANT 0903751010 TX SHELBY STOCKMAN PLANT 0903751010 TX REEVES JOHNSON STATE 0957881003 TX HOOD COWTOWN/CORVETTE 094641001 TX HUTCHINSON PANTEX 11153401001 TX COLORADO H	TX	YOAKUM	DENVER CO2	0231704003
TX SCURRY SALT CREEK 0231704007 TX GAINES WPMT NGL GAS CAP PLANT 0231704009 TX CRANE BLOCK 31 023170C002 TX UPTON MIDKIFF BENEDUM MIDDLE CONCHO 0285951021 TX HEMPHILL HEMPHILL 062595C014 TX MOORE SUNRAY 062595C015 TX CLAY BRIDWELL RIVER RANCH 0655350001 TX CLAY BRIDWELL RIVER RANCH 0655350001 TX CASTAND DESDEMONA 0833311001 TX GRAY MCLEAN PLANT 0803751003 TX SHELBY JOAQUIN PLANT 0903751010 TX SHELBY JOHNSON STATE 0997681003 TX REEVES JOHNSON STATE 0997681003 TX HOOD COWTOWN/CORVETTE 0994641001 TX HUTCHINSON PANTEX 1115470045 TX HUTCHINSON PANTEX 1115401001 TX MONTAGUE SANT JO <	TX	TERRY	SLAUGHTER	0231704004
TX GAINES WPMT NGL GAS CAP PLANT 0231704009 TX CRANE BLOCK 31 023170C002 TX UPTON MIDKIFF BENEDUM MIDDLE CONCHO 02859650121 TX HEMPHILL HEMPHILL 0625965014 TX MOORE SUNRAY 062895C015 TX CLAY BRIDWELL RIVER RANCH 065350001 TX CLAY BRIDWELL RIVER RANCH 0655350001 TX GRAY MCIEAN PLANT 0803571003 TX SHELBY JOAQUIN PLANT 0903751009 TX SHELBY JOAQUIN PLANT 0903751009 TX SHELBY STOCKMAN PLANT 0903751010 TX SHELBY STOCKMAN PLANT 0903751010 TX REEVES JOHNSON STATE 095768103 TX HOOD COWTOWN/CORVETTE 0994841001 TX HUTCHINSON PANTEX 1115470045 TX HUTCHINSON PANTEX 1115470045 TX HOTTAGE SAINT JO	TX	TERRY	WILLARD	0231704006
TX CRANE BLOCK 31 023170C002 TX UPTON MIDKIFF BENEDUM MIDDLE CONCHO 0285951021 TX HEMPHILL HEMPHILL 062595C014 TX HOODE SUNRAY 062595C015 TX CLAY BRIDWELL RIVER RANCH 0655350001 TX CLAY BRIDWELL RIVER RANCH 0655350001 TX GRAY MCLEAN PLANT 0835311001 TX GRAY MCLEAN PLANT 0903751009 TX SHELBY STOCKMAN PLANT 0903751010 TX REEVES JOHNSON STATE 0997681003 TX HOOD COWTOWNCORVETTE 0994641001 TX HOOD COWTOWNCORVETTE 0994641001 TX HOTOHINSON PANTEX 1115470045 TX COLORADO HOUSTON CENTRAL 1153401001 TX MONTAGUE SAINT JO 1153401001 TX MONTAGUE SAINT JO 1153401001 TX PARKER SILVER CREEK PLANT	TX	SCURRY	SALT CREEK	0231704007
TX UPTON MIDKIFF BENEDUM MIDDLE CONCHO 0285950014 TX HEMPHILL HEMPHILL 062595C014 TX MOORE SUNRAY 062595C015 TX CLAY BRIDWELL RIVER RANCH 0655350001 TX CLAY BRIDWELL RIVER RANCH 0655350001 TX CRAY MCLEAN PLANT 0889570003 TX SHELBY JOAQUIN PLANT 0903751009 TX SHELBY JOAQUIN PLANT 0903751010 TX SHELBY STOCKMAN PLANT 0903751010 TX HUTCHINSON PANTEX 1115470045 TX HUTCHINSON PANTEX 1115470065 TX HUTCHINSON PANTEX 11154404001 TX COLORADO HOUSTON CENTRAL 1120540401 TX PARKER SILVER CREEK PLA	TX	GAINES	WPMT NGL GAS CAP PLANT	0231704009
TX HEMPHILL HEMPHILL 062595C014 TX MOORE SUNRAY 062595C015 TX CLAY BRIDWELL RIVER RANCH 0655350001 TX EASTLAND DESDEMONA 0835311001 TX GRAY MCLEAN PLANT 0868970003 TX SHELBY JOAQUIN PLANT 0903751009 TX SHELBY STOCKMAN PLANT 0903751010 TX REEVES JOHNSON STATE 09937681003 TX HOOD COWTOWN/CORVETTE 0994641001 TX HUTCHINSON PANTEX 1115470045 TX COLORADO HOUSTON CENTRAL 1153401001 TX COLORADO HOUSTON CENTRAL 1153404001 TX CRANE CORDONAL LAKE 1209250039 TX PARKER SILVER CREEK PLANT	TX	CRANE	BLOCK 31	023170C002
TX MOORE SUNRAY 062595C015 TX CLAY BRIOWELL RIVER RANCH 0655350001 TX EASTLAND DESDEMONA 0839311001 TX SHAY MCLEAN PLANT 0869570003 TX SHELBY JOAQUIN PLANT 0903751009 TX SHELBY STOCKMAN PLANT 0903751010 TX REEVES JOHNSON STATE 0967681003 TX HODD COWTOWN/CORVETTE 0984641001 TX HOTCHINSON PANTEX 1115470045 TX HOTCHINSON PANTEX 1115340101 TX HOTCHINSON PANTEX 1115340101 TX HOTCHINSON PANTEX 1115340101 TX MONTAGUE SAINT JO 1153404001 TX PARKER SILVER CREEK PLANT 121087040	TX	UPTON	MIDKIFF BENEDUM MIDDLE CONCHO	0285951021
TX CLAY BRIDWELL RIVER RANCH 0655350001 TX EASTLAND DESDEMONA 0835311001 TX GRAY MCLEAN PLANT 0889870003 TX SHELBY JOAQUIN PLANT 0903751009 TX SHELBY STOCKMAN PLANT 0903751010 TX REEVES JOHNSON STATE 0997681003 TX HOOD COWTOWN/CORVETTE 0994641001 TX HUTCHINSON PANTEX 1115470045 TX COLORADO HOUSTON CENTRAL 1153401001 TX MONTAGUE SAINT JO 1153404001 TX MONTAGUE SAINT JO 1153404001 TX MONTAGUE SAINT JO 1153404001 TX PARKER SILVER CREEK PLANT 1210870003 TX PARKER SILVER CREEK PLANT 1210874020 TX PARKER AZLE 1210874020 TX LAVACA WILCOX 1320320007 TX LAVACA WILCOX 1320320007	TX	HEMPHILL	HEMPHILL	062595C014
TX EASTLAND DESDEMONA 0835311001 TX GRAY MCLEAN PLANT 0869570003 TX SHELBY JOAQUIN PLANT 0903751009 TX SHELBY STOCKMAN PLANT 0903751010 TX REEVES JOHNSON STATE 0857681003 TX HOOD COWTOWNCORVETTE 0994641001 TX HUTCHINSON PANTEX 1115470045 TX HUTCHINSON PANTEX 1115470045 TX HOOD COWTOWNCORVETTE 0994641001 TX HUTCHINSON PANTEX 1115470045 TX HOADAD HOUSTON CENTRAL 1153401001 TX MONTAGUE SAINT JO 11534040101 TX MONTAGUE SAINT JO 1153404001 TX PARKER SILVER CREEK PLANT 1210872003 TX PARKER SILVER CREEK PLANT 1210874020 TX PARKER AZLE 1210874020 TX LAVACA WILCOX 1320320007	TX	MOORE	SUNRAY	062595C015
TX GRAY MCLEAN PLANT 0869570003 TX SHELBY JOAQUIN PLANT 0903751009 TX SHELBY STOCKMAN PLANT 0903751010 TX REEVES JOHNSON STATE 0957681003 TX HOOD COWTOWN/CORVETTE 0994641001 TX HOOD PANTEX 1115470045 TX COLORADO HOUSTON CENTRAL 11153401001 TX MONTAGUE SAINT JO 1153404001 TX MONTAGUE SAINT JO 1153404001 TX CRANE CORDONA LAKE 1209250039 TX PARKER SILVER CREEK PLANT 1210874003 TX PARKER SILVER CREEK PLANT 1210874015 TX PARKER GOFORTH 1210874020 TX PARKER AZLE 1210874020 TX LAVACA WILCOX 1320320007 TX ECTOR ROBERTS RANCH 13203200012 TX UPTON PEGASUS 13203200018	TX	CLAY	BRIDWELL RIVER RANCH	0655350001
TX SHELBY JOAQUIN PLANT 0903751009 TX SHELBY STOCKMAN PLANT 0903751010 TX REEVES JOHNSON STATE 0957681003 TX HOOD COWTOWN/CORVETTE 0994641001 TX HUTCHINSON PANTEX 1115470045 TX COLORADO HOUSTON CENTRAL 1153401001 TX MONTAGUE SAINT JO 1163404001 TX CRANE CORDONA LAKE 1209250039 TX PARKER SILVER CREEK PLANT 1210870003 TX PARKER SILVER CREEK PLANT 1210874015 TX PARKER AZLE 1210874020 TX PARKER AZLE 1210874020 TX LAVACA WILCOX 1320320007 TX ECTOR ROBERTS RANCH 1320320001 TX JEFFERSON CIPCO SUPERSYSTEM 1320320012 TX UPTON PEGASUS 1320320018 TX BROOKS LA GLORIA 1320320033				
TX SHELBY STOCKMAN PLANT 0903751010 TX REEVES JOHNSON STATE 0957681003 TX HOOD COWTOWN/CORVETTE 0994641001 TX HUTCHINSON PANTEX 1115470045 TX COLORADO HOUSTON CENTRAL 1153401001 TX MONTAGUE SAINT JO 1153404001 TX MONTAGUE SAINT JO 1153404001 TX CRANE CORDONA LAKE 1209250039 TX PARKER CORDONA LAKE 1209250039 TX PARKER SILVER CREEK PLANT 1210870003 TX PARKER GOFORTH 1210874015 TX PARKER AZLE 1210874020 TX LAVACA WILCOX 1320320007 TX LATOR ROBERTS RANCH 1320320001 TX JEFFERSON CIPCO SUPERSYSTEM 1320320018 TX UPTON PEGASUS 13203220018 TX BROOKS LA GLORIA 13203220018 </td <td>TX</td> <td></td> <td></td> <td></td>	TX			
TX REEVES JOHNSON STATE 0957681003 TX HOOD COWTOWN/CORVETTE 0994641001 TX HUTCHINSON PANTEX 1115470045 TX COLORADO HOUSTON CENTRAL 1153401001 TX MONTAGUE SAINT JO 1153404001 TX CRANE CORDONA LAKE 1209250039 TX PARKER SILVER CREEK PLANT 1210870003 TX PARKER SILVER CREEK PLANT 1210874015 TX PARKER GOFORTH 1210874020 TX PARKER AZLE 1210874020 TX LAVACA WILCOX 1320320007 TX LAVACA WILCOX 1320320001 TX JEFFERSON CIPCO SUPERSYSTEM 1320320012 TX UPTON PEGASUS 1320320012 TX UPTON PEGASUS 13203200018 TX DROKS LA GLORIA 13203200023 TX NUECES GULF PLAINS 1320320003	TX	SHELBY	JOAQUIN PLANT	0903751009
TX HOOD COWTOWN/CORVETTE 0994641001 TX HUTCHINSON PANTEX 1115470045 TX COLORADO HOUSTON CENTRAL 1153401001 TX MONTAGUE SAINT JO 1153404001 TX MONTAGUE SAINT JO 1153404001 TX CRANE CORDONA LAKE 1209250039 TX PARKER SILVER CREEK PLANT 1210870003 TX PARKER GOFORTH 1210874015 TX PARKER AZLE 1210874020 TX PARKER AZLE 1210874020 TX LAVACA WILCOX 1320320007 TX ECTOR ROBERTS RANCH 1320320001 TX JEFFERSON CIPCO SUPERSYSTEM 1320320011 TX JUPTON PEGASUS 1320320012 TX UPTON PEGASUS 1320320018 TX BROOKS LA GLORIA 1320320023 TX NUECES GULF PLAINS 1320320033	TX			
TX HUTCHINSON PANTEX 1115470045 TX COLORADO HOUSTON CENTRAL 1153401001 TX MONTAGUE SAINT JO 1153404001 TX CRANE CORDONA LAKE 1209250039 TX PARKER SILVER CREEK PLANT 1210870003 TX PARKER GOFORTH 1210874015 TX PARKER AZLE 1210874020 TX LAVACA WILCOX 1320320007 TX ECTOR ROBERTS RANCH 1320320007 TX JEFFERSON CIPCO SUPERSYSTEM 1320320012 TX UPTON PEGASUS 1320320012 TX UPTON PEGASUS 1320320018 TX BROOKS LA GLORIA 1320320018 TX BROOKS LA GLORIA 1320320033 TX NUECES GULF PLAINS 1320320034 TX PANOLA EAST TEXAS 1320320036 TX SUTTON SONORA 1320320046 <t< td=""><td></td><td></td><td></td><td></td></t<>				
TX COLORADO HOUSTON CENTRAL 1153401001 TX MONTAGUE SAINT JO 1153404001 TX CRANE CORDONA LAKE 1209250039 TX PARKER SILVER CREEK PLANT 1210870003 TX PARKER GOFORTH 1210874015 TX PARKER AZLE 1210874020 TX LAVACA WILCOX 1320320007 TX ECTOR ROBERTS RANCH 1320320011 TX JEFFERSON CIPCO SUPERSYSTEM 1320320012 TX UPTON PEGASUS 1320320018 TX BROOKS LA GLORIA 1320320018 TX BROOKS LA GLORIA 1320320033 TX NUECES GULF PLAINS 1320320033 TX NUECES GULF PLAINS 1320320034 TX PANOLA EAST TEXAS 1320320034 TX SUTTON SONORA 1320320046 TX ANDREWS FULLERTON 1320320069				
TX MONTAGUE SAINT JO 1153404001 TX CRANE CORDONA LAKE 1209250039 TX PARKER SILVER CREEK PLANT 1210870003 TX PARKER GOFORTH 1210874015 TX PARKER AZLE 1210874020 TX LAVACA WILCOX 1320320007 TX ECTOR ROBERTS RANCH 1320320001 TX JEFFERSON CIPCO SUPERSYSTEM 1320320012 TX UPTON PEGASUS 1320320018 TX BROOKS LA GLORIA 1320320023 TX CROCKETT OZONA 1320320023 TX NUECES GULF PLAINS 1320320034 TX PANOLA EAST TEXAS 1320320036 TX SUTTON SONORA 1320320046 TX SUTTON SONORA 1320320048 TX ANDREWS FULLERTON 1320320069 TX GRAYSON PANHANDLE 1320320062 TX				
TX CRANE CORDONA LAKE 1209250039 TX PARKER SILVER CREEK PLANT 1210870003 TX PARKER GOFORTH 1210874015 TX PARKER AZLE 1210874020 TX LAVACA WILCOX 1320320007 TX ECTOR ROBERTS RANCH 1320320011 TX JEFFERSON CIPCO SUPERSYSTEM 1320320012 TX UPTON PEGASUS 1320320018 TX BROOKS LA GLORIA 1320320023 TX CROCKETT OZONA 1320320033 TX NUECES GULF PLAINS 1320320034 TX PANOLA EAST TEXAS 1320320036 TX SUTTON SONORA 1320320046 TX SUTTON SONORA 1320320048 TX ANDREWS FULLERTON 1320320069 TX ECTOR GOLDSMITH 1320320060 TX GRAYSON PANHANDLE 1320320063 TX				
TX PARKER SILVER CREEK PLANT 1210870003 TX PARKER GOFORTH 1210874015 TX PARKER AZLE 1210874020 TX LAVACA WILCOX 1320320007 TX ECTOR ROBERTS RANCH 13203202011 TX JEFFERSON CIPCO SUPERSYSTEM 1320320012 TX UPTON PEGASUS 1320320018 TX BROOKS LA GLORIA 1320320023 TX CROCKETT OZONA 1320320003 TX NUECES GULF PLAINS 1320320034 TX PANOLA EAST TEXAS 1320320036 TX SUTTON SONORA 1320320006 TX GROCKETT SW OZONA 1320320048 TX ANDREWS FULLERTON 1320320069 TX ECTOR GOLDSMITH 1320320060 TX GRAYSON PANHANDLE 1320320062 TX MIDLAND SPRABERRY 1320320064 TX <td></td> <td></td> <td></td> <td></td>				
TX PARKER GOFORTH 1210874015 TX PARKER AZLE 1210874020 TX LAVACA WILCOX 1320320007 TX ECTOR ROBERTS RANCH 1320320011 TX JEFFERSON CIPCO SUPERSYSTEM 1320320012 TX UPTON PEGASUS 1320320018 TX BROOKS LA GLORIA 1320320023 TX CROCKETT OZONA 1320320033 TX NUECES GULF PLAINS 1320320034 TX PANOLA EAST TEXAS 1320320036 TX SUTTON SONORA 1320320046 TX SUTTON SONORA 1320320048 TX ANDREWS FULLERTON 1320320048 TX ANDREWS FULLERTON 1320320060 TX GRAYSON PANHANDLE 1320320062 TX MIDLAND SPRABERRY 1320320064 TX HOOD TOLAR 1320320080				
TX PARKER AZLE 1210874020 TX LAVACA WILCOX 1320320007 TX ECTOR ROBERTS RANCH 1320320011 TX JEFFERSON CIPCO SUPERSYSTEM 1320320012 TX UPTON PEGASUS 1320320018 TX BROOKS LA GLORIA 1320320023 TX CROCKETT OZONA 1320320033 TX NUECES GULF PLAINS 1320320034 TX PANOLA EAST TEXAS 1320320036 TX SUTTON SONORA 1320320046 TX CROCKETT SW OZONA 1320320048 TX ANDREWS FULLERTON 1320320059 TX ECTOR GOLDSMITH 1320320060 TX GRAYSON PANHANDLE 1320320062 TX MIDLAND SPRABERRY 1320320063 TX FAYETTE AUSTIN GIDDINGS 1320320064 TX HOOD TOLAR 1320320080				
TX LAVACA WILCOX 1320320007 TX ECTOR ROBERTS RANCH 1320320011 TX JEFFERSON CIPCO SUPERSYSTEM 1320320012 TX UPTON PEGASUS 1320320018 TX BROOKS LA GLORIA 1320320023 TX CROCKETT OZONA 1320320033 TX NUECES GULF PLAINS 1320320034 TX PANOLA EAST TEXAS 1320320036 TX SUTTON SONORA 1320320046 TX SUTTON SONORA 1320320048 TX ANDREWS FULLERTON 1320320059 TX ECTOR GOLDSMITH 1320320060 TX GRAYSON PANHANDLE 1320320062 TX MIDLAND SPRABERRY 1320320063 TX FAYETTE AUSTIN GIDDINGS 1320320064 TX HOOD TOLAR 1320320080				
TX ECTOR ROBERTS RANCH 1320320011 TX JEFFERSON CIPCO SUPERSYSTEM 1320320012 TX UPTON PEGASUS 1320320018 TX BROOKS LA GLORIA 1320320023 TX CROCKETT OZONA 1320320033 TX NUECES GULF PLAINS 1320320034 TX PANOLA EAST TEXAS 1320320036 TX SUTTON SONORA 1320320046 TX CROCKETT SW OZONA 1320320048 TX ANDREWS FULLERTON 1320320059 TX ECTOR GOLDSMITH 1320320060 TX GRAYSON PANHANDLE 1320320062 TX MIDLAND SPRABERRY 1320320063 TX FAYETTE AUSTIN GIDDINGS 1320320064 TX HOOD TOLAR 1320320080				
TX JEFFERSON CIPCO SUPERSYSTEM 1320320012 TX UPTON PEGASUS 1320320018 TX BROOKS LA GLORIA 1320320023 TX CROCKETT OZONA 1320320033 TX NUECES GULF PLAINS 1320320034 TX PANOLA EAST TEXAS 1320320036 TX SUTTON SONORA 1320320046 TX CROCKETT SW OZONA 1320320048 TX ANDREWS FULLERTON 1320320059 TX ECTOR GOLDSMITH 1320320060 TX GRAYSON PANHANDLE 1320320062 TX MIDLAND SPRABERRY 1320320063 TX FAYETTE AUSTIN GIDDINGS 1320320064 TX HOOD TOLAR 1320320080				
TX UPTON PEGASUS 1320320018 TX BROOKS LA GLORIA 1320320023 TX CROCKETT OZONA 1320320033 TX NUECES GULF PLAINS 1320320034 TX PANOLA EAST TEXAS 1320320036 TX SUTTON SONORA 1320320046 TX CROCKETT SW OZONA 1320320048 TX ANDREWS FULLERTON 1320320059 TX ECTOR GOLDSMITH 1320320060 TX GRAYSON PANHANDLE 1320320062 TX MIDLAND SPRABERRY 1320320063 TX FAYETTE AUSTIN GIDDINGS 1320320064 TX HOOD TOLAR 1320320080				
TX BROOKS LA GLORIA 1320320023 TX CROCKETT OZONA 1320320033 TX NUECES GULF PLAINS 1320320034 TX PANOLA EAST TEXAS 1320320036 TX SUTTON SONORA 1320320046 TX CROCKETT SW OZONA 1320320048 TX ANDREWS FULLERTON 1320320059 TX ECTOR GOLDSMITH 1320320060 TX GRAYSON PANHANDLE 1320320062 TX MIDLAND SPRABERRY 1320320063 TX FAYETTE AUSTIN GIDDINGS 1320320064 TX HOOD TOLAR 1320320080				
TX CROCKETT OZONA 1320320033 TX NUECES GULF PLAINS 1320320034 TX PANOLA EAST TEXAS 1320320036 TX SUTTON SONORA 1320320046 TX CROCKETT SW OZONA 1320320048 TX ANDREWS FULLERTON 1320320059 TX ECTOR GOLDSMITH 1320320060 TX GRAYSON PANHANDLE 1320320062 TX MIDLAND SPRABERRY 1320320063 TX FAYETTE AUSTIN GIDDINGS 1320320064 TX HOOD TOLAR 1320320080				
TX NUECES GULF PLAINS 1320320034 TX PANOLA EAST TEXAS 1320320036 TX SUTTON SONORA 1320320046 TX CROCKETT SW OZONA 1320320048 TX ANDREWS FULLERTON 1320320059 TX ECTOR GOLDSMITH 1320320060 TX GRAYSON PANHANDLE 1320320062 TX MIDLAND SPRABERRY 1320320063 TX FAYETTE AUSTIN GIDDINGS 1320320064 TX HOOD TOLAR 1320320080				
TX PANOLA EAST TEXAS 1320320036 TX SUTTON SONORA 1320320046 TX CROCKETT SW OZONA 1320320048 TX ANDREWS FULLERTON 1320320059 TX ECTOR GOLDSMITH 1320320060 TX GRAYSON PANHANDLE 1320320062 TX MIDLAND SPRABERRY 1320320063 TX FAYETTE AUSTIN GIDDINGS 1320320064 TX HOOD TOLAR 1320320080				
TX SUTTON SONORA 1320320046 TX CROCKETT SW OZONA 1320320048 TX ANDREWS FULLERTON 1320320059 TX ECTOR GOLDSMITH 1320320060 TX GRAYSON PANHANDLE 1320320062 TX MIDLAND SPRABERRY 1320320063 TX FAYETTE AUSTIN GIDDINGS 1320320064 TX HOOD TOLAR 1320320080				
TX CROCKETT SW OZONA 1320320048 TX ANDREWS FULLERTON 1320320059 TX ECTOR GOLDSMITH 1320320060 TX GRAYSON PANHANDLE 1320320062 TX MIDLAND SPRABERRY 1320320063 TX FAYETTE AUSTIN GIDDINGS 1320320064 TX HOOD TOLAR 1320320080				
TX ANDREWS FULLERTON 1320320059 TX ECTOR GOLDSMITH 1320320060 TX GRAYSON PANHANDLE 1320320062 TX MIDLAND SPRABERRY 1320320063 TX FAYETTE AUSTIN GIDDINGS 1320320064 TX HOOD TOLAR 1320320080				
TX ECTOR GOLDSMITH 1320320060 TX GRAYSON PANHANDLE 1320320062 TX MIDLAND SPRABERRY 1320320063 TX FAYETTE AUSTIN GIDDINGS 1320320064 TX HOOD TOLAR 1320320080				
TX GRAYSON PANHANDLE 1320320062 TX MIDLAND SPRABERRY 1320320063 TX FAYETTE AUSTIN GIDDINGS 1320320064 TX HOOD TOLAR 1320320080				
TX MIDLAND SPRABERRY 1320320063 TX FAYETTE AUSTIN GIDDINGS 1320320064 TX HOOD TOLAR 1320320080				
TX FAYETTE AUSTIN GIDDINGS 1320320064 TX HOOD TOLAR 1320320080				
TX HOOD TOLAR 1320320080				
THE THE TOTAL TOTA				
			LE MVENO	. S_OS_EGG !

TX	WISE	BRIDGEPORT	1379050005
TX	JOHNSON	WEST JOHNSON COUNTY PLANT	1379050008
TX	JASPER	BROOKELAND	1519771002
TX	HEMPHILL	ARRINGTON	1519772010
TX	HEMPHILL	CANADIAN 143	1519772011
TX	GRAY	GRAY COUNTY	1519772012
TX	GRAY	LEFORS	1519772019
TX	CARSON	CARGRAY	1519772022
TX	ROBERTS	RED DEER	1519773001
TX	AUSTIN	BLEIBLERVILLE	1519774001
TX	RUSK	REKLAW	1519774002
TX	HARDEMAN	CONLEY	1541850001
TX	CASS	BRYANS MILL	1609450009
TX	CASS	EAST TEXAS	1609452001
TX	RUSK	HENDERSON	1609452002
TX	GREGG	LONGVIEW	1609452010
TX	HEMPHILL	HOBART CRYO PLANT	1609454002
TX	HEMPHILL	HOBART RANCH A	1609454003
TX	WHEELER	ZYBACH	1609454005
TX	ROBERTS	OSBOURNE PLANT	1609454006
TX	WHEELER	HIDETOWN PLANT	1609454007
TX	WHEELER	ALLISON PLANT	1609454008
TX	PALO PINTO	LONE CAMP	1609457003
TX	ERATH	HUCKABAY	1609457004
TX	PALO PINTO	GORDON	1609457011
TX	PARKER	SPRINGTOWN	1609457012
TX	HENDERSON	TRINIDAD	1609457013
TX	PALO PINTO	BARTON CHAPEL	1609457016
TX	PARKER	WEATHERFORD	1609457017
TX	ARCHER	LONGHORN	1611072007
TX	WOOD	HAINESVILLE	1614950003
TX	FAYETTE	LA GRANGE	1616071001
TX	MCMULLEN	MCMULLEN	1616072001
TX	JOHNSON	GODLEY	1616073001
TX	NUECES	SHOUP	1622244004
TX	STARR	DELMITA	1622244005
TX	HIDALGO	GILMORE	1622244006
TX	BEXAR	SAN MARTIN	1622244007
TX	SUTTON	SONORA	1622244008
TX TX	JIM HOGG DE WITT	THOMPSONVILLE ARMSTRONG	1622244009 1622244010
TX	DUVAL	SHILLING	1622244011
TX	POLK	INDIAN SPRINGS	1622244024
TX	RUSK	DUNCAN	1622244025
TX	PANOLA	MCCORMICK	1622244026
TX	WOOD	HAWKINS	1667020013
TX	KLEBERG	KING RANCH	1667020038
TX	JACK	WORSHAM-STEED	1687281001
TX	EASTLAND	HILL-LAKE	1687282001
TX	SAN JACINTO	MERCY GAS PLANT	1848221001
TX	CALHOUN	POINT COMFORT	1849951001
TX	ROBERTS	INDIAN CREEK	1909833001
TX	GREGG	LONGVIEW	1976560001
TX	SMITH	CHAPEL HILL	1976560003
TX	RUSK	PRICE	2358600001
TX	BRAZORIA	OLD OCEAN	2372741002
.,.			

TX	EASTLAND	NORWOOD PLANT	2455450002
TX	HENDERSON	FAIRWAY	2489554001
TX	MARTIN	SALE RANCH	2601101001
TX	HOWARD	EAST VEALMOOR	2601101004
TX	COKE	JAMESON	2601101007
TX	UPTON	BENEDUM II	2601104001
TX	EASTLAND	SHACKELFORD	2601105002
TX	IRION	IRION	2601105007
TX	MONTAGUE	BOWIE	2601105010
TX	CRANE	NELEH	2601105011
TX	DUVAL	CONCHO	2601105013
TX	CALDWELL	LULING	2601105022
TX	GARZA	CEDAR HILL	2601105023
TX	GALVESTON	TEXAS CITY	283905A001
TX	SCURRY	SNYDER	283905D002
TX	PECOS	YATES RR8	283905D006
TX	PANOLA	EAST TEXAS GAS PLANT	3226772001
TX	CARSON	GREY BADGER	3399540001
TX	EASTLAND	GRIMSHAW	3721420003
TX	CROCKETT	OZONA	3782101002
TX	VAN ZANDT	AVENTURA RANCH	3806970001
TX	MONTAGUE	KRIPPLE KREEK GAS PLANT	3870492001
TX	FISHER	HAMLIN	3887771003
TX	OCHILTREE	SPEARMAN	3887771005
TX	HARRISON	CROSSROADS	3887772001
TX	MOORE	FAIN	3987880002
TX	CHEROKEE	NECHES FIELD PLANT	4066630001
TX	EASTLAND	RANGER	4164820001
TX	PECOS	WAHA	4209061001
TX	HENDERSON	EUSTACE	4209061003
TX	GRAYSON	SHERMAN 234	4517026001
TX	HEMPHILL	ANTELOPE HILLS GAS PLANT	4684283003
TX	WHEELER	KELTON	4684284002
TX	MONTGOMERY	CONROE	4685151001
TX	SAN PATRICIO	GREGORY	4685151002
TX	WINKLER	KEYSTONE	4702161001
TX TX	PECOS UPTON	COYANOSA TIPPETT	4702161002 4702161004
TX	CONCHO	AGARITTA	4788570001
TX	STERLING	STERLING	4916171001
TX	CRANE	SAND HILLS PLANT	4916171003
TX	WISE	CHICO	4916171006
TX	STEPHENS	SHACKELFORD 170	4916171012
TX	IRION	MERTZON	4916171017
TX	SMITH	TYLER GAS PROCESSING PLANT	5151950001
TX	WISE	SWEETWATER CREEK	5151950002
TX	HEMPHILL	HEMPHILL	5171953003
TX	SMITH	SHAMBURGER	5205950003
TX	WICHITA	ELECTRA	5278570001
TX	JACK	MARKLEY	5289550001
TX	HARRISON	WASKOM	5341360001
TX	MATAGORDA	MARKHAM PROCESSING PLANT	5471316007
TX	MADISON	OSR-HALLIDAY	5533660001
UT	UINTAH	CHIPETA	0179556001
UT	DUCHESNE	BERRY PLANT	0490560001
UT	DUCHESNE	ALTAMONT	073275E013

UT	SUMMIT	PINEVIEW	0992650003
UT	GRAND	CISCO DOME	1578901001
UT	GRAND	HARLEY DOME	1616074003
UT	DUCHESNE	MONUMENT BUTTE GAS PLANT	3625751001
UT	DUCHESNE	PLEASANT VALLEY	3625751002
UT	GRAND	LISBON 28	3996610002
UT	UINTAH	RED WASH	4111820001
UT	CARBON	PRICE DEW POINT	4111821001
UT	DAGGETT	KASTLER DEW POINT PLANT	4111821003
UT	CARBON	RAPTOR	4111821004
UT	CARBON	PRICE CHILLER	4111821005
UT	SAN JUAN	ANETH	4230761001
WV	LOGAN	HOLDEN	0957680002
WV	MINGO	KERMIT	0957680003
WV	LOGAN	SMOKEHOUSE	0957681002
WV	WETZEL	HASTINGS BY-PRODUCTS PLANT	1426461002
WV	LEWIS	COPLEY RUN	1426461004
WV	POCAHONTAS	WEST UNION	1426461008
WV	PUTNAM	HURRICANE	2498130001
WV	KANAWHA	COBB	3226770001
WV	WAYNE	KENOVA NGL EXTRA	3226770001
WY		CARTER CREEK	
WY	UINTA		004900A009
WY	WESTON CAMPBELL	NEWCASTLE HILIGHT COMPLEX	0365000009
WY	SWEETWATER	PATRICK DRAW	0365000019
	SWEETWATER	GRANGER	0365000047
WY			0365001002
WY WY	PARK SWEETWATER	BBFU WAMSUTTER	0436390001 062595C010
WY	CARBON	RAWLINS STATION	073275F003
WY	PARK	LITTLE BUFFALO BASIN	0992650004
WY	WASHAKIE	WORLAND	1379050001
WY	FREMONT	BEAVER CREEK	1379052007
WY	FREMONT	PHOSPHORIA	1379052008
WY	FREMONT	PAVILLION PLANT	1609562008
WY	PARK	ELK BASIN	1609681001
WY	LINCOLN	PIONEER CRYOGENIC	1622244019
WY	PARK	SILVERTIP	1793680001
WY	LARAMIE	SILO	1859440001
WY	WASHAKIE	WORLAND	2372550002
WY	NATRONA	CASPER	2839053003
WY	CONVERSE	DOUGLAS	2839053005
WY	NATRONA	AUSTIN CREEK	3006641001
WY	PARK	OREGON BASIN	3237740001
WY	SWEETWATER	BAIROIL	3356430004
WY	CONVERSE	SAGE CREEK	3356430006
WY	UINTA	ANSCHUTZ RANCH EAST UNIT	3356430007
WY	UINTA	PAINTER COMPLEX	3356430012
WY	SWEETWATER	KANDA DEW POINT	4111821006
WY	SWEETWATER	BLACKSFORK	4111823003
WY	SWEETWATER	VERMILLION EMICRANIT TRAIL	4111823004
WY	SWEETWATER	EMIGRANT TRAIL	4111823005
WY	PARK	YU BENCH	4410550002
WY	SWEETWATER	ECHO SPRINGS	5471316001
WY	LINCOLN	OPAL CAE	5471316005
WY	PARK	SUGARLOAF	5501900001