
FILE FOLDER

DESCRIPTION ON TAB:

	AIWW
	Closure
Į	Outside/inside of actual folder did not contain hand written information
	Outside/inside of actual folder did contain hand written information *Scanned as next image

Confidential Records Management, Inc. New Bern, NC 1-888-622-4425 9/08





UNITED STATES MARINE CORPS MARINE CORPS BASE CAMP LEJEUNE, NORTH CAROLINA 28542

IN REPLY REFER TO

TRNG/JRM/irh 11000 12 March 1984

MEMORANDUM

From: Assistant Chief of Staff, Training


To: Staff Judge Advocate

Subj: Intracoastal Waterway

Encl: (1) Range Control Officer ltr TFAC/KWZ/irh over 11000 of 6 Mar 84; same subj

1. The enclosure was drafted as the result of a conversation between the Commanding General and the Range Control Officer. It proposes a meeting for guidance on several issues.

J. R. MCFLROY, JR.





UNITED STATES MARINE CORPS MARINE CORPS BASE CAMP LEJEUNE, NORTH CAROLINA 28542

IN REPLY REFER TO

TFAC/KWZ/irh 11000 6 March 1984

From: Range Control Officer
To: Chief of Legal Affairs

Subj: Intracoastal Waterway

Ref: (a) United States Coast Pilot, Vol 4 \$204.56

(b) 41160 Federal Register/Vol 48, No. 179 dtd Wednesday, September 14, 1983/Rules and Regulation

(c) AR 385-63/MCO P3570.1A

(d) BO 11102.1J

Encl: (1) Camp Lejeune Special Map, Approaches to New River, Stock Number V-742, SCELEJEUNE, 5th ed, September 25, 1976 (Showing the N-1 Impact Area (Browns Island Target and Bombing Area BT-3))

- 1. According to reference (a), the Commanding General, Marine Corps Base, Camp Lejeune is the enforcing agency for the regulations described.
- 2. Reference (b) amends the area described in reference (a). See the enclosure.
- 3. Reference (c) governs the rules and regulation on live firing ranges.
- 4. Reference (d) is the SOP for range regulations.
- 5. The following questions arise that needs your attention.

A. Arresting Authorities


Who are the Commanding General's representatives? Do these representatives have to be in writing and school trained? What authority do they actually have? Can they detain or apprehend civilians? Do they or should they have the ability to use deadly force?

B. Violation of Regulation

Once someone is detained, what are they charged with? What is the maximum fine or penalty if found guilty? What is normally given? What is the proper procedure?


C. Liabilities


If someone is injured in these restricted areas, what is the Commanding General's and the Marine Corps' responsibility? How aggressive can the enforcement program be to keep unauthorized personnel out?



Subj: Intracoastal Waterway

6. It is requested that you assign someone to meet with this office to discuss these questions and any others that will arise. Point of contact this command is LTCOL Zitz or LT Curry, extension 5803/3065.







UNITED 2 ... PRINE CORPS

CORPS BASE

CAMP LEJEUNE, NORTH CAROLINA 28542

IN REPLY RETER TO

TRNG/JRM/irh 11000 12 March 1984

MEMORANDUM

From: Assistant Chief of Staff, Training


To: Staff Judge Advocate

Subj: Intracoastal Waterway

Encl: (1) Range Control Officer ltr TFAC/KWZ/irh over 11000 of 6 Mar 84; same subj

1. The enclosure was drafted as the result of a conversation between the Commanding General and the Range Control Officer. It proposes a meeting for quidance on several issues.

J. R. MCELROY, JR.





TFAC/KWZ/irh

11000

6 March 1984

From: Range Control Officer
To: Chief of Legal Affairs

Subj: Intracoastal Waterway

Ref: (a) United States Coast Pilot, Vol 4 \$204.56

(b) 41160 Federal Register/Vol 48, No. 179 dtd Wednesday, September 14, 1983/Rules and Regulation

(c) AR 385-63/MCO P3570.1A

(d) BO 11102.1J

Encl: (1) Camp Lejeune Special Map, Approaches to New River, Stock Number V-742, SCELEJEUNE, 5th ed, September 25, 1976 (Showing the N-1 Impact Area (Browns Island Target and Bombing Area BT-3))

- 1. According to reference (a), the Commanding General, Marine Corps Base, Camp Lejeune is the enforcing agency for the regulations described.
- 2. Reference (b) amends the area described in reference (a). See the enclosure.
- 3. Reference (c) governs the rules and regulation on live firing ranges.
- 4. Reference (d) is the SOP for range regulations.
- 5. The following questions arise that needs your attention.

A. Arresting Authorities


Who are the Commanding General's representatives? Do these representatives have to be in writing and school trained? What authority do they actually have? Can they detain or apprehend civilians? Do they or should they have the ability to use deadly force?

B. Violation of Regulation

Once someone is detained, what are they charged with? What is the maximum fine or penalty if found guilty? What is normally given? What is the proper procedure?

C. Liabilities


If someone is injured in these restricted areas, what is the Commanding General's and the Marine Corps' responsibility? How aggressive can the enforcement program be to keep unauthorized personnel out?




Subj: Intracoastal Waterway

6. It is requested that you assign someone to meet with this office to discuss these questions and any others that will arise. Point of contact this command is LTCOL Zitz or LT Curry, extension 5803/3065.

2







UNITED STATES MARINE CORPS MARINE CORPS BASE CAMP LEJEUNE, NORTH CAROLINA 28542

IN REPLY REFER TO

TFAC/KWZ/irh 11000 6 March 1984

OMPS of WARDENS

TRESPASSING ON

US GWIT PROPERTY:

BOAT

From: Range Control Officer Chief of Legal Affairs To:

Intracoastal Waterway Sub.i:

Ref: (a) United States Coast Pilot, Vol 4 \$204.56

> (b) 41160 Federal Register/Vol 48. No. 179 dtd Wednesday, September 14. 1983/Rules and Regulation

(c) AR 385-63/MCO P3570.1A

(d) BO 11102.1J

(1) Camp Lejeune Special Map, Approaches to New River, Stock Number V-742, SCELEJEUNE, 5th ed; September 25, 1976 (Showing the N-1 Impact Area (Browns Island Target and Bombing Area BT-3))

1. According to reference (a), the Commanding General, Marine Corps Base, Camp Lejeune is the enforcing agency for the regulations described.

- Reference (b) amends the area described in reference (a). See the enclosure.
- Reference (c) governs the rules and regulation on live firing ranges.
- Reference (d) is the SOP for range regulations.

The following questions arise that needs your attention.

CG statul: A. Arresting Authorities

Who are the Commanding General's representatives? Do these representatives have to be in writing and school trained? What authority do they actually have? Can they detain or apprehend civilians? Do they or should they have the ability to use deadly force?

Violation of Regulation

YES, ESPECIALLY W/ THE LOCAL GOBS.

W/MAGUSTRATE'S Once someone is detained, what are they charged with? What is the neces maximum fine or penalty if found guilty? What is normally given? What is the proper procedure? 6 WOS 14,200 en HAVE NEVER GIVEN HIOR SO

C. Liabilities

FAILURE TO If someone is injured in these restricted areas, what is the Commanding General's and the Marine Corps' responsibility? How aggressive can the enforcement program be to keep unauthorized personnel out?

PERSON VIOLATES OF NOT


MP TICKET

MIL:

UCMJ

INDIV.

CG SAYS GO AFTER EM. MAS FULL LIABILITY






Subj: Intracoastal Waterway

6. It is requested that you assign someone to meet with this office to discuss these questions and any others that will arise. Point of contact this command is LTCOL Zitz or LT Curry, extension 5803/3065.

2



U. S. ARMY ENGINEER DISTRICT, WILMINGTON
CORPS OF ENGINEERS
308 CUSTOMHOUSE
WILMINGTON, NORTH CAROLINA

SAWOP

20 August 1959

PUBLIC NOTICE


The Commanding General, Marine Corps Base, Camp Lejeune, North Carolina, has made application for revision of Danger Zone Regulations affecting navigable waters endangered by military artillery and bombing operations in the vicinity of Onslow Beach, Camp Lejeune, North Carolina.

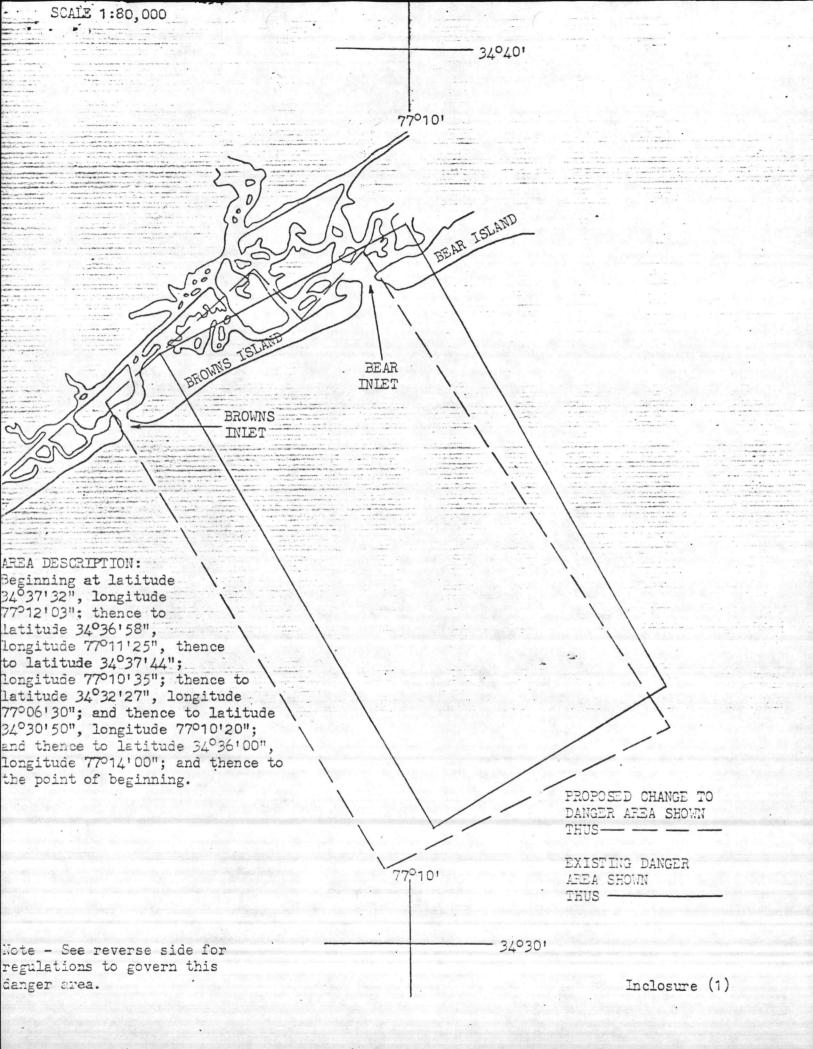
Attached hereto are maps showing areas of danger zones together with regulations which are proposed to govern navigation within these areas. It is to be noted that inclosures 1 and 2 are proposed revisions to existing danger zone areas. Inclosure 3 is proposed to establish a new danger zone area in an area where highly sensitive, unexploded projectiles are a serious hazard to life and property.


Please advise me if you have any objections to these proposed changes in Danger Zone Regulations or if you know of any person, firm, or association that may be opposed to this action. Objections will be received at this office until 21 September 1959.

3 Incls
Maps w/regulations

H. C. ROWLAND, JR.
Colonel, Corps of Engineers
District Engineer








NORTH CAROLINA - Pamlico Sound, Bogue Sound, and adjacent waters - Danger area for Marine Corps operations amended as follows:

- (c) TARGET AND BOMBING AREA IN ATLANTIC OCEAN IN VICINITY OF BEAR INLET (1) The following described area will be used as a target and bombing area by Naval Aircraft: Beginning at latitude 34°37'32", longitude 77°12'03"; thence to latitude 34°36'58", longitude 77°11'25", thence to latitude 34°37'44"; longitude 77°10'35"; thence to latitude 34°32'27", longitude 77°06'30"; and thence to latitude 34°30'50", longitude 77°10'20"; and thence to latitude 34°36'00", longitude 77°14'00"; and thence to the point of beginning.
 - (2) THE REGULATIONS No person is allowed to fish nor are any boats, except boats attached to and operated by the United States Government bases in the vicinity, allowed to operate in the Target and Bombing Area as described above.
 - (3) ENFORCING AGENCY The regulations in this section shall be enforced by the Commander, Marine Corps Air Base, Cherry Point, North Carolina, or his authorized representatives.



DRAWN FROM MAP AMS EDITION 1 SHEET NI 18-4 SERIES V501 SCALE 1:250,000

AREA DESCRIPTION: The waters of the Atlantic Ocean within a sector bounded on the north by a line bearing 105° from latitude 34°37'25", longitude 77°10'35"; on the east and south by the arc of a circle having a radius of 25,000 yards centered at latitude 34°34'15", longitude 77°16'10"; on the west by a line bearing 205° from latitude 34°32'37", longitude 77°18'34", and on the northwest by the shore.

NOTE: All bearings in this section are referred to True Meridian.

NEW RIVER

ection eridian.

BEAR INLET

BROWNS INLET

ONSLOW (HURST) BEACH


BOGUE

340151


Note - See reverse side for regulations to govern this danger area.

PROPOSED CHANGE TO DANGER AREA SHOWN THUS — — —

EXISTING DANGER AREA SHOWN THUS



- The regulations. (1) Sailing vessels and any watercraft having a speed of less than 5 knots shall keep clear of the closed sector at all times after notice of firing therein has been given. Vessels propelled by mechanical power at a speed greater than 5 knots may enter the sector without restriction except when the firing signals are being displayed. When these signals are displayed, vessels shall clear the closed sector immediately and no vessels shall enter such sector until the signals indicate that firing has ceased.
- (2) Firing will take place both day and night at irregular periods throughout the year. Insofar as training requirements will permit, underwater explosions will be restricted in the Atlantic Ocean sector during the periods May 1 to June 5, inclusive, and November 22 to December 15, inclusive.
- (3) Two days in advance of the day when firing in the sector is scheduled to begin, the enforcing agency will warn the public of the contemplated firing through the public press and the United States Coast Guard and the Cape Fear Pilots Association at Southport and the Pilots Association at Morehead City, North Carolina.
- (h) Towers at least 50 feet in height will be erected near the shore at the northeast and southwest limits of the Atlantic Ocean sector. On days when firing is to take place a red flag will be displayed on each of the towers marking the sector to be closed. These flags will be displayed by 8:00 a.m., and will be removed when firing ceases for the day. Suitable range markers will be erected indicating the bearings of the north and west limits of the Atlantic Ocean sector.
- (5) During the night firing red lights will be displayed on the towers and searchlights will be employed as barrier lights to enable safety observers to detect vessels which may attempt to enter the danger zone.
- (6) The regulations in this section shall be enforced by the Commanding General, Marine Corps Base, Camp Lejeune, North Carolina, and such agencies as he may designate.

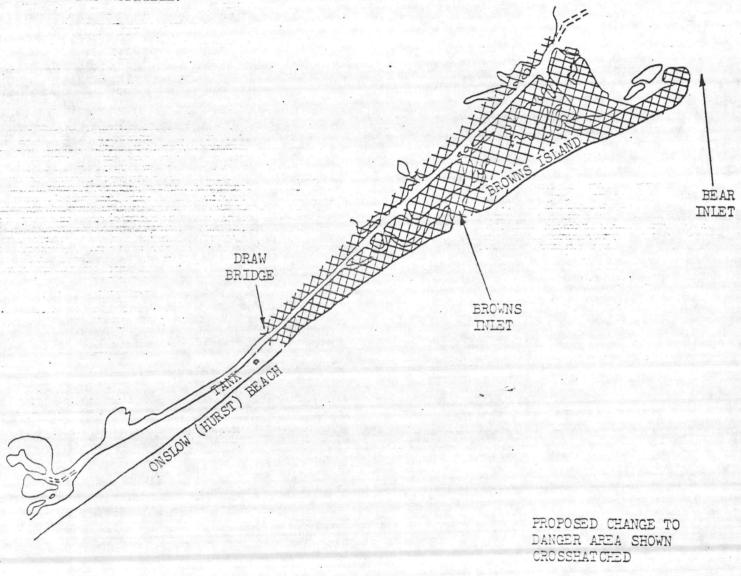


34°40'

AREA DESCRIPTION: The sector of the Atlantic coast, to include all inlets, streams, bays, and water, marshes, islands, banks, and shores therein contained, bounded on the north by Bear Creek, on the East and South by the Atlantic Ocean to the meridian 77°16'20"; thence by this meridian to latitude 34°34'31"; and thence by a line bearing 44° from this point until the line intersects Bear Creek.


770101

NOTE: All bearings in this section are referred to True Meridian.



77°201

34°301




ATLANTIC COAST SECTOR (Impact and danger area for aircraft bombing and cannon fires)

THE AREA. The sector of the Atlantic Coast, to include all inlets, streams, bays, and water, marshes, islands, banks, and shores therein contained, bounded on the North by Bear Creek, on the East and South by the Atlantic Ocean, to the meridian 77°16'20"; thence by this meridian to latitude 34°34'31"; and thence by a line bearing 44° from this point until the line intersects Bear Creek.

(NOTE: All bearings in this section are referred to true meridian)

THE REGULATIONS. (1) The waters included in the above areas shall be closed to navigation at all times except for through traffic proceeding along the Intracoastal Waterway or for vessels having specific authority from the Commanding General, Marine Corps Base, Camp Lejeune, North Carolina.

- (2) No vessel shall attempt to anchor or land in this area due to the presence of duds and unexploded ordnance.
- (3) The regulations in this section shall be enforced by the Commanding General, Marine Corps Base, Camp Lejeune, North Carolina, or his authorized representatives.



Public Notice dtd 20Aug59 re application by Commanding General, Marine Corps Base, Camp Lejeuns, N. C. for revision of Danger Zone Regulations affecting navigable waters endangered by military artillery and bombing operations in the vicinity of Onslow Beach, Camp Lejeune, North Carolina.

LIST TO RECEIVE ALL PUBLIC NOTICES RE PERMITS

WASHINGTON, D. C.

Sen. Sam J. Ervin, Jr., Senate Office Building, Washington 25, D. C. Sen. B. Everett Jordon, Senate Office Building, Washington 25, D. C. Asst. Chief of Engrs for Civil Wks, Dept of the Army, ATTN: Oprs Div, Misc Civil Wks Washington News Service, 1604 K. Street, NW
The American Waterway Operators, Inc., Suite 502, 1025 Conn. Ave., NW, Wash 6, D. C. Association of American Railroads, Transportation Bldg., Wash 6, D. C. (2)
Hydrographer, Hydrographic Office, Dept of the Navy.

RALEIGH, N. C.

Honorable Luther H. Hodges, Governor of the State of North Carolina

N. C. State Ports Authority (2)

N. C. Wildlife Resources Commission

N. C. Department of Conservation & Development

News and Observer

N. C. State Highway Commission

U. S. Dept of the Interior, Bureau of Sport Fisheries & Wildlife, Branch of River Basin Studies, 2404 Hillsboro Street

Dept of Administration Division, N. C. Department of Justice

Director, N. C. Dept of Water Resources, PO Box 9392

NORFOLK, VIRGINIA

Chief Engineer, Norfolk Southern Railway Company
Esso Std Oil Co of New Jersey, Supply & Transportation Dept, 8201 Hampton Blvd, Nfk 8
Texas Company, Marine Dept., PO Box 5116, South Norfolk, Va
Southern Transportation Company, 8400 Larrymore Avenue
Norfolk, Baltimore & Carolina Line, 937 East Water Street
Dept of Commerce, US Coast & Geodetic Survey, SE Dist Hos, 102 W Olney Rd, Nfk 10
Commander, Fifth U. S. Coast Guard District

JACKSONVILLE, FLA.


Logan Diving and Salvage, 309 Consolidated Euilding, Jacksonville 2, Fla. Gulf Atlantic Towing Corporation, PO Box 4908, Jacksonville 1, Fla.

WILMINGTON, N. C.

N. C. State Highway Commission (6)
Parmele-Harrelson Dredging Corp., 242 Princess Street

NEW YORK, N. Y.

Continental Grain Co., 220 Produce Exchange, NY 4, NY, - ATTN: Coordination Dept. CAPTAINS CLUB, Inc., 111 East 39th Street, NY 16, NY.



International Paper Compa., Southern Kraft Division, Georgetown, South Carolina. Outboard Boating Club of America, 307 North Michigan Avenue, Chicago, Illinois. C. G. Willis, Inc., PO Box 128, Paulsboro, N. J. - ATTN: Mr. Jack Hogan.

Mr. John B. Quinn, 518 Sharpe Building, Lincoln, Nebraska.

S. C. Loveland Co Inc., 151 South Front Street, Philadelphia 6, Pennsylvania.
T. B. Hutcheson, Chief Engr., Seaborad Air Line Railroad Co., 3600 West Broad St., Richmond. Virginia.

Ben Wattenberg, Editor, RIVERS & HARBORS Magazine, 80 Lincoln Avenue, Stamford, Comm. Division Engr, USA Engr Div, S. Atlantic, PO Box 1889, Atlanta, Ga., - ATTN: SADKO. Keystone Steel Wire Company, Peoria, Illinois.

District Engineer USA Engineer District, Wilmington, H. C. Steve Wall, USA Engr District, Wilmington, N. C. Commandant, V. S. Coast Oward Headquarters, Washington 25, P. C. Commander, Service Force, US Atlantic Fleet, Dept of the Army, Washington 25, D. C. Regional Director, Fish & Wildlife Service, Dept of the Interior, Atlanta, Georgia Director, Fish & Wildlife Service, Dept of the Interior, Weshington 25, D. C. Chief of Staff, USAF, Washington 25, D. C. (2) Commender, Third BS Army, Fort Motherson, Georgia Commandant, Fifth US Haval District, Morfolk 11, Virginia Federal Aviation Agency, Segion 2, PO Box 1689, Fort Worth 1, Texas Fisheries Commissioner, Biv of Commercial Fisheries, Morehead City, N. C. Board of Education, State of North Carolina, Raleigh, N. C. Commander, Merine Corps Air Base, Charry Point, R. C. (2) Wilmington Star-News, Wilmington, N. C. Carteret County News, Morehead City, N. C. State Port Pilot, Southport, N. C. Ronorable Graham A. Barden, House of Representatives, Washington 25, R. C. Honorable Graham A. Bertien, Representative in Congress, New Bern, R. C.

CAMP LEJEURS, N. C.

Commanding General, Marine Corps Base


Public Mas Officer, Marine Corps Base, ATTM: Mr. Sabella (2)

Base Bange Officer, Marine Corps Base, ATTM: Capt. Saith (2)

SMARSBORD, N. C.


Payor Postusaster Leary Stanley Bert Tolson John Littleton, dr. Fitzingh Littleton John he therington . J. C. Riggs Tyre Moore Hrs. Line Saith Assurath Headows Carl Hard E. L. Milliams W. R. Donnis Durns Moore Richard T. Riggs E. L. Milstead


Lealie E. Cuthrie Dexter Buith Dr. J. P. Corbett Harry Moore Jesse T. Hoore W. O. Moore M. R. Link Craig Lisk Charlie Baker M. T. Casper Ed Milstead Edward Hurst John S. Jones E. B. Rigge Henry A. Telson Mr. A. D. Empett, Dist Biologist, MI Wildlife Resources Commission



SNEADS FERRY, N. C. Postmaster Parlie Fulcher Joe Millis Willard J. Riggs Grover Fulcher E. J. Rhodes George K. Shepard Mart Fulcher B. F. Millis James W. Lewis H. U. Justice Alton Capps Dave Millis Bert Eden Owen Jenkins Cyrus Lewis Wilbur Shepard R. B. Lewis Clarence Phodes Odie Rhodes Id Lewis Harry Lewis Lonnie Everett Arthur Everatt J. W. H111 Ollie Marine J. T. Fulcher Buck Powell Will Analey

JACKSCHVILLE, N. C. rostmaster Mayor Chairman, Bd of Co. Coss, Onslow County G. Z. Manltsby Ramon H. Askew E. W. Summersill H. E. Day Secretary, Chamber of Commerce Pender V. Capps Agent, Standard 011 Company Agent, The Texas Company Deily News Mr. J. T. Greshem, Attorney at Law Mr. Carl Venters W. F. Justice, Clark of Court, Onslow Co.







UNITED STATES MARINE CORPS MARINE CORPS BASE CAMP LEJEUNE, NORTH CAROLINA 28542

SJA 3 JUL 1994

The Honorable John P. East United States Senate Washington, D. C. 20510


Dear Senator East:

This letter is in response to your June 27, 1984 inquiry concerning proposed law enforcement jurisdiction on the New River.

Because of his continuing concern for the security of this installation and the relative ease with which unauthorized persons might enter or depart portions of this Base from the New River, my predecessor in command asked the District Engineer, U.S. Army Corps of Engineers, at Wilmington, North Carolina to publish a navigation regulation for the waters of the New River adjacent to Marine Corps Base, Camp Lejeune, which would increase base security in waters of the New River contiguous to Marine Corps property. The statutory authority to implement such a regulation has been used to monitor boating traffic in navigable waters adjacent to other military installations throughout the country. The requested regulation will allow military personnel to prevent unauthorized persons from using the river in order to enter or depart Marine Corps property without permission between the hours of sunrise and sunset. The public's commercial and recreational uses of the river, as presently exercised, will not be significantly affected or limited.

The navigation regulation requested for the New River may not be implemented by the Army Corps of Engineers without the public first having had an opportunity to comment on it. At the same time that a formal notice is published in the Federal Register, the District Engineer will request public comment through the local media.

The navigation regulation which I am seeking should not be confused with an existing artillery and bombing danger zone regulation, published by the Army Corps of Engineers, which has been in effect both on the Intracoastal Waterway and the New River for many years, and which permits the Marine Corps to close the waterway and the river to boating traffic for brief periods of time while live firing exercises are being conducted. Neither the Intracoastal Waterway nor the New River may be closed without prior public notice, and every precaution is taken to ensure the safety of boaters who enter the danger zone. The Intracoastal Waterway is closed frequently, but recent training requirements at Camp Lejeune have made it unnecessary to close the New River to boating traffic. The purpose of the existing danger zone regulation is to protect members of the public from the dangers inherent to live firing exercises. Persons who knowingly enter the danger zone during a live firing exercise may be detained by military personnel and subsequently prosecuted in the United States District Court. Because of repeated violations of the danger zone regulation and changing training requirements, military personnel are now making a greater effort to protect the public on the Intracoastal Waterway during live fire exercises, and it is anticipated future exercises may also require occasional, temporary closing of portions of the New River.




Earlier this year, reporters from a local newspaper staged a simulated terrorist attack on this installation. They admitted entering the Base in a motor vehicle, and one reporter entered the quarters of the Commanding General of the Second Marine Division from the river after representing her boat had broken down in the water off Paradise Point. This episode, when considered in the broader context of current world-wide terrorist activities, points up the need to provide security for public property, Marines and their dependents, and civilian employees and visitors at this Base.

I agree with your description of the New River as an important commercial and recreational resource for the citizens of Onslow County. The proposed regulation has been narrowly drafted to prevent interference with the use and enjoyment of that resource. Military personnel, for example, will not actively patrol the river to enforce the regulation, which will apply within 500 feet from the shoreline only during hours of darkness when there is relatively little use of the river. Additionally, military law enforcement personnel will not be called upon to make a subjective determination that a person has entered the restricted area with an intent to trespass on Marine Corps property. Only two circumstances will warrant a nighttime detention or investigation. The first will be when persons are observed actually entering or departing Marine Corps property through the restricted area by vessel. The second will be when vessels are actually observed operating in the restricted area without showing the Coast Guard-required lights, or which are showing their lights but are not hunting, fishing, shell fishing, crabbing or simply proceeding through the area. The individual observing and reporting the trespassers will maintain visual contact with them until a patrol craft can arrive from its dock to investigate. Consequently, enforcement of the requested navigation regulation under either of these circumstances should not have a measurable impact on commercial or recreational activities in the New River.

With respect to access to the navigable creeks that feed into the New River, the requested regulation will not have the effect of closing them to boaters, hunters or fishermen of any type, even in those places where the width of the creek is such that a vessel is necessarily within 500 feet of a shore or a dock. Because the requested regulation does not contain a general prohibition against entry into the 500 foot zone, properly lighted vessels which are either proceeding through the restriced area or are engaged in legitimate commercial or recreational activities that are not observed discharging or picking up passengers on Marine Corps property will continue to have the freedom to navigate both the creeks flowing through Marine Corps property to the New River and the New River itself.

I wish to emphasize the navigation regulation now being requested for the New River, as opposed to the danger zone regulation already in effect, will not permit the closing of the New River and should have no discernible impact on boaters, hunters, or fishermen of any type. Its primary purpose is to permit military law enforcement personnel to detain on the river those persons who use the river to enter or depart Marine Corps property unlawfully. Prior to requesting this regulation, representatives of this command met with representives of the Onslow County Sheriff's Department to explain the purpose and the anticipated operation and effect of the regulation, but they did not seek informal concurrence from the Sheriff or from any other local elected official or potential user group.




I trust this letter answers your questions concerning the requested navigation regulation. Please be assured I will be pleased to respond to other questions you may have.


Sincerely,

L. H. BUEHL

Brigadier General, U.S. Marine Corps

Commanding





207. New River and tributaries at Marine Corps Base, Camp

Lejeune, NC, and Marine Corps Air Station (Helicopter), New

River, NC; restricted area.

(a) The Areas

- (1) That portion of the New River above Shell Point at latitude 34° 33' 12", longitude 77° 21' 3" to Pollocks Point at latitude 34° 34' 45", longitude 77° 23' 58" and east of the cleared channel;
- (2) The New River above Pollocks Point at latitude 34° 34' 45", longitude 77° 23' 58" to the cable area at 34° 44' 7", longitude 77° 25' 50" north of Jacks Point;
 - (3) Frenchs Creek east of longitude 77° 20' 20".
 - (4) Howard Bay, Mile Hammock Bay, Salliers Bay


(b) The Restrictions

(1) In the area described in paragraph (a)(1) - (4), no person in the water and no vessel, boat or watercraft shall approach or remain within 500 feet of the shore or any pier owned by the United States between the hours of sunset and sunrise, unless that person, vessel, boat or watercraft is showing all lights required by then current United States Coast Guard


en Hough
-110
-
114

regulations and is either underway between two points not within the 500 feet of the shore or any pier owned by the United States, or is actually engaged in the act of hunting, fishing, shell fishing or crabbing, or unless authorized by the Commanding General or otherwise excepted from the operation of this restriction.


- (2) Nothing in this regulation is to be construed to restrict or in any way or to interfere with the enforcement authority or activities of any other federal, state or local agency in the areas described in paragraph (a). Nor shall anything in this regulation be construed as giving any person permission to enter upon the confines of Marine Corps Base, Camp Lejeune, North—Carolina, or Marine Corps Air Station (Helicopter), New River, North Carolina, except that civilian persons may continue to use the beach areas known as "Ski Beach" on Northeast Creek and Town Point on the New River for recreational purposes between the hours of sunrise and sunset subject to such rules and regulations as may be prescribed by the Commanding General.
- (c) <u>Enforcing Agency</u>. The regulations of this section shall be enforced by the Commanding General, Marine Corps Base, Camp Lejeune, North Carolina, or his authorized representatives, in waters contiguous to the Base, and by the Commanding Officer, Marine Corps Air Station (Helicopter), New River in waters contiguous to the Air Station.











CHAR. IE WHITLEY SO DISTRICT, NORTH CAROLINA

> COMMITTEE ON AGRICULTURE



Congress of the United States House of Representatives

Washington. D.C. 20515

July 26, 1984

WASHINGTON OFFICE: **ROOM 404**

CANNON HOUSE OFFICE BUILDING 202-225-3415

DISTRICT OFFICE:

FEDERAL BUILDING **ROOM 306** GOLDSBORO, NORTH CAROLINA 27530 919-735-1844

Brigadier General L.H. Buehl Commanding General U.S. Marine Corps Camp Lejeune, North Carolina 28542

Dear General Buehl:

As indicated in my letter of June 22, information provided by you and General Fulham did much to clarify proposed changes in enforcement authority on New River.

Since that time, however, I have continued to receive both verbal and written expressions of concern form individuals, organizations and local officials about this proposal. In addition to this, I have now been advised that while opportunity for public comment will be provided for, that a public hearing may not be held as had earlier been indicated.


The questions that continue to be asked of me are, "What has changed? Why after all these years, has it now become necessary for this additional authority to be sought?" Based on information provided me, I must confess, I cannot answer these questions.

Knowing of your interest in maintaining a good community relationship and realizing your responsibility for Base security, it appears that it would serve a most useful purpose if a public meeting could be arranged. Such a meeting would give local residents an opportunity to be heard, as well as an opportunity for the Base Command to provide, to the public and to me, the rationale for the proposed changes. It would be my intention to be represented at such a meeting if it is arranged.

Your consideration of, and comments on this suggestion will be appreciated.

Sincerely,

Charles O. Whitley Member of Congress



Pandar/Dujollin/Lajauina

IB

Phosphate bill may be washed up, 6B

Marine commander presses for increased security

By Ray Belew Staff Writer

Gaining jurisdiction over the New River would give the Marine Corps the kind of security found at other military bases, Camp Lejcune's new commander says. That security, he said, has been "absent in the past."

Marine Corps control over the New Yor would have little effect to public's use of the waterway for fishing, boating and other forms of recreation, Brig. Gen. Louis H. Buehl III said Thursday in Wilmington.

"The purpose here is to announce a zone that all can see that will allow us to provide the kind of security . . . that has been absent in the past," Buehl said in a news conference in the office of Wilmington Mayor William Schwartz.

"This kind of security has been the ambient condition in almost every other base in North Carolina and for some reason or other we haven't gotten around to doing just this sort of thing" at Camp Lejeune, Buehl said.

Buehl, who took command of Camp Lejeune June 13, said he is still learning about security and opBrig. Gen. Louis H. Buehl III, who took command of Camp Lejeune June 13, said he is still learning about security and operations at the base.

erations at the base. He said he has "heard talk" about plans for a gate across the waterway, but wants to wait until he is fully informed before discussing it in detail.

The commandant said full infor-

mation can be obtained through the hearings required before the Marines can obtain jurisdiction over the New River from the Army Corps of Engineers. He added, "I will be glad to furnish a flying team of speakers — experts — on just that subject to anybody who wants to hear about it."

"Basically, we aren't going to do anything differently than we're doing right now," Buehl said. The jurisdiction will allow the Marines to establish a zone on the river where officials can investigate suspicious activities.

Buehl said little will be changed in security procedures for U.S. 17 and N.C. 172, the highways that run through the base.

"I am, as you are, a citizen of the United States and we are not a garrison state," he said. "There are ammo dumps on that base. It would be pretty foolish to allow free access to an ammo dump."

He said the Marines will provide the security that prudent citizens expect.


On another note, Buehl said recent approval of \$36 million worth of construction by the U.S. House of Representatives could provide a big economic boost to the region.

"Somebody is going to have to do the building," he said. "There are opportunities for anybody who wants to do business with DOD (Department of Defense)."

N.C. legislators say workload too heavy

D-Haywood, "It's not been the lave





HEADQUARTERS, MARINE CORPS BASE CAMP LEJEUNE, NORTH CAROLINA

Date___ 12 Oct 84

From: Chief of Staff

To: AC/S, Training

Subj: Closing the Inland Waterway during firing

1. The CG needs a brief prepared that could
be delivered to the local civil groups (e.g.
chamber of commerce) which explains what we're
planning to ask for to better close the
inland waterway during firming. It should
include a training aid that shows what the
physical equipment used will look like and
how it will function. Might ring the

SJA in on the preparation of the brief. Plan
on you, or one of your folks giving the
brief to the CE and thereafter to whoever
he wants to hear it.

R/F

Copy to:

SJA



HEADQUARTERS, MARINE CORPS BASE, CAMP LEJEUNE

Date: 9 Oct 84

POSITION PAPER

Staff Section: Assistant Chief of Staff, Training and Operations

Subj: ATLANTIC INTRACOASTAL WATERWAY (AIWW) TRAFFIC CONTROL

Ref: (a) U. S. Coast Pilot 4

- 1. PROBLEM: Interference to range operations on G-5, G-6, G-7 from boat traffic through the AIWW.
- 2. WHY REQUIRED: Opening the AIWW after every 60 minute closure is overly restrictive to training on ranges G-5, G-6, G-7. This is particularly counterproductive when Tanks, LVT's, or LAV's are trying to shoot on the move.

3. BACKGROUND:

a. Chapter 2 of the reference delegates the authority to close the AIWW during live firing to the CG, MCB.

- b. Currently, the AIWW is closed for one hour periods during firing. This allows boat traffic to transit the AIWW after no more than an hour wait. The average transit time is 20 minutes, 30 minutes for barges.
- c. The firing schedule, along with the requirement to wait for one hour, is published in weekly Firing Notices to Mariners by the base.
- d. Since refurbishment of the "G" ranges, utilization has continued to increase; thereby highlighting the disruptive nature of going into a "check fire" every hour for the AIWW.
- e. Most recently the following units have voiced concern over this disruption to training:
 - (1) 2d Tank Bn firing tables VI VIII
 - (2) 2d AAV Bn .50 cal
 - (3) 2d LAV Bn 25mm, .50 cal
 - (4) 2d MAW .50 cal
 - (5) 2d MarDiv .50 cal, Radio Controlled N Aerial Target (RCMAT)

Reconney

- Land - C. C. Land Ed.

POPERSON NO TURN DESCRIPTION

State and the second of the se

ers com sector races as well as

T Propulse Committee and the Committee of the Committee o

The state of the s

TO HOMEOUT YOU

in the state of th

The first and important and the second of the first of the second of the

o . O. The divine column. Who with all found ement typedelts or The hour, is emblished to we big fire a x close to beringer my bes

្រុក ក្រុមប្រឹក្សាតិក្រុមប្រឹក្សា ស្រុក ក្រុមប្រឹក្សាស្ថិតស្រុក ប្រធានប្រធានប្រធានប្រឹក្សា ប្រឹក្សា ប្រឹក្សា ប ស្រុក ស ស្រុក ស

and the second of the second of the second second second and second second second second second second second s The second s

137 - 137 - 137

and the second s

ing for a fire of the control of the

HEADQUARTERS, MARINE CORPS BASE, CAMP LEJEUNE

Date: 9 Oct 84

POSITION PAPER

Staff Section: Assistant Chief of Staff, Training and Operations

Subj: ATLANTIC INTRACOASTAL WATERWAY (AIWW) TRAFFIC CONTROL

Ref: (a) U. S. Coast Pilot 4

- 1. PROBLEM: Interference to range operations on G-5, G-6, G-7 from boat traffic through the AIWW.
- 2. WHY REQUIRED: Opening the AIWW after every 60 minute closure is overly restrictive to training on ranges G-5, G-6, G-7. This is particularly counterproductive when Tanks, LVT's, or LAV's are trying to shoot on the move.

3. BACKGROUND:

- a. Chapter 2 of the reference delegates the authority to close the AIWW during live firing to the CG, MCB.
- b. Currently, the AIWW is closed for one hour periods during firing. This allows boat traffic to transit the AIWW after no more than an hour wait. The average transit time is 20 minutes, 30 minutes for barges.
- c. The firing schedule, along with the requirement to wait for one hour, is published in weekly Firing Notices to Mariners by the base.
- d. Since refurbishment of the "G" ranges, utilization has continued to increase; thereby highlighting the disruptive nature of going into a "check fire" every hour for the AIWW.
- e. Most recently the following units have voiced concern over this disruption to training:
 - (1) 2d Tank Bn firing tables VI VIII
 - (2) 2d AAV Bn .50 cal
 - (3) 2d LAV Bn 25mm, .50 cal
 - (4) 2d MAW .50 cal
 - (5) 2d MarDiv .50 cal, Radio Controlled Miniature Aerial Target (RCMAT)

AMUSTINE COMP. THAT ESS OF SMITH HAVE PRESENTED TO

A SEC NOIPING

Septimination in the Court of Season, Tribally of Charles of California (President California) (President Californ

1. 2000 GRN: Caterdespendents of the control of the

profic of value of the act of the control of the co

by Currentity who says we have some one drawing the sole of all and sole of a segment of a segme

rosettanes theme is the claim that we have a construction and the construction of the construction as the

Commence of the commence of th

an man de como en la c La como en l

and the state of the second second

- POSITION OF OTHER AGENCIES: During a conversation with Mr. Charles Hollis, Chief, Regulatory Branch, U. S. Army Corps of Engineers, Wilmington, N.C., Mr. Hollis confirmed the legality and authority of the CG, MCB, CLNC to close the AIWW during live firing. He is aware of our routine closures and receives and processes our Notices to Mariners. Similarly, he is aware of our local policy of opening the AIWW each hour and does not think closure for two hour periods unreasonable nor overly restrictive to boating -- as long as we specify such in the Notice. Furthermore, Mr. Hollis believes four hour closures for Tank, LVt, LAV operations to be acceptable if the frequency is not more than "a few times a month." Additionally, the AIWW can be closed for the entire day (or night) for special operations such as channel clearing by EOD or major exercises (Solid Shield, MCCRES, etc.). Thirty day advance notice would be required. Finally, he assured me that nearly all military bases have the same problems with boaters entering safety danger zones, and that our procedures were sound and reasonable.
- 5. RECOMMENDED MCB POSITION: Increase routine closure of AIWW to two hours during .50 cal firing and four hours during main gun (Tank/LAV) shoots.
- 6. RATIONALE: Improved training efficiency and effectiveness, with minimal impact upon our civilian neighbors.
- 7. RECOMMENDED ACTION: Effective 1 November 1984:

SUR

- a. Routinely close the AIWW for two hour periods during scheduled .50 cal firing from G-5, G-6, or G-7.
- b. Close the AIWW for four hour periods during scheduled Tank, LVT, or LAV exercises involving main guns or mechanized live firing scenarios.
- c. Close the AIWW eight hours or more for special training exercises/events when scheduled at least 30 days in advance.
- d. Publicize the changes through local media and/or the Chamber of Commerce during October (in addition to the required Notices to Mariners).

J. A. SPEICHER

Commanding General's Decision

Approved Disapproved
7a
7b
7c
7d

A POTENTIAL OF COURTS OF THE C

a relation that I

A MANAGE OF THE BOOK OF THE PROPERTY OF THE PR

The second of the second of the profession of the second o removate but the first two coor to the Lawlet a dity of


Collins for the LAN out to the flag title A CONTRACTOR OF THE STREET OF pelilbergs making the sens that you was

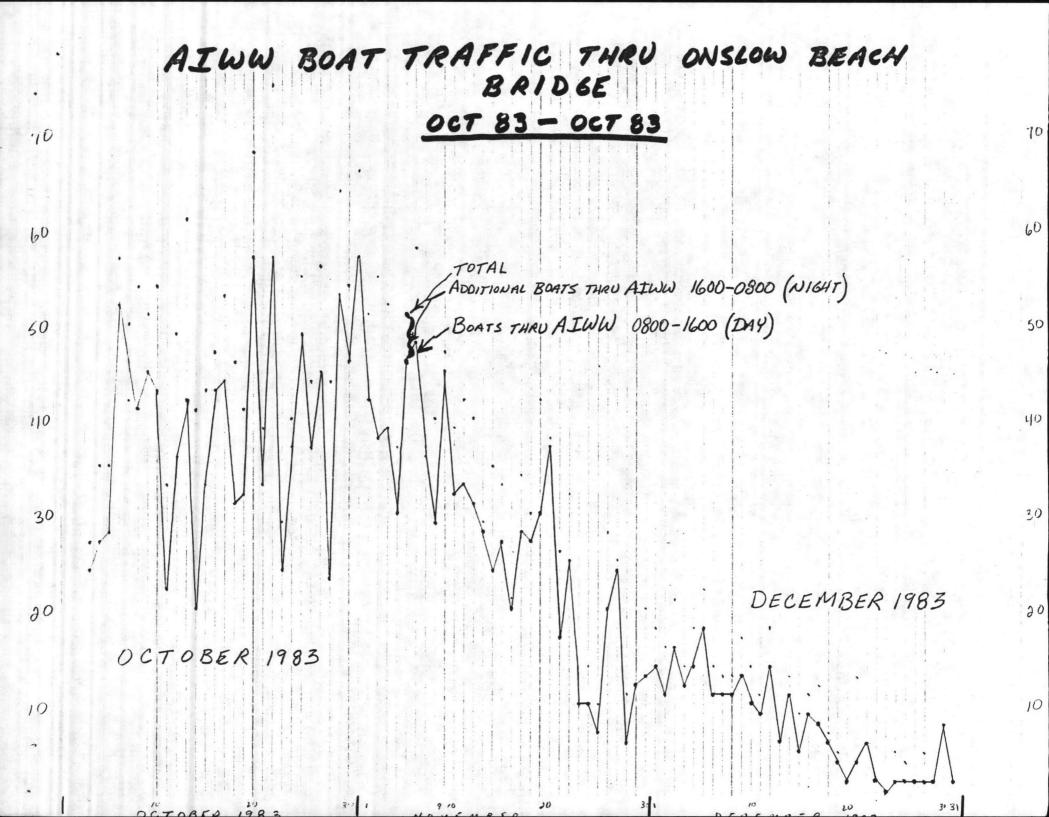
n de la Paris de la Compania de la C


MEMORANDUM FOR THE COMMANDING GENERAL

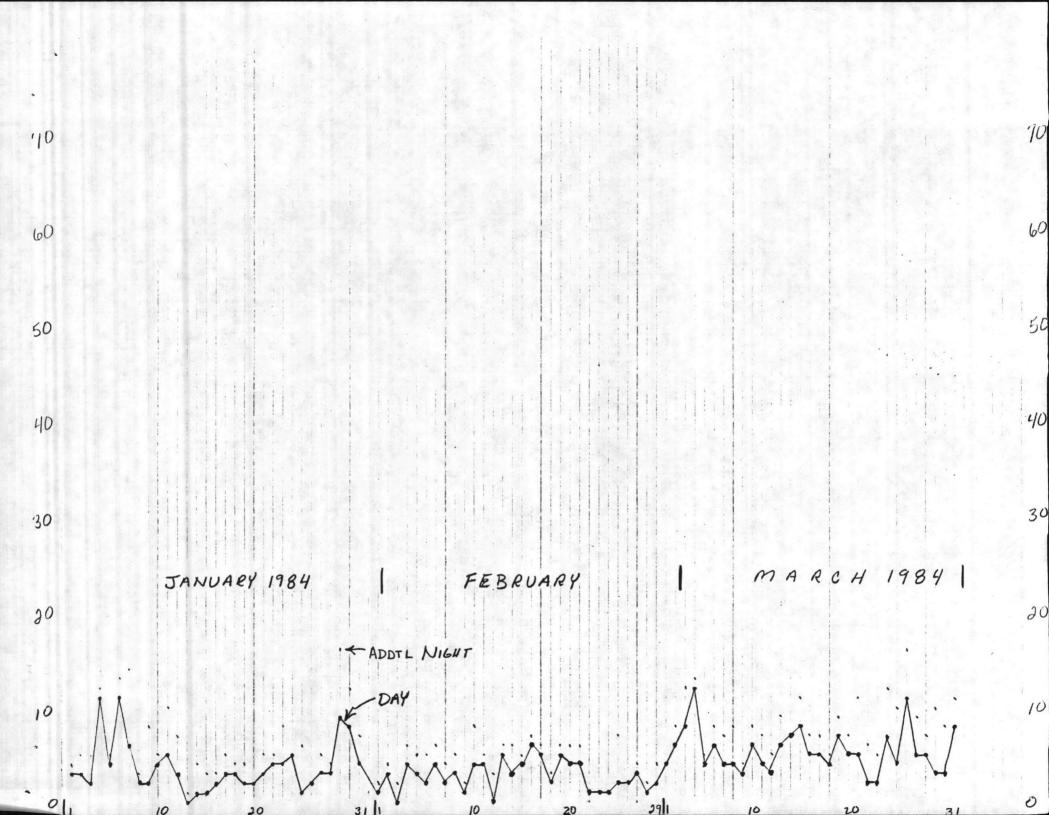
Subj: Atlantic Intracoastal Waterway (AIWW)


- During the oral briefing of the subject as proposed at Range Control, the CG asked that additional, historical staffing be completed. Specifically, contact with LtCol H. BOZARTH, USMC (retired) was suggested. This was accomplished.
- 2. Mr. BOZARTH vaguely remembers that the AIWW was infrequently closed for a "day's shooting." Sentries were utilized along the shoreline to try to stop boaters. As now, many disregarded these attempts to keep them safe. He agreed with the plans set forth in the subject Position Paper, and went on to suggest that the Base publish the appropriate Notices and implement the two or four hour closure. Finally, he concurred with the "barrier plan" and felt only the Corps of Engineers approval was necessary.
- 3. The graph at enclosure (1) portrays the last 12 months boat traffic through the AIWW at Onslow Beach Bridge. Available data can also show not only total boat count, but direction of travel, whether day (0600-1800) or night, number of tugs/barges, and day of the week throughout the year. Advance coordination with range users can avoid long closures during peak boat traffic periods.
- 4. Discussions with the past three RCO's and several RCDO's reveal that the ranges firing toward/over the AIWW in the recent past (approximately five years) were put into "check fire" each time a boat approached the SDZ. Due to low volume range use, this was not surfaced as a significant problem.
- 5. Since the AIWW "Barrier Plan" was first proposed in the early part of this year, we have had only 3 boaters disregard the MP Guard Boat and proceed through the channel. In each of these instances the boater was ticketed at the other end. These 3 cases occurred prior to this summer, and shortly after the PMO began providing an MP in the Guard Boat. Apparently, the "word" is out.
- 6. Based upon the above, recommend approval of the closure positions as initially presented; and elimination of the "Barrier Plan" initiative. (Position Paper and Action Brief attached).

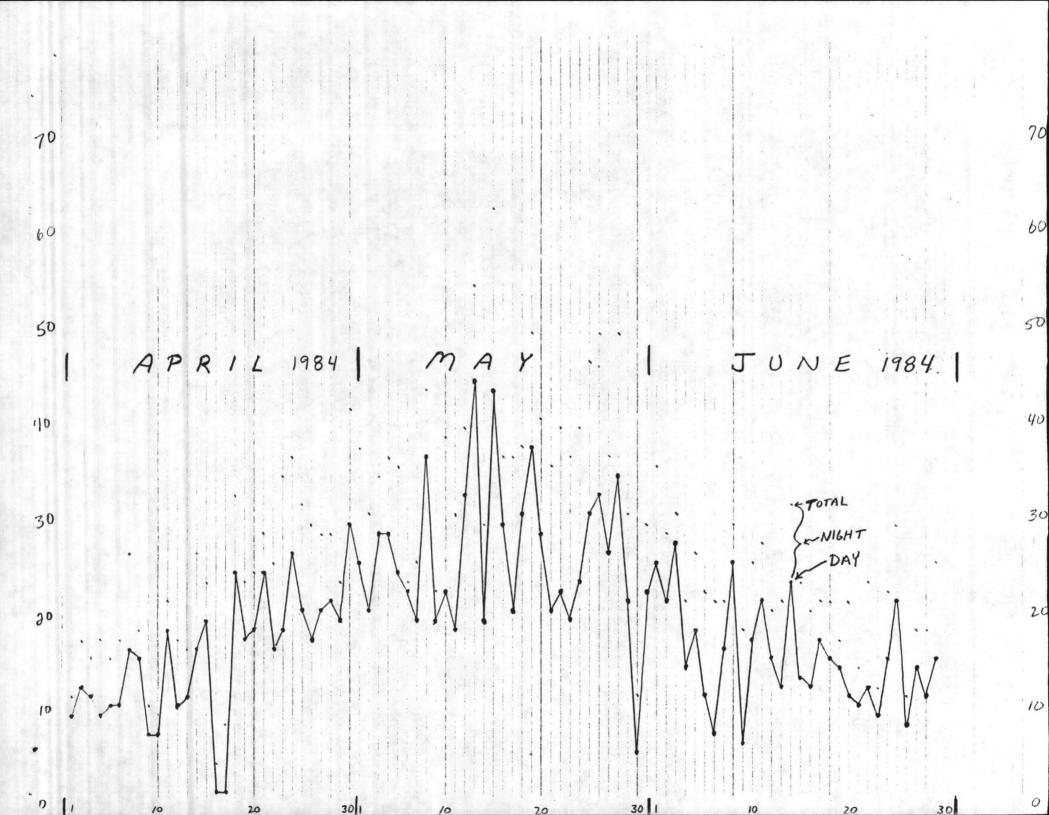


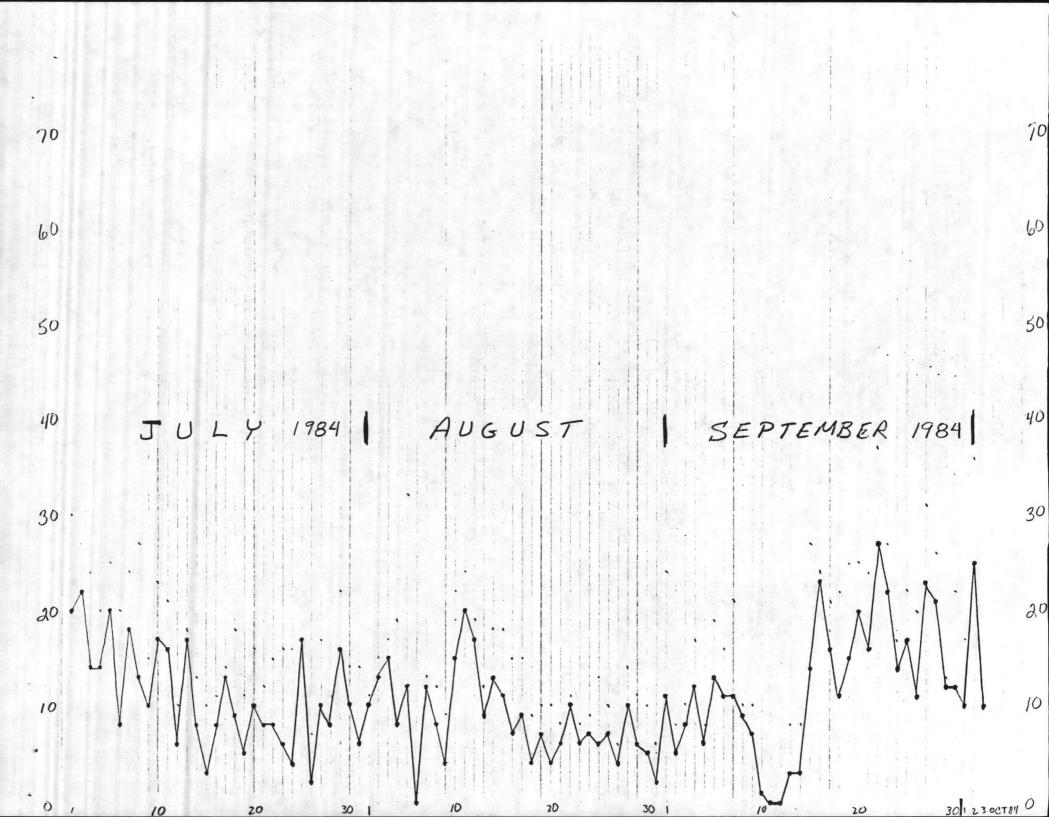















From: Commanding General, Marine Corps Base, Camp Lejeune To: District Engineer, U. S. Army Corps of Engineers, 308 Custom House, Wilmington, NC 28401

Subj: RESTRAINT DEVICE, INTRACOASTAL WATERWAY


Ref: (a) United States Coast Pilot (July 83) Para 204.56

Encl: (1) Bridge Location

(2) Schematic Diagram of Restraint Device

- 1. Several "live fire" ranges are located along our eastern seaboard. Collocated with them is a section of the Intracoastal Waterway. For safety purposes it is necessary to prohibit the passage of water traffic during the operation of these ranges. Historically, Range Control has positioned flags and small boats at either end of the waterway to insure the safety of boatmen. This method has proved inadequate as some boatmen have disregarded these precautions and continued down the waterway necessitating a rapidly ordered "CEASE FIRE." Often, the unit utilizing the range is forced to terminate training, or in the case of aircraft, to return to base with unexpended ordnance aboard and no training. These evolutions are extremely costly in terms of manpower hours, fuel burn, and most importantly, lost training.
- 2. The proposed solution is to set four utility poles in concrete. One utility pole will be set on each bank of the Intracoastal Waterway at two separate locations. (See enclosure (1)). A line with fluorescent floating devices will be used as a barrier by extending it from one utility pole to the other. Two buoys will be used to warn boats of the barrier area. The buoys will contain a flag stand, flashing lantern, and an anchor chain. Warning signs will also be placed prior to the barriers. These signs will be turned over to cancel the "Barrier Ahead" at the completion of the live fire. The aforementioned barrier will provide passive restraint and greatly enhance our capability to conduct realistic training and still ensure the safety of our neighbors and water travelers. (See enclosure (2)).
- 3. Point of contact at this command is Captain T. B. HOWARD, ext. 3065/2102.

R. L. PORMANEK Chief of Staff



1. Large map of area (small scale)
or shematic poster showing
AIWW and 2 setes.

The buoys / barriers.

1.12. should be about 3'x4' or
poster board size.


3. Briefing chart with info as shown on next sheet (lettering should be reachable from about 15'9. Standard

brifing chart paper should do. Lettering may be free hand (if neat + attractive) or machine lettered.

4. Need to see by Thursday 4 OCT 84

- will be avail. for addth quiolouse
or clarification as needed.

L'Holizale



STLANTIC INTRACOASTAC WATERWAY

DANGER ZONE REGULATIONS

The Area: Navigable waters between Bear beek and Onshow Beach Bridge - includes all inlets streams, bays, and waters

The Regulations: Vessels may proceed without stopping during nonmilitary use. Courtin required due to possibility of unexploded projectiles in the area of the AIWW. · Warnings of military use will be contained in weeply Notice

The Commanding General MCB, CLNC may restrict traffic in the AIWW or New River during military use, after proper advance

The Procedures: Advance Notices of firing times & areas made to:

* Mariners * Armen

* Coast Gd Sta. Swenstorn NC Base H. Macon NC

* Daily News, WIL MORNING STAR, \$. Local Radio (WIIZ, WENS, WINC) by JAAO

* US. Army DIST ENGINEER, WIL NC


* Local Military Units

· Small boats positioned at each end of AIWW for safety and periodic closure.

Range guards in towers to watch for entry into the clarger zone -- rober immediate clase

Helo visual sweep/charing
of danger zone before firing begins.

The Proposal: Pessive restraint line safety to boaters.





UNITED STATES MARINE CC MARINE CORPS BASE CAMP LEJEUNE, NORTH CAROLINA

Smend Jam its/ comment before I

From: Commanding General, Marine Corps Bas To: District Engineer, U. S. Army Corps Custom House, Wilmington, NC 28401

Subj: RESTRAINT DEVICE, INTRACOASTAL WATER

Ref: (a) United States Coast Pilot (July


Encl: (1) Bridge Location

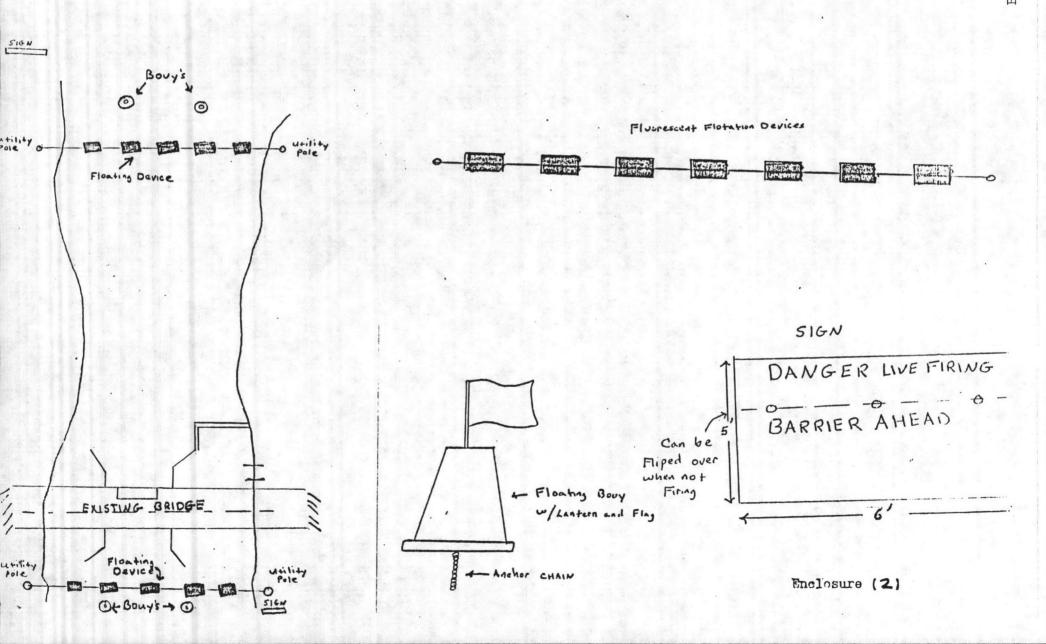
(2) Schematic Diagram of Restraint Levice

1. Several "live fire" ranges are located along our eastern seaboard. Collocated with them is a section of the Intracoastal Waterway. For safety purposes it is necessary to prohibit the passage of water traffic during the operation of these ranges. Historically, Range Control has positioned flags and small boats at either end of the waterway to insure the safety of boatmen. This method has proved inadequate as some boatmen have disregarded these precautions and continued down the waterway necessitating a rapidly ordered "CEASE FIRE." Often, the unit utilizing the range is forced to terminate training, or in the case of aircraft, to return to base with unexpended ordnance aboard and no training. These evolutions are extremely costly in terms of manpower hours, fuel burn, and most importantly, lost training.

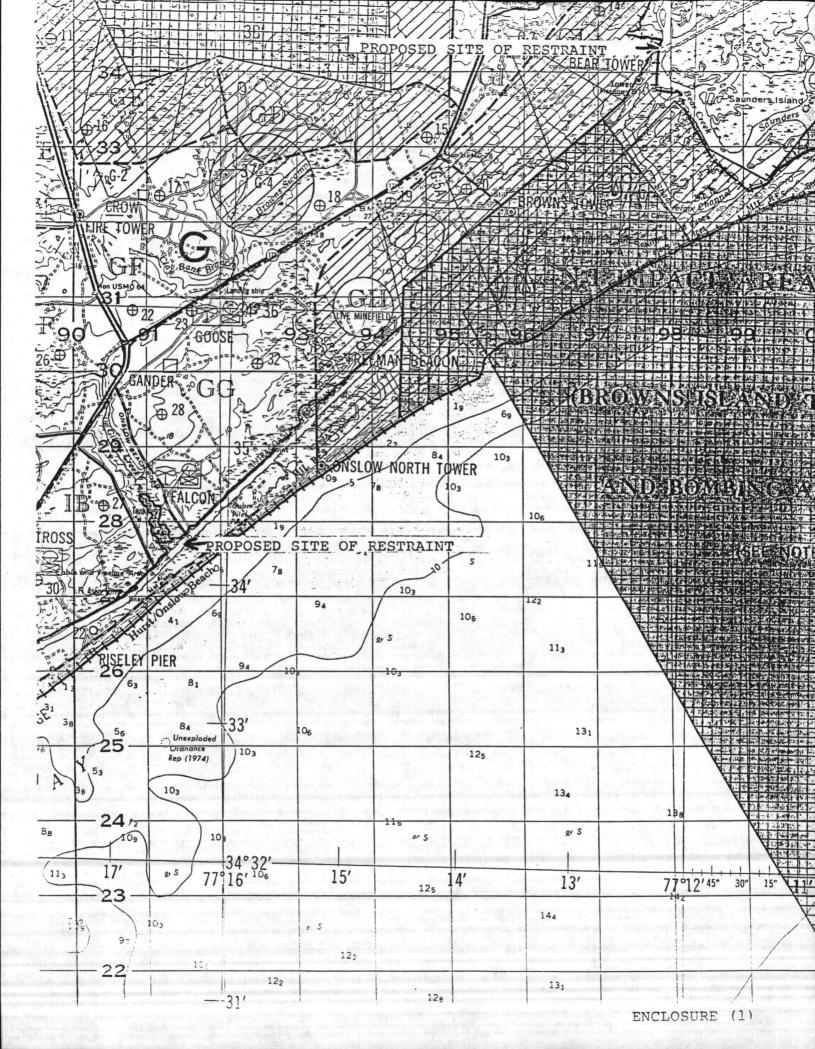
- 2. The proposed solution is to set four utility poles in concrete. One utility pole will be set on each bank of the Intracoastal Waterway at two separate locations. (See enclosure (1)). A line with fluorescent floating devices will be used as a barrier by extending it from one utility pole to the other. Two buoys will be used to warn boats of the barrier area. The buoys will contain a flag stand, flashing lantern, and an anchor chain. Warning signs will also be placed prior to the barriers. These signs will be turned over to cancel the "Barrier Ahead" at the completion of the live fire. The aforementioned barrier will provide passive restraint and greatly enhance our capability to conduct realistic training and still ensure the safety of our neighbors and water travelers. (See enclosure (2)).
- 3. Point of contact at this command is Captain T. B. HOWARD, ext. 3065/2102.

R. L. FORMANEK Chief of Staff






		113.00					
		183.41					
		119 1					
		118					
						132 3	
¢							
	A STATE OF THE PARTY OF						



Map and a distance of the second of the seco	



Marines' proposal to affect waterway

Special to The News and Observer


CAMP LEJEUNE — Marine officials are considering closing the section of the Intracoastal Waterway that runs through Camp Lejeune for longer periods to make better use of the base's bombing ranges.

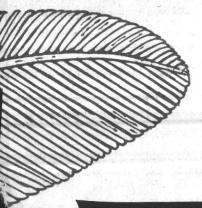
The idea is expected to face opposition from commercial fishermen and pleasure boaters who often crowd the waterway, said local civic and business leaders who were briefed on the plan

Friday.

The Marines close a section of the waterway for up to an hour when exercises require that they fire over the waterway into an ocean bombing range. Brig. Gen. Louis H. Beuhl III, base commander, told Onslow officials Friday that he is considering expanding the time the waterway is closed for firing exercises to two to four hours.

"The proposal would increase usage of the Camp Lejeune (bombing) ranges and therefore reduce costly (training) deployments away from home base," said Gunnery Sgt. John Simmons, a Camp Lejeune spokesman.







COMMANDING GENERAL Marine Corps Base Camp Lejeune, North Carolina 28542

Mr. N. Boyd Tisdale 313 New Bridge Street P. O. Drawer 1006 Jacksonville, NC 28541-1006

Dear Mr. Tisdale:

Thank you for your letter of 26 February. Your comments relative to my recent selection are greatly appreciated; and you are correct when you say there is much left to be accomplished.

I am glad you found the Intracoastal Waterway trip informative. It was good to have the leadership of our community on board.

reviewed your memorandum, and feel the enclosed proposal would more clearly define the situation. Since

meeting on 6 March, prior distribution of The normalism assist in any discussion.

The transfer of the second sec

NORTH CAROLINA

JACKSONVILLE — Tiff looms in waterway shutdown:
A proposal to close a section of the Intracoastal Waterway — that runs through Camp Lejeune — for 2-4 hours to make better use of the base's bombing range is being considered by Marine officials. It's now closed for about an hour. Commercial and pleasure boaters are expected to oppose it.



CHARLES ZUTES, 75 Company executive Brighton, N.Y.

They served their country proudly, but there probably aren't any survivors. It's been

HEADQUARTERS, MARINE CORPS BASE, CAMP LEJEUNE

RCTL 18 Mar 85

POSITION PAPER

Subj: Expanded Closure Periods of the Atlantic Intracoastal Waterway (AIWW)

Ref: (a) U.S. Coast Pilot 4

1. PROBLEM

- To develop a policy for closing the AIWW for two and/or four hour periods during live fire training at ranges G-5, G-6, and G-7.

2. WHY REQUIRED


- Current one hour closures are counterproductive, uneconomical, and inefficient for large caliber (.50+) weapons.

3. BACKGROUND

- Chapter 2 of the reference delegates the authority to close the AIWW during live firing to the Commanding General, Marine Corps Base.
- High utilization of the "G" ranges continues; as does the disruptive nature of opening the AIWW hourly.
- Radio, television, and newspaper media have been informed of MCB operations over navigable waters and the Commanding General's ongoing examination of the subject.
- Local community leaders have been given a tour and a briefing on the subject.

4. POSITION OF OTHER AGENCIES

- Feedback from the local community following the tour and briefing has been favorably supportive.
- U.S. Army Corps of Engineers, Wilmington, North Carolina district concurs with the proposal before the Commanding General.
- Tank Battalion can reduce their training time on G-5/6 from three weeks to two weeks per tank company with the proposed closures listed in paragraph 7, below.



5. RECOMMENDED MCB POSITION


- Increase routine closure of AIWW to two hours during .50 cal firing and four hours during main gun (Tank/LAV) shoots.

6. RATIONALE

- Improved training efficiency and effectiveness, with minimal impact upon our civilian neighbors.
- 7. RECOMMENDED ACTION Effective 8 April 1985 -- decision required by 25 March for Notice to Mariners.
 - a. Routinely close the AIWW for two hour periods during scheduled .50 cal firing from G-5, G-6, G-7 (Authorized periods: 0800-1000, 1100-1300, 1400-1600, 2000-2200, 2300-0100, 0500-0700).
 - b. Close the AIWW for four hour periods during scheduled TANK, LVT, or LAV exercises involving main guns or mechanized live firing scenarios (Authorized periods: 0900-1300, 1800-2200, 2300-0300).
 - c. Require the training unit to adhere to the above schedules. In concert with Tank Battalion, the primary user of G-5/6, establish the following standard schedule for their eight annual gunnery periods, each two weeks in length:


		RANGE	AIWW
TRNG DAY	RANGE	FIRING TIMES	OPEN TIMES
1-Mon 2-Tue	G-5 G-5	\[\begin{aligned} \ 08-10,11-13,14-1 \\ 20-22,23-01,05-0 \end{aligned} \]	6, AIWW OPENING
3-Wed	G-6		WILL BE STAND-
4-Thur	G-6		ARDIZED THROUGH- OUT THE TRNG
5-Fri	G-6	0900-1300	PERIOD
6-Mon	G-6 (1400-1600	0700-0800
7-Tue	G-6	1800-2200	1300-1400
8-Wed	G-6	2300-0300	1600-1800
9-Thur	G-6		2200-2300
10-Fri	G-6		0300-0500


d. Since the proposal has been well publized, only the mechanics need be published. In addition to the Notice to Mariners, distribute the attached news release.



Commanding	General
Decision	

Approved	Disapproved
a	
/b. /c.	
'd.	





Deputy the

DEPARTMENT OF THE ARMY
Wilmington District, Corps of Engineers
Post Office Box 1890
Wilmington, North Carolina 28402-1890

SAWCO-E

March 29, 1985

NOTICE TO MARINERS OF TEMPORARY CLOSURE ATLANTIC INTRACOASTAL WATERWAY (AIWW) CAMP LEJEUNE, NORTH CAROLINA

Colonel Wayne A. Hanson, District Engineer, U. S. Army Corps of Engineers, Post Office Box 1890, Wilmington, North Carolina 28402-1890, in accordance with his authority under Title 33, Code of Federal Regulations, Section 209.180, has approved a request from the Commanding General, Marine Corps Base, Camp Lejeune, North Carolina, for the TEMPORARY CLOSURE OF THE ATLANTIC INTRACOASTAL WATERWAY to all vessel traffic from 2200 hours May 8, 1985 until 2200 hours May 10, 1985. The area of the closure extends approximately from mile 240.7 to mile 241.9. This corresponds to Camp Lejeune Special Map grid coordinates 917278 to 902266.


The purpose of this closure is in support of the Solid Shield 85 joint military exercises, which, in this area, will involve the use of Military personnel and equipment in the placement of a temporary floating bridge across the AIWW.

All mariners are hereby advised to schedule the movement of vessel traffic so as to avoid the affected section of the AIWW during this period. Vessels approaching the area during this period will be stopped except in cases of extreme emergency.

L. Warren

Lieutenant Colonel,


Corps of Engineers
Deputy District Engineer







Bridge Company Participation in OPERATION JOINT GUARD








AFB MISSIONS

O/O conduct contingency rafting and float bridging operations at Slav-brod



O/O conduct contingency bridging and/or rafting operations at Zupanja








Background

- •Message from USCINCEUR (DTG 070633Z APR 97) to
- JCS requesting sourcing of one Assault Float Bridge
- Company
- •USCINCEUR Joint Engineer Working Group, 17 Apr 97 Vaihingen Germany
- *USACOM deployment order DTG 222058Z-APR 97
 directing MARFORLANT with supplying an assault float
 bridge company from Aug 97 July 98.
- Bridge Co OPCON Engr TF (TF Eagle, U.S. Army)





1 Jan

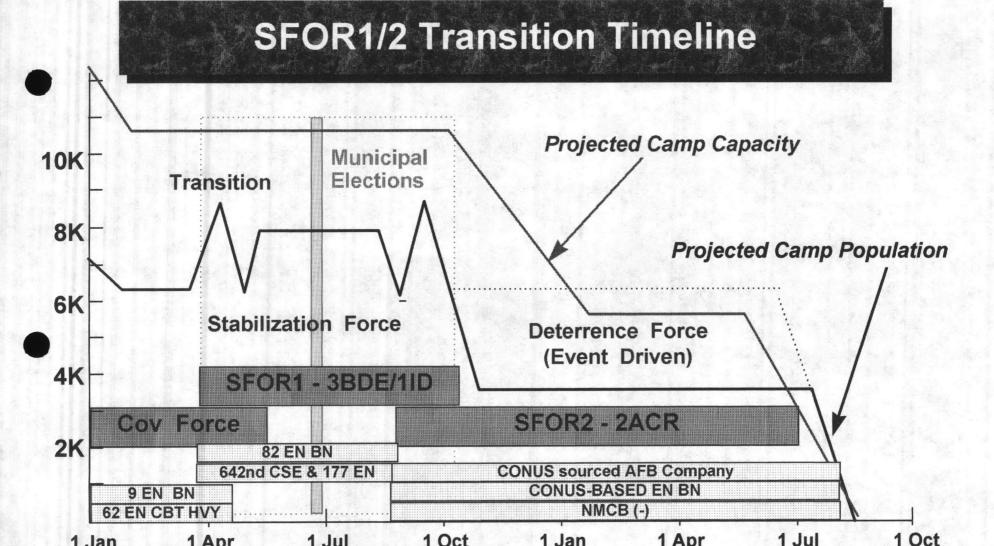
1997

1 Apr

1997

8th Engineer Support Battalion





1 Oct

1997

1 Jan

1998

1 Apr


1998

1998

1998


1 Jul

1997










Bridge Company (REIN), 8th Engineer Support Battalion, 2d Force Service Support Group can satisfy mission requirements.








Deployment

USMC splits deployment between two Bridge Companies (6 months each).








USMC vs **US** Army **T/O** Comparison

USMC Bridge Co (Rein) US Army AFB Co
Officers Enlisted Officers Enlisted

161








Current MOS Shortfalls

	MO	S	1	Mail	
dia	137 353			30	7.1
A TOTAL CONTROL OF THE PARTY OF	134				
	304				
	353 353			2	
	406			2	








Manning - Total Force

Engineer School Class BO-MEE SNCO's NCO's

Reservists

Volunteers








Pre Deployment Training Requirements

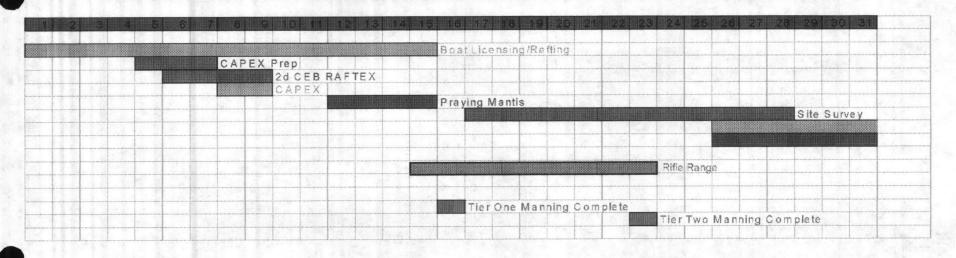
- Theater Commander requirements
- Equipment / Systems compatibility
- Bridging mission training
- •Train second bridge company for CONUS bridging capability and February rotation
- •USMC/Battle Skills/Terrorism/etc...








Training Timeline



						June										
1 2 3	4 5	6 7	8 9 10	1111112		15 16						(6)	120	KAUUKE	HEAT.	
		Block R	ifle Range													
					Float	Bridge 7	raining									Modespe
	Battle	Skills/Wpn	s/Terrorism	Training												
				Incidenta	ILicensing											-
										Ch	ange	of Co	mman	d		
									Wills	, POA's	Finan	icial T	rainin	g		
***************************************	***************************************						Far	mily Read	iness	Brief		1 1				
					TierT	hree Ma	nning Co	mplete								







Training Timeline


				6 14 15				4 4		24 2	01 26			
Incidental Licen	sina (cont)	***************************************	<u></u>				***************************************			***************************************				
Change of Com	mand (cont)													
Change of Com Wills, POA's Fir	nancial Training	g (cont)												
		Final Exercise Preperation												
	1					Fi	inal Exe	ercise						
											MR	FEX/CA	0 ??	
							2 2 2 2 5	Fort Bra	ann Tra	ininn (r	manac	ad\		

	August	
1 2 3 4 5 6 7 8 9 W 1 12 15 14 15 15 17 16 18 20 21 22 20 24 20 20 27 26 2	6 7 8 9 10 11 12 13 14 15 16 17 18 19 20 21 2	22 23 24 25 26 27 28 29

Equipment Turnover

Leave and Final Prep

Movement to AO





8th Engineer Support Battalion




TPFDD

•PAX 165

Short tons * 49

* Verify on 18-28 May site survey






8th Engineer Support Battalion



Staff Support Required

- •Complete T/O
- •Threat brief/ROEs/Maps
- •Schedule predeployment training at Ft. Bragg
- ·Battle skills/weapons package
- 5 ton Incidental Operators Licensing
- Integration or exclusion of MRE DX/CAO/TCAT
- TPFDD Development
- Source US Army bridge transporters
- ·Embarkation Preparation
- ·Assist establishing standards/procedures for Army equip turn-in
- Communication Equipment Training and Inneroperability
- •EEIs FROM FUNCTIONAL AREAS FOR SITE SURVEY



PTTUZYUW RUCOSGG9344 0462234-UUUU--RUCKSAA.
ZNR UUUUU
P 151941Z FEB 96 ZUI ASN-D05046000720
FM COGARD MSO WILMINGTON NC
TO ZEN/COMCOGARDGRU FT MACON NC
RUCKSAA/CG MCB CAMP LEJEUNE NC//BRCO//
INFO RUCKMEA/CG II MEF//G-3/G-7//
RUCKDDA/CG SECOND MARDIV//G-3//
BT

UNCLAS //N16604//

SUBJ: SAFETY ZONE FOR MCB CAMP LEJEUNE

- A. CG MCB CAMP LEJEUNE NC 171402Z JAN 96
- 1. A SAFETY ZONE HAS BEEN ESTABLISHED BY THE COTP FOR THE EX IN REF A.
- 2. EFFECIVE TIMES ARE 0800R 08MAR96 TO 0600 14MAR96.
- 3. FOR GRU FT MACON:
- A. REQUEST FOLLOWING NOTICE TO MARINERS BROADCAST BETWEEN 0300R 08MAR96 TO 0500 14MAR 96:
- QUOTE: THE CAPTAIN OF THE PORT WILMINGTON HAS ESTABLISHED A SAFETY ZONE IN THE ATLANTIC INTRACOASTAL WATERWAY BETWEEN DAYBOARDS 64 AND 65A ALONG MARINE CORPS BASE CAMP LEJEUNE. THE SAFETY ZONE IS EFFECTIVE UNTIL 0600 LOCAL TIME PAGE 02 RUCOSGG9344 UNCLAS
- 14 MARCH. MARINERS CAN EXPECT OCCASIONAL DELAYS OF UP TO
 45 MINUTES TO ALLOW FOR MILITARY TRAINING OPERATIONS. UNQUOTE
 B. REQUEST THE FOLLOWING BROADCAST NOTICE TO MARINERS BROADCAST
 UPON NOTIFICATION FROM THE MSO OOD EVERY 30 MINUTES:
 QUOTE: THE CAPTAIN OF THE PORT HAS CLOSED THE SAFETY ZONE AREA
 BETWEEN DAYBOARDS 64 AND 65A IN THE ATLANTIC INTRACOASTAL
 WATERWAY ALONG MARINE CORPS BASE CAMP LEJEUNE BETWEEN [TIME
 PROVIDED BY MSO OOD] AND [TIME]. NO VESSELS MAY ENTER THIS
 SAFETY ZONE WITHOUT THE PERMISSION OF THE CAPTAIN OF THE
 PORT. UNQUUTE.
- C. 45 MINUTES AFTER THE BROADCAST IN B, UNLESS OTHERWISE NOTIFIED, BROADCAST THE FOLLOWING ONE TIME:

 QUOTE: THE CAPTAIN OF THE PORT HAS OPENED THE SAFETY ZONE AREA BETWEEN DAYBOARDS 64 AND 65A ALONG MARINE CORPS BASE CAMP LEJEUNE. MARINERS MAY RESUME NORMAL OPERATIONS. UNQUOTE.
- 4. FOR CG MCB CAMP LEJEUNE NC, BRCO:
- A. PAGE MSO OOD AT (910) 792-8408 NLT 2 HOURS BEFORE START OF OPERATION. MSO OOD WILL MAKE ARRANGEMENTS FOR ENACTMENT OF SAFETY ZONE.
- B. SAFETY ZONE WILL AUTOMATICALLY TERMINATE 45 MINUTES AFTER PAGE 03 RUCOSGG9344 UNCLAS ENACTMENT. IF UNCONTROLABLE DANGEROUS CONDITION PERSISTS,

1 OF 2

NOTIFY NEAREST CG UNIT AND MSO OOD ASAP.

C. COAST GUARD ENFORCMENT PERSONNEL ARE NOT SCHEDULED TO PATROL SAFETY ZONE. HANDOUTS MAY BE DISTRIBUTED BY REGULAR US NAVY PATROL BOATS. IF COMPLIANCE PROBLEMS EXIST, NOTIFY MSO OOD.

5. COPY OF SAFETY ZONE AND HANDOUTS WILL BE MAILED TO MCB RANGE CONTROL AND GRU FT MACON.

6. POC IS LTJG K. DELOOFF AT (910) 343-4895, X108.

BT


#9344

NNNN

*** MDS office codes that have received this message: ***

BADJ BADJC BADJO BCOS BCOSG
BCOSSS BRCO BRCO DEPUTY BRCO SAFETY BRCO SECRETY


BTSD CGAIDE MSDD TSDDEP TSDSEC



```
PTTUZYUW RUCKSAA0002 0170900-UUUU--RUCKSAA.
ZNR UUUUU
P 171402Z JAN 96 ZYB
FM CG MCB CAMP LEJEUNE NC
TO COGARD MSO WILMINGTON NC
INFO CG II MEF//G-3//
CG SECOND MARDIV//G-3T//
CDRUSAED WILMINGTON NC//CO//
SECOND CBTENGRBN//S-3//
EIGHTH MAR//S-3//
SECOND ASLTPHIBBN//S-3//
BT
UNCLAS //N01500//
MSGID/GENADMIN/CG MCB CAMLEJ NC/BRCO//
SUBJ/REQUEST FOR TEMPORARY CLOSURE OF THE ATLANTIC INTRACOASTAL
/WATERWAY (AIWW) //
REF/A/RMG/CG MCB CAMLEJ NC/201402ZDEC95//
REF/B/RMG/CG MCB CAMLEJ NC/201403ZDEC95//
NARR/REFS A AND B ARE REQUESTS FOR TEMPORARY CLOSURE OF AIWW//
POC/D. J. HASHAGEN/GS-12/DEPBRCO/-/TEL:DSN 484-2102
/TEL:DSN 484-5803/TEL:COML 910-451-2102/TEL:COML 910-451-5803//
RMKS/1. REFS A AND B REQUESTED PERMISSION TO INTERMITTENTLY CLOSE
THE AIWW IN SUPPORT OF TYPE COMMANDERS AMPHIBIOUS TRAINING (TCAT)
96-2.
2. REQUEST THAT DATES AND TIMES INDICATED IN REF A BE MODIFIED AS
FOLLOWS:
                                   TIME
    DATE
    8 MAR 96
                                   0800-1200
                                   0800-1200
    9 MAR 96
    10 MAR-11 MAR 96
                                   2200-0500
    13 MAR-14 MAR 96
                                   2200-0500
THE AREA AFFECTED REMAINS BETWEEN LAT 34 DEGREES 33' 42" N, LONG 77
DEGREES 17' 15" W AND LAT 34 DEGREES 32' 47" N, LONG 77 DEGREES 19'
15" W. RANGE CONTROL WILL PROVIDE NAVY SAFETY BOATS TO REGULATE BOAT
TRAFFIC DURING OPEN AND CLOSED PERIODS. //
BT
#0002
NNNN
                                     1 OF 2
```

*** MDS office codes that have initially received this message: ***

BADJ	BADJC	BADJO	BCOS	BCOSG
BCOSSS	BEMD	BEMD1	BPAO	BRCO
BRCO DEPUTY	BRCO SAFETY	BRCO SECRETY	BTSD	CGAIDE
MANP	MANP1	MANP2	MANP3	MANP4
MANP5	MANP6	MSDD	PERS	POST
TRMD	TRNG	TRNG6	TSDDEP	TSDSEC




RTTUZYUW RUCKSAA0002 3541330-UUUU--RUCKSAA. ZNR UUUUU R 201402Z DEC 95 ZYB FM CG MCB CAMP LEJEUNE NC TO COGARD MSO WILMINGTON NC INFO CG II MEF//G-3// CG SECOND MARDIV//G-3T// CDRUSAED WILMINGTON NC//CO// SECOND CBTENGRBN//S-3// EIGHTH MAR//S-3// SECOND ASLTPHIBBN//S-3// BT UNCLAS //N01500// MSGID/GENADMIN/CG MCB CAMLEJ NC/BRCO// SUBJ/REQUEST FOR TEMPORARY CLOSURE OF THE ATLANTIC INTRACOASTAL /WATERWAY (AIWW)// POC/D. J. HASHAGEN/GS-12/DEPBRCO/-/TEL:DSN 484-2102 /TEL:DSN 484-5803/TEL:COML 910-451-2102/TEL:COML 910-451-5803// RMKS/1. REQUEST PERMISSION TO INTERMITTENTLY CLOSE THE AIWW IN SUPPORT OF TYPE COMMANDERS AMPHIBIOUS TRAINING (TCAT) 1-96. 2. A REQUIREMENT EXISTS TO CLOSE THE AIWW FOR PERIODS OF 30 MINUTES FROM 2200-0400 12, 13, 14 AND 15 MARCH 96. THE AREA AFFECTED IS BETWEEN LAT 34 DEGREES 33' 42" N, LONG 77 DEGREES 17' 15"W AND LAT 34 DEGREES 32' 47"N, LONG 77 DEGREES 19' 15" W. 3. RANGE CONTROL WILL PROVIDE NAVY SAFETY BOATS TO REGULATE BOAT TRAFFIC DURING OPEN AND CLOSED PERIODS.// #0002 NNNN

*** MDS office codes that have received this message: ***

BCOS BCOSG BADJO BADJ BADJC BTSS1 BISS BEMD BEMD1 BCOSSS BRCO DEPUTY BRCO BISS3 BPAO BISS2 BRCO SECRETY BTSD CGAIDE MANP BRCO SAFETY MANP5 MANP1 MANP2 MANP3 MANP4 TRNG PERS TRMD MANP6 MSDD TRNG6 TSDSEC TSDDEP

1 OF 1





UNITED STATES MARINE CORPS 8TH ENGINEER SUPPORT BATTALION 2D FORCE SERVICE SUPPORT GROUP U.S. MARINE CORPS FORCES, ATLANTIC PSC BOX 20131 CAMP LEJEUNE, NORTH CAROLINA 28542-0131

IN REPLY REFER TO:

1000 S-3

2 Jun 97

From: Commanding Officer, 8th Engineer Support Battalion

To: Commanding General, Marine Corps Base (Attn:Range Control)


Subj: CLOSURE OF INTRACOSTAL WATERWAY

Encl: CO, Bridge Co ltr 1000 Bg/Blf dtd 7 Feb 97

1. Request closure of the Intracostal Waterway in order to facilitate work-ups for OPERATION JOINT GUARD. Enclosure (1) provides justification. Additionally, Bridge Company "A", 6th Engineer Support Battalion will be conducting their annual training at that time; They will participate in this training opportunity which will enhance their readiness for their potential role in supporting OPERATION JOINT GUARD. Dates of closure of the intracostal waterway are 23 or 25 June 1997. This will be in addition to the 21 or 23 July 1997 which was submitted earlier.

2. POC is MSgt V.J. Urban at ext 1450.

T.V. WILLIAMS
By direction



UNITED STATES MARINE CORPS

Bridge Company 8TH Engineer Support Battalion 2ND Force Service Support Group Fleet Marine Force, Atlantic Camp Lejeune, North Carolina 28542

V

1000 Bg/Blf 07FEB97


From: Executive Officer

To: S-3 (Attn: MSgt. Urban)

Subj: CLOSURE OF INTRACOASTAL WATERWAY


- 1. Closing the ICW is essential to the training of Reserve personnel. We plan to construct a 24-Bay continuous span bridge across the Waterway in vicintiy of LZ Albatross.
- 2. The continuous span ribbon bridge is the most challenging and most vital bridging mission faced by this Company. Also, the currents of the ICW provide opportune training challenges. There is simply no better place to conduct bridging operations aboard Camp Lejeune.
- 3. Plan is to construct, lengthen, disassemble, reassemble, and anchor the bridge. These tasks are the basics of bridge operation but can only be completed by closing the ICW.
- 4. POC is SSGT Wilson, 1402.

S.K. MANGAN



PTTUZYUW RUCKSAA0001 1610700-UUUU--RUCKSAA. ZNR UUUUU P 101401Z JUN 97 ZYB FM CG MCB CAMP LEJEUNE NC//BRCO// TO COGARD MSO WILMINGTON NC INFO COMMARFORLANT//G3// CG II MEF//G-3// CG SECOND MARDIV//G-3T// CG SECOND FSSG//G-3T// SECOND CBTENGRBN//S-3// EIGHTH ENGRSPTBN//S-3// SECOND MAR//S-3// SIXTH MAR//S-3// SECOND ASLTPHIBBN//S-3// COMCOGARDGRU FT MACON NC//OPS// COGARD STA SWANSBORO NC//FS// COGARD STA WRIGHTSVILLE BEACH NC//FS// CDRUSAED WILMINGTON NC//CO// UNCLAS //N01500// MSGID/GENADMIN/CG MCB CAMLEJ NC/BRCO// SUBJ/REQUEST FOR TEMPORARY CLOSURE OF THE ATLANTIC INTRACOASTAL /WATERWAY (AIWW) // REF/A/RMG/CG MCB CAMLEJ/061402ZJUN97// AMPN/REF A REQUEST FOR TEMPORARY CLOSURE OF AIWW// POC/D. J. HASHAGEN/GS-12/DEPBRCO/-/TEL:DSN 484-2102 /TEL:DSN 484-5803/TEL:COML 910-451-2102/TEL:COML 910-451-5803// RMKS/1. REF A REQUESTED PERMISSION FOR BRIDGE COMPANY, 8TH ENGR SPT BN TO ERECT A CONTINUOUS SPAN BRIDGE ACROSS THE AIWW ON 17 JULY 97. BECAUSE OF PREVIOUS COMMITMENTS, REQUEST THE DATE BE CHANGED TO 15 JULY 97 VICE 17 JULY 97. 2. ALL OTHER PORTIONS OF REF A REMAIN THE SAME. REGRET THE INCONVENIENCE. // BT #0001 NNNN

1 OF 2



To: Cc: Bcc:

GS-12 DONALD J HASHAGEN@TSD1@MCB LEJEUNE LTCOL JAMES M JENNINGS@G 4@2D MAR DIV

CAPT MATTHEW E TRAVIS@CEB BN@2D MAR DIV From:

re: LINE CHARGE

Subject: Friday, June 20, 1997 12:24:14 EDT Date:

Attach: Certify: Priority:

Normal

Defer until: Expires: Forwarded by:

SIR,

DATE/TIME: 5 SEP 0630-1100 (H-HOUR IS 1000 FOR THE LANDING)

BACK-UP DAY (CASE OF WEATHER): 6 SEP 0630-1100

SCHEME OF MANEUVER IS:

MCAC 1 LAUNCHES FROM SHIP 0630 MCAC OPS 0700-0900

IF ALL GOES AS PLANNED, THE SHOTS WILL GO BETWEEN 0730-0900

(6) TOTAL LINE CHARGES WILL BE FIRED FROM MCAC 2 IN THE SURF ZONE VICINITY SOUTH TOWER, E-1 RANGE

THE FPC FOR THE ACTD DEMO I IS 1 JUL IN NORFOLK, VA; AT THAT MTG THE TIME SKED WILL BE FINALIZED; I DON'T SEE ANY REASON WHY IT SHOULD CHANGE

AS YOU CAN SEE FROM MY REQUESTED TIMES, I ADDED SOME ADDTL TIME AS A BUFFER

PLS CALL IF YOU HAVE QUESTIONS

THX, CAPT TRAVIS

A LA LAMBINE (SMITHERE) TO CAMPOUR SEED OF THE VIOLENCE OF THE COLUMN TO THE COLUMN TO

THE START OF STREET

THE STATE OF STATE OF STREET, STATE OF STATE OF STATE OF STREET, STATE OF ST

Favoring Little 200 months after the notice of the

COMPANY DE LA COMPANY DE L La company de la company d

THE PERSON OF TH

enterent of the second of the

and the second of the second o



UNITED STATES MARINE CORPS

2D MARINE REGT 2D MAR DIV PSC BOX 20093 CAMP LEJEUNE NC 28542-0093

1500 S3/rjr 5 Jun 97

From: Commanding Officer, 2d Marine Regiment

To: Director, Training Support Division, Marine Corps Base, Camp Lejuene (Range Control)

Via: Commanding General, 2d Marine Division (G-3)

Subj: REQUEST FOR TEMPORARY CLOSURE OF THE ATLANTIC INTRACOSTAL WATERWAY (AIWW)

Ref: (a) PhoneCon between Captain Travis, S-3, 2d Combat Engineer Battalion, and Mr. Don Hashagen, Range Control, MCB, CLNC, on 3 Jun 97.

- 1. Request to close AIWW for inert line charge shot (4 total shots). During TCAT, 9-18 July, ISO Training required to rehearse breaching procedures for the ACTD demo I. Specific date/time of the shot will be during a 6 hour block, 0800-1400 on 10 Jul 97 at E-1 Range, South Onslow Beach.
- 2. Point of contact is Major Dunston, S-3, 2d Marine Regiment, at extension 1424/1305.

C. S. DUNSTON
By direction

realizable bear analyzable meanigned architectures. A structure of Manager Commendation product a series anguar de propriation appears interprétaire en production el propriété est de repartie de la Co الها ما في المدور (1964 في على صدر والتعاقلين المستخدم الطاليا في والمستخدم المستخدم ال


Standard Time

	TIME	HGT	TIME	HGT	TIME	HGT	TIME	HGT
1	0242L	35	0912H	3.14	1530L	35	2136H	2.59
2	0324L	29	0954H	3.18	1612L	28	2218H	2.67
3	0406L	19	1036H	3.19	1654L	19	2306H	2.75
4	0500L	07	1124H	3.17	1742L	09	2354H	2.83
5	0554L	.06	1218H	3.13	1830L	.00		
6	0054H	2.92	0654L	.17	1312H	3.06	1930L	.06
7	0154H	3.01	0800L	.23	1418H	3.00	2030L	.08
8	0254H	3.11	0912L	.22	1524H	2.95	2130L	.03
9	0406H	3.24	1018L	.14	1630H	2.93	2236L	05
10	0506H	3.36	1124L	.00	1730H	2.94	2330L	16
11	0606H	3.47	1224L	15	1830H	2.94		
12	0030L	27	0654H	3.53	1318L	28	1924H	2.94
13	0118L	34	0748H	3.54	1406L	36	2012H	2.92
14	0212L	37	0836H	3.50	1454L	39	2106H	2.88
15	0300L	34	0924H	3.40	1542L	38	2148H	2.82
16	0342L	26	1012H	3.26	1624L	32	2236H	2.75
17	0430L	15	1054H	3.10	1712L	23	2324H	2.66
18	0518L	02	1136H	2.91	1754L	14		
19	0006H	2.58	0600L	.10	1218H	2.72	1836L	07
20	0054H	2.50	0654L	.19	1306H	2.54	1918L	02
21	0148H	2.45	0748L	.23	1354H	2.38	2006L	01
22	0236H	2.42	0842L	.21	1448H	2.24	2054L	04
23	0330H	2.42	0942L	.14	1542H	2.14	2148L	11
24	0418H	2.46	1036L	.01	1636H	2.09	2236L	21
25	0512H	2.52	1124L	15	1724H	2.08	2324L	32
26	0554H	2.62	1212L	31	1812H	2.11		
27	0006L	44	0642H	2.73	1300L	45	1854H	2.19
28	0054L	54	0724H	2.84	1342L	56	1948H	2.30
29	0136L	61	0806H	2.96	1424L	62	2030H	2.43
30	0224L	63	0854H	3.05	1506L	63	2118H	2.57

BOGUE INLET TIDES: SUBTRACT 3 MIN FOR HIGH TIDE TIME. SUBTRACT 0.8 FT FROM HIGH TIDE HT. SUBTRACT 2 MIN FOR LOW TIDE TIME. NO HT CORRECTION FOR LOW TIDE.

NEW TOPSAIL TIDES: ADD 4 MIN FOR HIGH TIDE TIME. ADD 43 MIN FOR LOW TIDE TIME. NO HT CORRECTION FOR HIGH OR LOW TIDES HT.

^{*} NOTE: It is currently Standard Time. Therefore, the times shown above are correct.



THE STATES OF MAN OF MA

UNITED STATES MARINE CORPS

2D MARINE DIVISION PSC BOX 20003 CAMP LEJEUNE NC 28542-0003

10007 06 10 G-3T 22 Oct 97

FIRST ENDORSEMENT on CO, 6th Mar ltr 1000 dtd 21 Oct 97

From: G-3 Training Officer, 2d Marine Division, II Marine

Expeditionary Force

To: Commanding General, Marine Corps Base, Camp Lejeune NC


(Attn: BRCO)

Subj: REQUEST FOR TEMPORARY CLOSURE OF THE ATLANTIC INTRACOASTAL

WATERWAY (AIWW)

1. Forwarded, recommending approval.

G. T. ROPER





UNITED STATES MARINE CORPS

6TH MARINES 2D MAR DIV PSC BOX 20097 CAMP LEJEUNE NC 28542-0097

IN REPLY REFER TO: 1000 S-3/as 21 Oct 97

From: Commanding Officer, 6th Marine Regiment (S-3)

To: Commanding General, Marine Corps Base, Camp Lejeune North Carolina (Attn: Base

Range Control Officer (BRCO))

Via: Commanding General, 2d Marine Division

Subj: REQUEST FOR TEMPORARY CLOSURE OF THE ATLANTIC INTRACOASTAL

WATERWAY (AIWW)

Ref: (a) Phonecon between Mr. Don Hashagen, Deputy Base Control Officer, and Capt M.E.


Travis, Assistant Operations Officer, 2d CEB, of 971020

1. Request subject closure of AIWW during TCAT 98-1, 9-18 Dec, to facilitate tactical training. This phase of training will occur from 14-16 Dec, and it is during this period that Obastacle Clearing Detachments (OCDs) will land and simulate minefield breaching on the beach. This will require temporary closure of the AIWW to fire inert line charges. Expect period of closure to last maximum 30 minutes vicinity H-hr, D-day, which is projected for 0600-1200, 14-16 Dec pending tidal condition.

2. POC at this command is Maj Talkington or Capt Knippenburg at ext. 3060/3056.

R.E. TALKINGTON By direction.

PEX+elit





UNITED STATES MARINE CORPS

MARINE CORPS BASE
PSC Box 20004
Camp Lejeune, North Carolina 28542-0004

INREPLY REFER TO: 1500 BRCO 23 Oct 97

From: Range Control Officer

To: Commanding Officer, 6th Marines, 2d Marine Division, PSC Box 20097, Camp Lejeune,

North Carolina 28542-0097 (Attn: S-3)

Via: Commanding General, 2d Marine Division (Attn: G-3T)

Subj: REQUEST FOR TEMPORARY CLOSURE OF THE ATLANTIC INTRACOASTAL

WATERWAY (AIWW)

Ref: (a) CO 6th Mar ltr 1000 over S-3/as of 21 Oct 97 w/endorsement


(b) CG MCB msg 231402Z 23 Oct 97

1. Request contained in reference (a) to temporarily close the Atlantic Intracoastal Waterway (AIWW) in support of Type Commanders Amphibious Training (TCAT) 98-1 has been submitted to the Marine Safety Office, U. S. Coast Guard, Wilmington, NC for approval. Reference (b) applies.

2. Point of contact at Range Control is Don Hashagen at extension 2102/5803.

D. HASHAGEN, SR.

Deputy



To: MAJ JOHN T HORNEY@TSD1@MCB LEJEUNE

Cc: Bcc:

From: maj jeffrey e lister@g 3@2d mar div Subject: re: fwd: THE BRIDGES OF ONSLOW COUNTY Date: Monday, November 17, 1997 11:49:26 EST

Attach: ATTRIBS.BND

Certify: Y

Priority: Normal

Defer until: Expires:

Forwarded by: MAJ JOHN T HORNEY@TSD1@MCB LEJEUNE

Forwarded to: GS-12 DONALD J HASHAGEN@TSD1@MCB LEJEUNE

LTCOL DARRYL B PATTON@TSD1@MCB LEJEUNE

cc:

Forwarded date: Monday, November 17, 1997 12:32:11 EST Comments by: MAJ JOHN T HORNEY@TSD1@MCB LEJEUNE

Comments:

GENTS,

FYI. I KNOW THIS WILL ESCALATE IF COA IS PRESSED.

R/S,

JTH

-----[Original Message] -----

TODD,

I HEAR YOU BROTHER. COA #1 HAS VERY HIGH COMMAND INTEREST. VERY HIGH. WE WILL GET YOUR ANSWERS BY COB TMRW. I KNOW THIS ISN'T WHAT YOU NEED BUT IS THE BEST WE CAN DO. WHAT WE DO KNOW IS THAT SOMETIME BETWEEN 1200 15 DEC AND 1200 16 DEC WE WILL NEED TO CROSS 4 TANKS AND 15 LAVS. I'M NOT SURE IT MATTERS BUT OUR THINKING IS THAT THERE WILL BE ALOT LESS BOAT TRAFFIC ON A WEEKDAY IN DEC THAN SPRINGTIME. I'LL KEEP WORKING THIS WITH YOU. THANKS FOR YOUR HELP.

S/F JEFF

Original Text

From MAJ JOHN T HORNEY@TSD1@MCB LEJEUNE, on 11/17/97 10:18:

Forwarded to: MAJ JEFFREY E LISTER@G 3@2D MAR DIV

cc: GS-12 DONALD J HASHAGEN@TSD1@MCB LEJEUNE


Forwarded date: 11/17/97 10:18
Forwarded date: Time not available

Comments by: MAJ JOHN T HORNEY@TSD1@MCB LEJEUNE

Comments:

TEEF.

FOR PURPLE STAR WE CLOSED THE AIWW FOR 4 HOURS IN AN AM BLOCK AND 4 HOURS IN A PM BLOCK. IT WAS OPENED FOR A ONE HOUR BLOCK TO FLUSH TRAFFIC. THE 5TH COAST GUARD DISTRICT WANTS A THIRTY DAY NOTICE FOR AIWW CLOSURE UNDER THE CURRENT AGREEMENT WHICH IS ONE HOUR OPENED/ONE HOUR CLOSED AND A NINETY DAY NOTICE FOR ANYTHING OUTSIDE THIS WINDOW. THIS DOES NOT MEAN WE CANNOT ASK. WE HAVE HAD LUCK UP TO 21 DAYS OUT, BUT HAVE ALSO HAD REFUSALS. WITH THIS LARGE "WHAT IF" I WOULD RECOMMEND COA-2. IF COA 1 IS THE CHOICE



WE NEED THE INFO I STATED OVER THE PHONE ASAP. R/S.

JTH

and one, then then peen acts, peen ages, after all all all all all all all all all al	[Original	Message]	

Original Message date:

11/17/97 08:09

Original from: MAJ JEFFREY E LISTER@G 3@2D MAR DIV

Original to: MAJ JOHN T HORNEY@TSD1@MCB LEJEUNE

HORNDOG .

HEY MAN I NEED A FAVOR, THE CG WANTS A RIVER CROSSING WITH THE DECEMBER TCAT. BEFORE WE GO DOWN A ROAD THAT LEADS NO WHERE, WHICH ONE OF THE THREE BELOW LISTED OPTIONS IS DOABLE AS FAR AS RANGE CONTROL IS CONCERNED?

SIF JEFF


Original Text

From LTCOL LAWRENCE D NICHOLSON@G 3@2D MAR DIV, on 11/14/97 19:14: To: CAPT BRENT A KNIPPENBERG@6TH MAR1@2D MAR DIV, CAPT RONALD A GRIDLEY@HQ BN@2D MAR DIV, LTCOL DIRK R AHLE@G 3@2D MAR DIV, LTCOL KEVIN L KELLEY@LAR BN1@2D MAR DIV, LTCOL LAWRENCE D NICHOLSON@G 3@2D MAR DIV, LTCOL THOMAS F THALER@G 3@2D MAR DIV, LTCOL THOMAS G BARTON@G3@2D FSSG, LTCOL VINCENT PONTANI@G3@2D FSSG, LTCOL WILLIAM H CALLAHAN@TANK BN1@2D MAR DIV, LTCOL WILLIE C JONES@6TH MAR1@2D MAR DIV, MAJ BRIAN J HEARNSBERGER@C G@2D MAR DIV, MAJ CARLYLE P BINNS@G 3@2D MAR DIV, MAJ DAVID A FALK@HQ BN@2D MAR DIV, MAJ JEFFERY E DEAROLPH@LAR BN1@2D MAR DIV, MAJ JEFFREY E LISTER@G 3@2D MAR DIV, MAJ PAUL D GREATSINGER@SML CRAFT1@2D MAR DIV, MAJ ROBERT R KOSID@LAR BN1@2D MAR DIV, MAJ RORY E TALKINGTON@6TH MAR1@2D MAR DIV, MAJ STEVE PATTERSON@G 3@2D MAR DIV, MCKENNA@G 3@2D MAR DIV, MGYSGT CHARLES F MUTTERS@G 3@2D MAR DIV, SSGT JOHN F MULLINS@G 3@2D MAR DIV CC: CAPT WILLIAM D HALLAHAN@INSPECT@2D MAR DIV, COL JAMES L SACHTLEBEN@C G@2D MAR DIV, COL LEE F LANGE@HQ BN@2D MAR DIV, COL THOMAS E SHEETS@6TH MAR1@2D MAR DIV, LTCOL DANIEL L SICKINGER@INSPECT@2D MAR DIV, LTCOL GARY R OLES@G 3@2D MAR DIV, LTCOL KENNETH E JACOBSEN@G 4@2D MAR DIV, LTCOL STEPHEN R KACZMAR@G 2@2D MAR DIV, LTCOL TIMOTHY G LEARN@G 6@2D MAR DIV. LTCOL WILLIAM A MEIER@G 4@2D MAR DIV, MAJ DANIEL S ROGERS@8TH MAR@2D MAR DIV, MAJ ERIC H CARLSON@G 3@2D MAR DIV, MAJ GREGORY G KOZIUK@G 2@2D MAR DIV, MAJ KENT A CHURCHILL@G 4@2D MAR DIV, MAJ STEVEN D MIEIR@G 6@2D MAR DIV

GENTLEMEN- I NEED YOUR HELP--WE DO NOT HAVE TIME TO CALL A MEETING ON THIS ONE ISSUE-SO WE WILL LEVERAGE SOME TECHNOLOGY AND SEE IF WE CAN GET SOME ANSWERS FROM THE DUTY EXPERTS IN THESE AREAS. I AM ASKING THE OPERATIONS OFFICERS OF THE UNITS INVOLVED FOR INPUT ON THREE COURSES OF ACTION WE HAVE DRAWN FOR A RIVER CROSSING OPERATION AS PART OF THE THE TYPE COMMANDERS AMPHIBIOUS TRAINING (TCAT) AND DIVISION CPX OF 13-18 DEC 97. UNITS INVOLVED IN THIS RIVER CROSSING---RLT-6 AS THE COMMAND ELEMENT. BRIDGE COMPANY AS PART OF A CSSD FROM (FSSG). A TANK PLATOON FROM RLT-6, LAR BATTALION AS GCE OF RLT-6, SMALL CRAFT COMPANY, AS THE SECURITY ELEMENT DURING THE RIVER CROSSING.

I WILL ATTEMPT TO BRIEFLY LAY THE TABLE WITH A SERIES OF FACTS AND THEN ASK THE ELECTRONICALLY ASSEMBLED EXPERTS FOR THEIR RECOMMENDATIONS.

1. THE TCAT IS AN RLT-6 OPERATION THAT ENDS ON TUESDAY THE 16TH OF DECEMBER AS SOON AS THE OFFLOAD ONTO ONSLOW BEACH IS COMPLETED.



- 2. THE CPX CURTAIN GOES UP THE MORNING OF THE 16TH WITH THE 8TH MARINE REGIMENT STARTING THE CPX AT DAVIS AIRFIELD IN GSR AREA WHERE THEY JUST COMPETED AN AIRFIELD SEIZURE, WHILE RLT-6 CONTINUES THE GENERAL OFFLOAD AT ONSLOW BEACH.THIS IS ALL WRITTEN INTO THE CPX SCENARIO.
- 3. WHEN GENERAL OFFLOAD IS COMPLETE, (SOMETIME PM 16 DEC) 6TH MARINES STAFF MOVES TO LZ DODO AND BEGINS ACTIVE STAFF PARTICIPATION IN THE DIV CPX WHILE THE MAJORITY OF THE REMAINDER OF THE REGIMENT MOVES TO A LIVE FIRE RANGE/ FIRE SUPPORT EXERCISE (LAR/TANKS/2/10).
- 4. HERE IS THE RUB--BEFORE 6TH MARINES JOINS THE DIVISION FOR THE CPX--AND BEFORE THE TANK AND LAR UNITS BEGIN THEIR FIRE SUPPORT EXERCISE ,THEY
 HAVE BEEN TASKED TO PERFORM A RIVER CROSSING OF THE LANDED MECHANIZED
 FORCES. (1 LAR COMPANY/1 TANK PLATOON). THIS OPERATION IS PART OF BOTH THE
 TCAT AND DIVISION CPX AS WELL AND WILL BE WRITTEN INTO THE DIV CPX
 SCENARIO AS PER THE CG'S DESIRES. --THE ANTICIPATED TIME FOR THIS RIVER
 CROSSING IS AM ON 16 DECEMBER--
- I AM LOOKING FOR THE MOST SUPPORTABLE COURSE OF ACTION BY THE MAJOR PLAYERS ALREADY LISTED.

COA-1 USE BRIDGE COMPANY ASSETS TO CROSS FROM ONSLOW BEACH ACROSS THE THE ICW BECAUSE THE REGULAR BRIDGE IS NOTIONALLY BLOWN. WHILE THIS IS OCCURRING--SMALL CRAFT COMPANY (SCCO) ASSETS PROVIDE SECURITY IN THE ICW TO THE NEWLY LANDED VULNERABLE FORCE-

PROS-- THIS OPTION FITS INTO THE TACTICAL PLAY OF THE PROBLEM--MAKES SENSE.-SCCO BOATS CAME IN ON AN EARLIER SERIEL/WAVE CONS--CAN BRIDGE CO SUPPORT THIS?AND HOW LONG WOULD THIS OP TAKE?

- NOT MUCH ROOM FOR SCCO TO WORK IN ICW

- HOW LONG CAN WE BLOCK ICW BOAT TRAFFIC -- IS IT TOO LATE FOR

NOTAM?

COA-2 USE BRIDGE COMPANY ASSETS TO "PUSH" RLT-6 MECH ASSETS ACROSS ICW VICE BUILDING A BRIDGE.

PROS--STILL MAKES TACTICAL SENSE IN THE PLAY OF THE TCAT/CPX AS WE ARE TRYING TO GET OFF THE BEACH.

DOES NOT TIE UP ICW PERMANENTLY --

MAY HAVE TO DO THIS WITH TANKS ANYHOW, BECAUSE THEY ARE NOT CLEARED TO GO OVER NEW OB BRIDGE


CONS- SLOWER METHOD OF GETTING TANKS AND LAV'S ACROSS ICW

COA-3 CONDUCT A CROSSING BETWEEN WEIL AND RHODES POINT IN THE NEW RIVER. PROS- GIVES SCCO A BETTER WORKOUT

CONS- NOT CURRENTLY PART OF THE TCAT OR CPX SCENARIO (NOT NEAR THE BEACH BUILDUP OF COMBAT POWER)

BECOMES A DISTINCTLY DIFFERENT STAND ALONE OPERATION

GENTS--ALL THREE COA ARE SUPPORTABLE FROM WHERE I SIT--WHILE COA-2 LOOKS LIKE THE ONE THAT MAKES THE MOST SENSE AT THIS LATE DATE.
THE QUESTION I NEED ANSWERED FROM THE PRIMARY UNIT OPSOS IS WHAT IS MOST SUPPORTABLE BY YOU. WHEN I GET YOUR INPUT I WILL PRESENT A RECOMMENDED COA TO LTCOL. AHLE FOR INCLUSION INTO THE CPX--SORRY TO DO THIS ELECTRONICALLY-BUT THIS IS THE QUICKEST WAY TO GET AN IDEA OF WHERE WE ARE AT---THANKS--NICHOLSON X8140



To:

MAJ JOHN T HORNEY@TSD1@MCB LEJEUNE

Cc:

Bcc:

From: Subject: MAJ JEFFREY E LISTER@G 3@2D MAR DIV fwd: THE BRIDGES OF ONSLOW COUNTY

Date:

Monday, November 17, 1997 8:09:34 EST

Attach:

ATTRIBS.BND

Certify:

Priority:

Normal

Defer until:

Expires:

Forwarded by:

MAJ JOHN T HORNEY@TSD1@MCB LEJEUNE

Forwarded to:

MAJ JEFFREY E LISTER@G 3@2D MAR DIV

cc:

GS-12 DONALD J HASHAGEN@TSD1@MCB LEJEUNE

Forwarded date: Comments by:

Monday, November 17, 1997 10:18:23 EST MAJ JOHN T HORNEY@TSD1@MCB LEJEUNE

Comments o

Comments:

JEFF,

FOR PURPLE STAR WE CLOSED THE AIWW FOR 4 HOURS IN AN AM BLOCK AND 4 HOURS IN A PM BLOCK. IT WAS OPENED FOR A ONE HOUR BLOCK TO FLUSH TRAFFIC. THE 5TH COAST GUARD DISTRICT WANTS A THIRTY DAY NOTICE FOR AIWW CLOSURE UNDER THE CURRENT AGREEMENT WHICH IS ONE HOUR OPENED/ONE HOUR CLOSED AND A NINETY DAY NOTICE FOR ANYTHING OUTSIDE THIS WINDOW. THIS DOES NOT MEAN WE CANNOT ASK. WE HAVE HAD LUCK UP TO 21 DAYS OUT, BUT HAVE ALSO HAD REFUSALS. WITH THIS LARGE "WHAT IF" I WOULD RECOMMEND COA-2. IF COA 1 IS THE CHOICE WE NEED THE INFO I STATED OVER THE PHONE ASAP.

R/S,

JTH

----- [Original Message] -----

HORNDOG,

HEY MAN I NEED A FAVOR, THE CG WANTS A RIVER CROSSING WITH THE DECEMBER TCAT. BEFORE WE GO DOWN A ROAD THAT LEADS NO WHERE, WHICH ONE OF THE THREE BELOW LISTED OPTIONS IS DOABLE AS FAR AS RANGE CONTROL IS CONCERNED?

S/F JEFF

Original Text

From LTCOL LAWRENCE D NICHOLSON@G 3@2D MAR DIV, on 11/14/97 19:14:
To: CAPT BRENT A KNIPPENBERG@6TH MAR1@2D MAR DIV, CAPT RONALD A GRIDLEY@HQ
BN@2D MAR DIV, LTCOL DIRK R AHLE@G 3@2D MAR DIV, LTCOL KEVIN L KELLEY@LAR
BN1@2D MAR DIV, LTCOL LAWRENCE D NICHOLSON@G 3@2D MAR DIV, LTCOL THOMAS F
THALER@G 3@2D MAR DIV, LTCOL THOMAS G BARTON@G3@2D FSSG, LTCOL VINCENT
PONTANI@G3@2D FSSG, LTCOL WILLIAM H CALLAHAN@TANK BN1@2D MAR DIV, LTCOL
WILLIE C JONES@6TH MAR1@2D MAR DIV, MAJ BRIAN J HEARNSBERGER@C G@2D MAR DIV,
MAJ CARLYLE P BINNS@G 3@2D MAR DIV, MAJ DAVID A FALK@HQ BN@2D MAR DIV, MAJ
JEFFERY E DEAROLPH@LAR BN1@2D MAR DIV, MAJ JEFFREY E LISTER@G 3@2D MAR DIV,
MAJ PAUL D GREATSINGER@SML CRAFT1@2D MAR DIV, MAJ ROBERT R KOSID@LAR BN1@2D
MAR DIV, MAJ RORY E TALKINGTON@6TH MAR1@2D MAR DIV, MAJ STEVE PATTERSON@G
3@2D MAR DIV, MCKENNA@G 3@2D MAR DIV, MGYSGT CHARLES F MUTTERS@G 3@2D MAR
DIV, SSGT JOHN F MULLINS@G 3@2D MAR DIV

CC: CAPT WILLIAM D HALLAHAN@INSPECT@2D MAR DIV, COL JAMES L SACHTLEBEN@C G@2D MAR DIV, COL LEE F LANGE@HQ BN@2D MAR DIV, COL THOMAS E SHEETS@6TH MAR1@2D MAR DIV, LTCOL DANIEL L SICKINGER@INSPECT@2D MAR DIV, LTCOL GARY R OLES@G 3@2D MAR DIV, LTCOL KENNETH E JACOBSEN@G 4@2D MAR DIV, LTCOL STEPHEN R KACZMAR@G 2@2D MAR DIV, LTCOL TIMOTHY G LEARN@G 6@2D MAR DIV, LTCOL WILLIAM A MEIER@G 4@2D MAR DIV, MAJ DANIEL S ROGERS@8TH MAR@2D MAR DIV, MAJ ERIC H CARLSON@G 3@2D MAR DIV, MAJ GREGORY G KOZIUK@G 2@2D MAR DIV, MAJ KENT A CHURCHILL@G 4@2D MAR DIV, MAJ STEVEN D MIEIR@G 6@2D MAR DIV

GENTLEMEN- I NEED YOUR HELP--WE DO NOT HAVE TIME TO CALL A MEETING ON THIS ONE ISSUE-SO WE WILL LEVERAGE SOME TECHNOLOGY AND SEE IF WE CAN GET SOME ANSWERS FROM THE DUTY EXPERTS IN THESE AREAS. I AM ASKING THE OPERATIONS OFFICERS OF THE UNITS INVOLVED FOR INPUT ON THREE COURSES OF ACTION WE HAVE DRAWN FOR A RIVER CROSSING OPERATION AS PART OF THE THE TYPE COMMANDERS AMPHIBIOUS TRAINING (TCAT) AND DIVISION CPX OF 13-18 DEC 97. UNITS INVOLVED IN THIS RIVER CROSSING---RLT-6 AS THE COMMAND ELEMENT. BRIDGE COMPANY AS PART OF A CSSD FROM (FSSG). A TANK PLATOON FROM RLT-6, LAR BATTALION AS GCE OF RLT-6, SMALL CRAFT COMPANY, AS THE SECURITY ELEMENT DURING THE RIVER CROSSING.

- I WILL ATTEMPT TO BRIEFLY LAY THE TABLE WITH A SERIES OF FACTS AND THEN ASK THE ELECTRONICALLY ASSEMBLED EXPERTS FOR THEIR RECOMMENDATIONS.
- 1. THE TCAT IS AN RLT-6 OPERATION THAT ENDS ON TUESDAY THE 16TH OF DECEMBER AS SOON AS THE OFFLOAD ONTO ONSLOW BEACH IS COMPLETED.
- 2. THE CPX CURTAIN GOES UP THE MORNING OF THE 16TH WITH THE 8TH MARINE REGIMENT STARTING THE CPX AT DAVIS AIRFIELD IN GSR AREA WHERE THEY JUST COMPETED AN AIRFIELD SEIZURE, WHILE RLT-6 CONTINUES THE GENERAL OFFLOAD AT ONSLOW BEACH.THIS IS ALL WRITTEN INTO THE CPX SCENARIO.
- 3. WHEN GENERAL OFFLOAD IS COMPLETE, (SOMETIME PM 16 DEC) 6TH MARINES STAFF MOVES TO LZ DODO AND BEGINS ACTIVE STAFF PARTICIPATION IN THE DIV CPX WHILE THE MAJORITY OF THE REMAINDER OF THE REGIMENT MOVES TO A LIVE FIRE RANGE/ FIRE SUPPORT EXERCISE (LAR/TANKS/2/10).
- 4. HERE IS THE RUB--BEFORE 6TH MARINES JOINS THE DIVISION FOR THE CPX--- AND BEFORE THE TANK AND LAR UNITS BEGIN THEIR FIRE SUPPORT EXERCISE ,THEY HAVE BEEN TASKED TO PERFORM A RIVER CROSSING OF THE LANDED MECHANIZED FORCES. (1 LAR COMPANY/1 TANK PLATOON). THIS OPERATION IS PART OF BOTH THE TCAT AND DIVISION CPX AS WELL AND WILL BE WRITTEN INTO THE DIV CPX SCENARIO AS PER THE CG'S DESIRES. --THE ANTICIPATED TIME FOR THIS RIVER CROSSING IS AM ON 16 DECEMBER--
- I AM LOOKING FOR THE MOST SUPPORTABLE COURSE OF ACTION BY THE MAJOR PLAYERS ALREADY LISTED.
- COA-1 USE BRIDGE COMPANY ASSETS TO CROSS FROM ONSLOW BEACH ACROSS THE THE ICW BECAUSE THE REGULAR BRIDGE IS NOTIONALLY BLOWN. WHILE THIS IS OCCURRING--SMALL CRAFT COMPANY (SCCO) ASSETS PROVIDE SECURITY IN THE ICW TO THE NEWLY LANDED VULNERABLE FORCE-PROS-- THIS OPTION FITS INTO THE TACTICAL PLAY OF THE PROBLEM--MAKES SENSE.-SCCO BOATS CAME IN ON AN EARLIER SERIEL/WAVE CONS--CAN BRIDGE CO SUPPORT THIS?AND HOW LONG WOULD THIS OP TAKE?
 - NOT MUCH ROOM FOR SCCO TO WORK IN ICW
 HOW LONG CAN WE BLOCK ICW BOAT TRAFFIC--IS IT TOO LATE FOR

NOTAM?

COA-2 USE BRIDGE COMPANY ASSETS TO "PUSH" RLT-6 MECH ASSETS ACROSS ICW

THE PARTY OF THE PROPERTY OF THE PROPERTY OF THE PARTY OF

VICE BUILDING A BRIDGE.

PROS--STILL MAKES TACTICAL SENSE IN THE PLAY OF THE TCAT/CPX AS WE ARE TRYING TO GET OFF THE BEACH.

DOES NOT TIE UP ICW PERMANENTLY--

MAY HAVE TO DO THIS WITH TANKS ANYHOW, BECAUSE THEY ARE NOT CLEARED TO GO OVER NEW OB BRIDGE

CONS- SLOWER METHOD OF GETTING TANKS AND LAV'S ACROSS ICW

COA-3 CONDUCT A CROSSING BETWEEN WEIL AND RHODES POINT IN THE NEW RIVER. PROS- GIVES SCCO A BETTER WORKOUT

CONS- NOT CURRENTLY PART OF THE TCAT OR CPX SCENARIO (NOT NEAR THE BEACH BUILDUP OF COMBAT POWER)

BECOMES A DISTINCTLY DIFFERENT STAND ALONE OPERATION

GENTS--ALL THREE COA ARE SUPPORTABLE FROM WHERE I SIT--WHILE COA-2 LOOKS LIKE THE ONE THAT MAKES THE MOST SENSE AT THIS LATE DATE.
THE QUESTION I NEED ANSWERED FROM THE PRIMARY UNIT OPSOS IS WHAT IS MOST SUPPORTABLE BY YOU. WHEN I GET YOUR INPUT I WILL PRESENT A RECOMMENDED COA TO LTCOL. AHLE FOR INCLUSION INTO THE CPX--SORRY TO DO THIS ELECTRONICALLY-BUT THIS IS THE QUICKEST WAY TO GET AN IDEA OF WHERE WE ARE AT---THANKS--NICHOLSON X8140

GS-12 DONALD J HASHAGEN@TSD1@MCB LEJEUNE To:

Cc: Bcc:

mai jeffrey e lister@g 3@2d mar div From: re: fwd: THE BRIDGES OF ONSLOW COUNTY Subject: Monday, November 17, 1997 12:56:39 EST Date:

Attach: ATTRIBS . BND

Certify:

Priority: Normal

Defer until: Expires:

Forwarded by:

MR HASHAGEN.

I UNDERSTAND THE REQUIREMENT FOR THE INFORMATION AND ITS IMPORTANCE. AM DOING ALL THAT I CAN TO GENERATE IT AS QUICK AS POSSIBLE. I APPRECIATE YOUR HELP AND PATIENCE.

MAJ LISTER

Original Text

From GS-12 DONALD J HASHAGEN@TSD1@MCB LEJEUNE, on 11/17/97 12:54:

Forwarded to:

MAJ JEFFREY E LISTER@G 3@2D MAR DIV cc: MAJ JOHN T HORNEY@TSD1@MCB LEJEUNE

Forwarded date: 11/17/97 12:54

Comments by: GS-12 DONALD J HASHAGEN@TSD1@MCB LEJEUNE

Comments:

MAJOR LISTER,

CAN'T IMPRESS UPON YOU HOW IMPORTANT IT IS TO GET THE INFO TO ME AS SOON AS POSSIBLE. THE LONGER YOU DELAY, THE CHANCES OF APPROVAL BY THE COAST GUARD DIMINISH. HAVE ALREADY REQUESTED CLOSURE OF THE AIWW FOR THE INERT LINE CHARGE

SHOOT DURING TCAT. DID THAT ON 23 OCT. HAD PROBLEMS WITH THE LAST TCAT CHANGING TIMES AND DATES UP TO ABOUT A WEEK OUT. COAST GUARD TOLD ME THEY WERE NOT GOING TO APPROVE LATE REQUESTS AFTER THAT GO AROUND. REQUEST THAT YOU SEND YOUR INFO TO ME VIA E-MAIL. THANKS,

DON HASHAGEN

DEPUTY RANGE CONTROL OFFICER

Forwarded to: GS-12 DONALD J HASHAGEN@TSD1@MCB LEJEUNELTCOL DARRYL B PATTON@TSD1@MCB LEJEUNE

cc:

Forwarded date: 11/17/97 12:32

Comments by: MAJ JOHN T HORNEY@TSD1@MCB LEJEUNE

Comments:

GENTS,

FYI. I KNOW THIS WILL ESCALATE IF COA IS PRESSED.

JTH

Carrier and the state of the st

----- [Original Message] -

Original Message date: 11/17/97 11:49

Original from: maj jeffrey e lister@g 3@2d mar div

Original to: MAJ JOHN T HORNEY@TSD1@MCB LEJEUNE

TODD .

I HEAR YOU BROTHER. COA #1 HAS VERY HIGH COMMAND INTEREST. VERY HIGH. WE WILL GET YOUR ANSWERS BY COB TMRW. I KNOW THIS ISN'T WHAT YOU NEED BUT IS THE BEST WE CAN DO. WHAT WE DO KNOW IS THAT SOMETIME BETWEEN 1200 15 DEC AND 1200 16 DEC WE WILL NEED TO CROSS 4 TANKS AND 15 LAVS. I'M NOT SURE IT MATTERS BUT OUR THINKING IS THAT THERE WILL BE ALOT LESS BOAT TRAFFIC ON A WEEKDAY IN DEC THAN SPRINGTIME. I'LL KEEP WORKING THIS WITH YOU. THANKS FOR YOUR HELP.

S/F JEFF

Original Text

From MAJ JOHN T HORNEY@TSD1@MCB LEJEUNE, on 11/17/97 10:18:

cc: GS-12 DONALD J HASHAGEN@TSD1@MCB LEJEUNE Forwarded date: 11/17/97 10:19 Forwarded to: MAJ JEFFREY E LISTER@G 3@2D MAR DIV

Comments by:

MAJ JOHN T HORNEY@TSD1@MCB LEJEUNE

Comments:

JEFF,

FOR PURPLE STAR WE CLOSED THE AIWW FOR 4 HOURS IN AN AM BLOCK AND 4 HOURS IN A PM BLOCK. IT WAS OPENED FOR A ONE HOUR BLOCK TO FLUSH TRAFFIC. THE 5TH COAST GUARD DISTRICT WANTS A THIRTY DAY NOTICE FOR AIWW CLOSURE UNDER THE CURRENT AGREEMENT WHICH IS ONE HOUR OPENED/ONE HOUR CLOSED AND A NINETY DAY NOTICE FOR ANYTHING OUTSIDE THIS WINDOW. THIS DOES NOT MEAN WE CANNOT ASK. WE HAVE HAD LUCK UP TO 21 DAYS OUT, BUT HAVE ALSO HAD REFUSALS. WITH THIS LARGE "WHAT IF" I WOULD RECOMMEND COA-2. IF COA 1 IS THE CHOICE WE NEED THE INFO I STATED OVER THE PHONE ASAP.

R/S.

---- [Original Message] ----

Original Message date: 11/17/97 08:09

Original from: MAJ JEFFREY E LISTER@G 3@2D MAR DIV


Original to: MAJ JOHN T HORNEY@TSD1@MCB LEJEUNE

HORNDOG,

HEY MAN I NEED A FAVOR, THE CG WANTS A RIVER CROSSING WITH THE DECEMBER TCAT. BEFORE WE GO DOWN A ROAD THAT LEADS NO WHERE, WHICH ONE OF THE THREE BELOW LISTED OPTIONS IS DOABLE AS FAR AS RANGE CONTROL IS CONCERNED?

S/F JEFF


From LTCOL LAWRENCE D NICHOLSON@G 3@2D MAR DIV, on 11/14/97 19:14: To: CAPT BRENT A KNIPPENBERG@6TH MAR1@2D MAR DIV, CAPT RONALD A GRIDLEY@HQ BN@2D MAR DIV, LTCOL DIRK R AHLE@G 3@2D MAR DIV, LTCOL KEVIN L KELLEY@LAR BN1@2D MAR DIV, LTCOL LAWRENCE D NICHOLSON@G 3@2D MAR DIV, LTCOL THOMAS F



THALER@G 3@2D MAR DIV, LTCOL THOMAS G BARTON@G3@2D FSSG, LTCOL VINCENT PONTANI@G3@2D FSSG, LTCOL WILLIAM H CALLAHAN@TANK BN1@2D MAR DIV, LTCOL WILLIE C JONES@6TH MAR1@2D MAR DIV, MAJ BRIAN J HEARNSBERGER@C G@2D MAR DIV, MAJ CARLYLE P BINNS@G 3@2D MAR DIV, MAJ DAVID A FALK@HQ BN@2D MAR DIV, MAJ JEFFERY E DEAROLPH@LAR BN1@2D MAR DIV, MAJ JEFFREY E LISTER@G 3@2D MAR DIV, MAJ PAUL D GREATSINGER@SML CRAFT1@2D MAR DIV, MAJ ROBERT R KOSID@LAR BN1@2D MAR DIV, MAJ RORY E TALKINGTON@6TH MAR1@2D MAR DIV, MAJ STEVE PATTERSON@G 3@2D MAR DIV, MCKENNA@G 3@2D MAR DIV, MGYSGT CHARLES F MUTTERS@G 3@2D MAR DIV. SSGT JOHN F MULLINS@G 3@2D MAR DIV Cc: CAPT WILLIAM D HALLAHAN@INSPECT@2D MAR DIV, COL JAMES L SACHTLEBEN@C G@2D MAR DIV, COL LEE F LANGE@HQ BN@2D MAR DIV, COL THOMAS E SHEETS@6TH MAR1@2D MAR DIV, LTCOL DANIEL L SICKINGER@INSPECT@2D MAR DIV, LTCOL GARY R OLES@G 3@2D MAR DIV, LTCOL KENNETH E JACOBSEN@G 4@2D MAR DIV, LTCOL STEPHEN R KACZMAR@G 2@2D MAR DIV, LTCOL TIMOTHY G LEARN@G 6@2D MAR DIV, LTCOL WILLIAM A MEIER@G 4@2D MAR DIV, MAJ DANIEL S ROGERS@8TH MAR@2D MAR DIV, MAJ ERIC H CARLSON@G 3@2D MAR DIV, MAJ GREGORY G KOZIUK@G 2@2D MAR DIV, MAJ KENT A CHURCHILL@G 4@2D MAR DIV, MAJ STEVEN D MIEIR@G 6@2D MAR DIV

GENTLEMEN- I NEED YOUR HELP--WE DO NOT HAVE TIME TO CALL A MEETING ON THIS ONE ISSUE-SO WE WILL LEVERAGE SOME TECHNOLOGY AND SEE IF WE CAN GET SOME ANSWERS FROM THE DUTY EXPERTS IN THESE AREAS. I AM ASKING THE OPERATIONS OFFICERS OF THE UNITS INVOLVED FOR INPUT ON THREE COURSES OF ACTION WE HAVE DRAWN FOR A RIVER CROSSING OPERATION AS PART OF THE THE TYPE COMMANDERS AMPHIBIOUS TRAINING (TCAT) AND DIVISION CPX OF 13-18 DEC 97. UNITS INVOLVED IN THIS RIVER CROSSING---RLT-6 AS THE COMMAND ELEMENT. BRIDGE COMPANY AS PART OF A CSSD FROM (FSSG). A TANK PLATOON FROM RLT-6, LAR BATTALION AS GCE OF RLT-6, SMALL CRAFT COMPANY, AS THE SECURITY ELEMENT DURING THE RIVER CROSSING.

- I WILL ATTEMPT TO BRIEFLY LAY THE TABLE WITH A SERIES OF FACTS AND THEN ASK THE ELECTRONICALLY ASSEMBLED EXPERTS FOR THEIR RECOMMENDATIONS.
- 1. THE TCAT IS AN RLT-6 OPERATION THAT ENDS ON TUESDAY THE 16TH OF DECEMBER AS SOON AS THE OFFLOAD ONTO ONSLOW BEACH IS COMPLETED.
- 2. THE CPX CURTAIN GOES UP THE MORNING OF THE 16TH WITH THE 8TH MARINE REGIMENT STARTING THE CPX AT DAVIS AIRFIELD IN GSR AREA WHERE THEY JUST COMPETED AN AIRFIELD SEIZURE, WHILE RLT-6 CONTINUES THE GENERAL OFFLOAD AT ONSLOW BEACH.THIS IS ALL WRITTEN INTO THE CPX SCENARIO.
- 3. WHEN GENERAL OFFLOAD IS COMPLETE, (SOMETIME PM 16 DEC) 6TH MARINES STAFF MOVES TO LZ DODO AND BEGINS ACTIVE STAFF PARTICIPATION IN THE DIV CPX WHILE THE MAJORITY OF THE REMAINDER OF THE REGIMENT MOVES TO A LIVE FIRE RANGE/ FIRE SUPPORT EXERCISE (LAR/TANKS/2/10).
- 4. HERE IS THE RUB--BEFORE 6TH MARINES JOINS THE DIVISION FOR THE CPX--AND BEFORE THE TANK AND LAR UNITS BEGIN THEIR FIRE SUPPORT EXERCISE ,THEY
 HAVE BEEN TASKED TO PERFORM A RIVER CROSSING OF THE LANDED MECHANIZED
 FORCES. (1 LAR COMPANY/1 TANK PLATOON). THIS OPERATION IS PART OF BOTH THE
 TCAT AND DIVISION CPX AS WELL AND WILL BE WRITTEN INTO THE DIV CPX
 SCENARIO AS PER THE CG'S DESIRES. --THE ANTICIPATED TIME FOR THIS RIVER
 CROSSING IS AM ON 16 DECEMBER--
- I AM LOOKING FOR THE MOST SUPPORTABLE COURSE OF ACTION BY THE MAJOR PLAYERS ALREADY LISTED.
- COA-1 USE BRIDGE COMPANY ASSETS TO CROSS FROM ONSLOW BEACH ACROSS THE THE ICW BECAUSE THE REGULAR BRIDGE IS NOTIONALLY BLOWN. WHILE THIS IS OCCURRING--SMALL CRAFT COMPANY (SCCO) ASSETS PROVIDE SECURITY IN THE ICW TO



THE NEWLY LANDED VULNERABLE FORCE-PROS-- THIS OPTION FITS INTO THE TACTICAL PLAY OF THE PROBLEM--MAKES SENSE.-SCCO BOATS CAME IN ON AN EARLIER SERIEL/WAVE CONS--CAN BRIDGE CO SUPPORT THIS?AND HOW LONG WOULD THIS OP TAKE?

- NOT MUCH ROOM FOR SCCO TO WORK IN ICW

- HOW LONG CAN WE BLOCK ICW BOAT TRAFFIC -- IS IT TOO LATE FOR

NOTAM?

COA-2 USE BRIDGE COMPANY ASSETS TO "PUSH" RLT-6 MECH ASSETS ACROSS ICW VICE BUILDING A BRIDGE.

PROS--STILL MAKES TACTICAL SENSE IN THE PLAY OF THE TCAT/CPX AS WE ARE TRYING TO GET OFF THE BEACH.

DOES NOT TIE UP ICW PERMANENTLY--

MAY HAVE TO DO THIS WITH TANKS ANYHOW, BECAUSE THEY ARE NOT CLEARED TO GO OVER NEW OB BRIDGE

CONS- SLOWER METHOD OF GETTING TANKS AND LAV'S ACROSS ICW


COA-3 CONDUCT A CROSSING BETWEEN WEIL AND RHODES POINT IN THE NEW RIVER. PROS- GIVES SCCO A BETTER WORKOUT

CONS- NOT CURRENTLY PART OF THE TCAT OR CPX SCENARIO (NOT NEAR THE BEACH BUILDUP OF COMBAT POWER)

BECOMES A DISTINCTLY DIFFERENT STAND ALONE OPERATION

GENTS--ALL THREE COA ARE SUPPORTABLE FROM WHERE I SIT--WHILE COA-2 LOOKS LIKE THE ONE THAT MAKES THE MOST SENSE AT THIS LATE DATE.

THE QUESTION I NEED ANSWERED FROM THE PRIMARY UNIT OPSOS IS WHAT IS MOST SUPPORTABLE BY YOU. WHEN I GET YOUR INPUT I WILL PRESENT A RECOMMENDED COA TO LTCOL. AHLE FOR INCLUSION INTO THE CPX--
SORRY TO DO THIS ELECTRONICALLY-BUT THIS IS THE QUICKEST WAY TO GET AN IDEA OF WHERE WE ARE AT---THANKS--NICHOLSON X8140



RATUZYUW RUEOMCA9002 3251705-UUUU--RUCKMOB RUCKSAA. ZNR UUUUU ZUI RUCKDDA0001 3250310 R 210310Z NOV 97 ZYB PSN 390954J30 FM CG SECOND MARDIV//G3/G4// TO RUCKMEA/CG II MEF//G3// INFO RUCKMOB/CG SECOND FSSG//G3// RUCKSAA/CG MCB CAMP LEJEUNE NC//T30/T31/T32// RUCKDDC/SIXTH MAR//S3// RUCKDDJ/SECOND LARBN//S3// RUCKDDL/SECOND TKBN//S3// BT UNCLAS //N03100// EXER/TCAT 1-98// MSGID/GENADMIN// SUBJ/REQUEST FOR BRIDGE COMPANY SUPPORT// POC/MAJ LISTER J.E./G3 OPS/2D MARDIV/PRIPHN: DSN 484-8503// RMKS/1. 2D MARDIV REQUESTS BRIDGE COMPANY PARTICIPATION IN SUPPORT OF TCAT 1-98. BRIDGE CO WILL BE UTILIZED TO BRIDGE THE INTERCOASTAL WATERWAY (ICW) FOR A 4 HR PERIOD BETWEEN 1200 15 DEC AND 1200 16 DEC THIS WILL DEPEND UPON RLT-6 OFFLOAD SCHEDULE FOR TANK LOCAL TIME. PLATOON. THE BRIDGE WILL BE EMPLACED AT GRID 90252680 2. PRIOR COORDINATION HAS BEEN CONDUCTED BETWEEN THE DIVISION ENGINEER OFFICER, BASE RANGE CONTROL, II MEF ENGINEER OFFICER, AND 8TH ESB BT #9002 NNNN

*** MDS office codes that have received this message: ***

BADJ	BADJC	BADJO	BCDO	BCOS
BCOSG	BCOSSS	BPAO	CGAIDE	coss
MSDD	T	T01	T02	T03
T04	T10	T11	T12	T13
T14	T15	T21	T22	T23
T24	T30	T31	T32	T33
T40	T41	T42	T43	T50
T51	T52	T53	T54	T55
T60	T61	T62	T63	T64
TRNG				

1 OF 1

LTCOL GARY R OLES@G 3 To: CAPT MATTHEW E TRAVIS@CEB BN, CAPT RONALD A GRIDLEY@HQ BN, COL JAM Cc: ES L SACHTLEBEN® C G, COL LEE F LANGE@HQ BN, COL ROBERT B NELLER@G3@II MEF, COL THOM AS E SHEETS@6TH MAR1,GS-12 DONALD J HASHAGEN@TSD1@MCB LEJEUNE.LTCOL DIRK R AHLE@ G 3.LTCOL JOHN E WISSLER@CEB BN, LTCOL JOHN P LOPEZ@G 4, LTCOL KEVIN L KELLEY@LAR BN1.LTCOL THOMAS F THALER@G 3,LTCOL THOMAS G BARTON@G3@2D FSSG,LTCOL WILLIAM H C ALLAHAN@TANK BN1 ,LTCOL WILLIE C JONES@6TH MAR1, MAJ BRIAN J HEARNSBERGER@C G, MAJ JEFFERY E DEAROL PHOLAR BN1, MAJ JOHN T HORNEYOTSD10MCB LEJEUNE, MAJ JOSEPH F AUGUS TINE III@CEB BN,

MAJ KEVIN J HAGENBUCH@10TH MAR5, MAJ MICHAEL R RICHARDS@G3@II MEF
,MAJ PAUL D GREA
TSINGER@SML CRAFT1, MAJ ROBERT R KOSID@LAR BN1, MAJ RORY E TALKING

TSINGER@SML CRAFT1, MAJ ROBERT R KOSID@LAR BN1, MAJ RORY E TALKING TON@6TH MAR1, MAJ

STEVE PATTERSON@G 3

Bcc: From:

LTCOL LAWRENCE D NICHOLSON@G 3@2D MAR DIV re: fwd: REQUEST FOR BRIDGE COMPANY SUPPORT Monday, November 24, 1997 13:34:07 EST

Date: Monday, Nove Attach: ATTRIBS.BND

Attach: Certify:

Subject:

N

Priority:

Normal

Defer until: Expires:

Forwarded by:

GENTLEMEN-- WE ARE REQUESTING THAT THE RIVER CROSSING OCCUR FROM 1100-1500 TUESDAY DEC 16 1997. WE HAVE COORDINATED THESE TIMES WITH THE FSSG. THESE ARE THE HOURS WE ARE ASKING FOR THE (ICW) TO BE CLOSED. THE CROSSING MAY ONLY TAKE HALF OF THIS TIME (OR LESS), BUT THIS IS WHAT WE ARE REQUESTING BASED UPON A WORST CASE SCENARIO.. WE BELIEVE THAT BECAUSE IT IS A WEEKDAY IN DECEMBER, THERE WILL NOT BE MUCH BOAT TRAFFIC ON THE ICW. THIS 4 HOUR BLOCK DOES NOT INCLUDE CONSTRUCTION TIME-- BECAUSE DURING MOST OF THE BRIDGE CONSTRUCTION TIME- BOATS CAN STILL PASS. THE FOUR HOUR BLOCK IS DEFINED AS "THAT TIME IN WHICH THE RIVER IS CLOSED TO THE PASSAGE OF ALL WATERCRAFT CROSS TRAFFIC". IF ANY PORTION OF THE CONSTRUCTION TIME CLOSES THE RIVER- IT WILL COUNT AGAINST OUR 4 HOUR BLOCK. AGAIN TO UNDERSCORE----WE ARE ONLY MOVING 4 TANKS, A SECTION OF TOW HMMVW'S, AND 17 LAV'S ACROSS THE ICW RIBBON BRIDGE, SO IT MAY NOT TAKE MUCH TIME AT ALL. PLEASE CALL IF THERE ARE ANY QUESTIONS---NICHOLSON

Original Text From LTCOL GARY R OLES@G 3@2D MAR DIV, on 11/24/97 13:13: Larry,

Thought this would interest you.... Gary

From GS-12 DONALD J HASHAGEN@TSD1@MCB LEJEUNE, on 11/24/97 12:50 PM:
To: MAJ MARK D MCGRAW@G3@II MEF, MAJ MICHAEL R RICHARDS@G3@II MEF
Cc: MAJ JOHN T HORNEY@TSD1@MCB LEJEUNE, MAJ JEFFREY E LISTER@G 3@2D MAR DIV,
LTCOL GARY R OLES@G 3@2D MAR DIV

TO:

LICOL GARY R OLESGG 3

CONTIMATINEW E TRAVISCEE BN.CAPT RONALD A GRIDLEYCHO BN.COL INCIDENCE SET SACHTLEBENG

ES L SACHTLEBENG

C G.COL LEE F LANGECHO BN.COL ROBERT B.NELLERGGGGIL MET.COL INF

AS E SHEETSGGTH

MART GS 12 DONALD J HASHAGENGISDIGMCB LEJEUNE, LICOL DIRK R ARE
G 3.LICOL JOHN E

WISSLERGCEB BN.LICOL JOHN P LOPEZGG 4.LICOL KEVIN L KELLEYGLAP

BNI.LICOL THOMAS

F THALERGG 3.LICOL THOMAS G BARTONGGGGDD FSSG.LICOL WILLIAM R

ALLAHANGTANK BNI

LICOL WILLIE C JONESGGTH MARI.MAJ BRIAN J HEARNSBERGERGC G.MAJ

JEFFERY E DEAROL

PHOLAR BNI.MAJ JOHN T HORNEYGISDIGMCB LEJEUNE, MAI JOSEPH F AUGL

TINE_IIT@CEB BN,
MAJ KEVIN J HAGENBUCH@10TH MARS,MAJ MICHAEL R RICHARDS@G3@II HUF
.MAJ PAUL D GREA

MAJ PAUL D GREA TSINGER®SML CRAFTI, MAJ ROBERT R KOSID®LAR BN1. MAJ RORY E TALLING Tongeth mari, maj

STEVE PATTERSONOG

Bcc: From:

LTCOL LAWRENCE D NICHOLSONGG 302D MAR DIV re: fwd: REQUEST FOR BRIDGE COMPANY SUPPORT Mantay November 24, 1937 13334307 EST

ATTRIBS.BN

Attach: A

ioritx: Norma

Expirest

Subject:

Forwarded by:

BENILEMEN - WE ARE REQUESTING THAT THE RIVER CROSSING OCCUR FROM 1100-150 TUESDAY DEC 16 1997. WE HAVE COORDINATED THESE TIMES WITH THE FSSG. THESE ARE HOURS WE ARE ASKING FOR THE (ICW) TO BE CLUSED. THE CROSSING MAY SALE HALF OF THIS TIME (OR LESS), BUT THIS IS WHAT WE ARE REQUESTING BASED UPON A WORST CASE SCENARIO. WE BELIEVE THAT BECAUSE IT IS A WEEKDA. IN DECEMBER, THERE WILL NOT BE MUCH BOAT TRAFFIC ON THE ICW. THIS 4 HOUR BLOCK DOES NOT INCLUDE CONSTRUCTION TIME BOATS CAN STILL PASS. THE FOUR HOUR BLOCK IS DEFINED AS "THAT TIME IN WHICH THE RIVER IS CLOSED TO THE PASSAGE OF ALL WATERCRAFT CROSS TRAFFIC". IF ANY PORTION OF THE CONSTRUCTION TIME CLOSES THE RIVER OF ALL UNDERSCORE. THE FOUR HOWWAYS. AGAIN TO SALE AND AND AND AND AND AND THE ARE ONLY MOVING 4 TANKS, A SECTION OF TOW HMMVWYS. AND AND AND SACROSS THE ICW RIBBON BRIDGE. SO IT MAY: NOT TAKE MUCH TIME AT ALL PLEME CALL IF THERE ARE ANY QUESTIONS—NICHOLSON.

original Text

From LTCOL GARY R OLFERG 3020 MAR DIV. TO 11/14/27 13 13:

thought this would interest you ... Gary

ITOM GS-12 DONALD I HASHAGENGTSDIGNCE LEIEUNF OF 11.24 9, 12 50 FM.
TO MAT MARK D MIGRAUGESELL MEF. MAJ MICHAEL K RICHARDSGGSGIL MEF.
CC: MAJ JOHN T HORNEY@TSDIGNCE LEJEUNE, MAJ JEFFREY E LISTERGG 302D MAR DIV
LTCOL GARY R OLESGG 302D MAR DIV

GENTLEMEN,

DON'T KNOW WHO AT II MEF G-3 IS HANDLING THE REQUEST ADDRESSED IN CG 2D MARDIV

MESSAGE DTG 210310Z, BUT IF MCB IS TO REQUEST CLOSURE OF THE AIWW IT NEEDS TO

BE DONE TODAY. DON'T KNOW IF THE COAST GUARD WILL APPROVE IT AS THEY REQUIRE

AT LEAST 90 DAYS NOTICE. HAVE GOTTEN A FEW APPROVED UNDER 90 DAYS, BUT AS

LATE THEY HAVE COMPLAINED. THE MESSAGE REQUESTS A 4 HOUR BLOCK BTWN 1200 15 DEC AND 16 DEC. COAST GUARD REQUIRES ACTUAL TIMES OF CLOSURE TO ALLOW THEM TO REGULATE BARGE TRAFFIC. IS MCB TO BE TASKED TO REQUEST CLOSURE OF THE AIWW?

ANY HELP YOU COULD PROVIDE WOULD BE APPRECIATED.

DON

GENTLEMEN,

DON'T KNOW WHO AT II MEE 3:3 IS HANDLING THE REQUEST ADDRESSED IN CG 2D

MARPLY

MARPLY

MESSAGE DIG 210310Z, BUT IF MCB IS TO PEOUPST CLOSURE OF THE AIWW IT NEEDS

TO

BE LONE TODAY DON'T KNOW IF THE COAST GUARD WILL APPROVE IT AS THEY

AT LEAST 90 DAYS NOTICE. HAVE GOTTEN A FEW APPROVED UNDER 90 DAYS, BUT AS

OF

LATE THEY HAVE COMPLAINED. THE MESSAGE REQUESTS A 4 HOUR BLOCK BIWN 1200 15

DEC AND 16 DEC. COAST GUARD REQUIRES ACTUAL TIMES OF CLOSURE TO ALLOW THEM

TO REGULATE BARGE TRAFFIC. IS MCB TO BE TASKED TO REQUEST CLOSURE OF THE

ATWW?

ANY HELP YOU COULD PROVIDE WOULD BE APPRECIATED.

DON

To: LTCOL GARY R OLES@G 3

CC: CAPT MATTHEW E TRAVIS@CEB BN, CAPT RONALD A GRIDLEY@HQ BN, COL JAM

ES L SACHTLEBEN®

C G, COL LEE F LANGE@HQ BN, COL ROBERT B NELLER@G3@II MEF, COL THOM

AS E SHEETS@6TH

MAR1,GS-12 DONALD J HASHAGEN@TSD1@MCB LEJEUNE,LTCOL DIRK R AHLE@

G 3, LTCOL JOHN E

WISSLER@CEB BN.LTCOL JOHN P LOPEZ@G 4.LTCOL KEVIN L KELLEY@LAR

BN1, LTCOL THOMAS

F THALER@G 3,LTCOL THOMAS G BARTON@G3@2D FSSG,LTCOL WILLIAM H C

ALLAHAN@TANK BN1

,LTCOL WILLIE C JONES@6TH MAR1, MAJ BRIAN J HEARNSBERGER@C G, MAJ

JEFFERY E DEAROL

PHOLAR BN1, MAJ JOHN T HORNEYOTSD10MCB LEJEUNE, MAJ JOSEPH F AUGUS

TINE_III@CEB BN,

MAJ KEVIN J HAGENBUCH@10TH MAR5, MAJ MICHAEL R RICHARDS@G3@II MEF

, MAJ PAUL D GREA

TSINGER@SML CRAFT1, MAJ ROBERT R KOSID@LAR BN1, MAJ RORY E TALKING

TON@6TH MAR1,MAJ

STEVE PATTERSON@G 3

Bcc:

From: LTCOL LAWRENCE D NICHOLSON@G 3@2D MAR DIV
Subject: re: fwd: REQUEST FOR BRIDGE COMPANY SUPPORT

Date:

Monday, November 24, 1997 13:34:07 EST

Attach:

ATTRIBS.BND

Certify:

N

Priority:

Normal

Defer until:

Expires:

Forwarded by:

GENTLEMEN-- WE ARE REQUESTING THAT THE RIVER CROSSING OCCUR FROM 1100-1500 TUESDAY DEC 16 1997. WE HAVE COORDINATED THESE TIMES WITH THE FSSG. THESE ARE THE HOURS WE ARE ASKING FOR THE (ICW) TO BE CLOSED. THE CROSSING MAY ONLY TAKE HALF OF THIS TIME (OR LESS), BUT THIS IS WHAT WE ARE REQUESTING BASED UPON A WORST CASE SCENARIO.. WE BELIEVE THAT BECAUSE IT IS A WEEKDAY IN DECEMBER, THERE WILL NOT BE MUCH BOAT TRAFFIC ON THE ICW. THIS 4 HOUR BLOCK DOES NOT INCLUDE CONSTRUCTION TIME-- BECAUSE DURING MOST OF THE BRIDGE CONSTRUCTION TIME- BOATS CAN STILL PASS. THE FOUR HOUR BLOCK IS DEFINED AS "THAT TIME IN WHICH THE RIVER IS CLOSED TO THE PASSAGE OF ALL WATERCRAFT CROSS TRAFFIC". IF ANY PORTION OF THE CONSTRUCTION TIME CLOSES THE RIVER- IT WILL COUNT AGAINST OUR 4 HOUR BLOCK. AGAIN TO UNDERSCORE----WE ARE ONLY MOVING 4 TANKS, A SECTION OF TOW HMMVW'S, AND 17 LAV'S ACROSS THE ICW RIBBON BRIDGE, SO IT MAY NOT TAKE MUCH TIME AT ALL. PLEASE CALL IF THERE ARE ANY QUESTIONS---NICHOLSON

Original Text

From LTCOL GARY R OLES@G 3@2D MAR DIV, on 11/24/97 13:13:

Larry,

Thought this would interest you.... Gary

From GS-12 DONALD J HASHAGEN@TSD1@MCB LEJEUNE, on 11/24/97 12:50 PM:
To: MAJ MARK D MCGRAW@G3@II MEF, MAJ MICHAEL R RICHARDS@G3@II MEF
Cc: MAJ JOHN T HORNEY@TSD1@MCB LEJEUNE, MAJ JEFFREY E LISTER@G 3@2D MAR DIV,
LTCOL GARY R OLES@G 3@2D MAR DIV

LICOL GARY R OLES@G 3

CAPT MATTHEW E TRAVISOCEB BN, CAPT RONALD A GRIDLEYOHG BN, COL

G.COL LEE F LANGEGHO BN.COL ROBERT & NELLEROG3011 MEF COL

MARI, GS-12 DONALD I HASHAGEN@TSDI@NCB LEJEUNE, LICOL DIRK R AHL

WISSLERGCER BN LTCOL JOHN P LOPEZGG 4 LTCOL KEVIN L KELLFYGLA G 3,LTCOL JOHN E

F THALERGG 3, LICOL THOMAS G BARTON@G3@2D FSSG, LICOL WILLIAM H BNI, LICOL THOMAS

LICOL WILLIE C JONESOCH MARI MAJ BRIAN J HEARNSBERGEROC G MA ALLAHAN@IANK BNI

PHOLAR BNI, MAJ JOHN I HORNEYOTSDIOMCB LEJEUNE, MAJ JOSEPH E AUGUS

MAJ KEVIN J HAGENBUCH@10TH MARS, MAJ MICHAEL R RICHARDS@G3@II M

TONGS TH MART, MAJ SINGEROSML CRAFIL, MAJ ROBERT R KOSIDOLAR BNI, MAJ RORY E TA

STEVE PATTERSONGG 3

TO: FWG: REQUEST FOR BRIDGE COMPANY SUPPORT LIOW: LICOL LAWRENCE D MICHOLSONGG 302D MAR DIV

Monday, November 24, 1997 13:34:07 EST

ATTRIBS BND

PLIOTICAS Normal

EXPILES:

WATERCRAFT CROSS TRAFFIC", IF ANY PORTION OF THE CONSTRUCTION TIME CLOSES THE RIVER- IT WILL COUNT AGAINST OUR 4 HOUR BLOCK, AGAIN TO DEFINED AS "THAT TIME IN WHICH THE RIVER IS CLOSED TO THE PASSAGE OF ALL BRIDGE CONSTRUCTION TIME- BOATS CAN STILL PASS. THE FOUR HOUR BLOCK IS BLOCK DOES NOT INCLUDE CONSTRUCTION TIME -- BECAUSE DURING MOST OF THE IN DECEMBER, THERE WILL NOT BE MUCH BOAT TRAFFIC ON THE ICW, THIS 4 HOUR BASED UPON A WORST CASE SCENARIO . WE BELIEVE THAT BECAUSE IT IS A WEEKDAY ONLY TAKE HALF OF THIS TIME (OR LESS), BUT THIS IS WHAT WE ARE REQUESTING THE HOURS WE ARE ASKING FOR THE (ICW) TO BE CLOSED. THE CROSSING MAY TUESDAY DEC 16 1997. WE HAVE COORDINATED THESE TIMES WITH THE FEEG. THESE GENTLEMEN -- WE ARE REQUESTING THAT THE RIVER CROSSING OCCUR FROM 1100-1500

17 LAV'S ACROSS THE ICW RIBBON BRIDGE, SO IT MAY NOT TAKE MUCH TIME AT ALL PLEASE CALL IF THERE ARE ANY QUESTIONS---NICHOLSON UNDERSCORE -----WE ARE ONLY MOVING 4 TANKS, A SECTION OF TOW HMMVW'S.

Original Text

LICOL GARY R OLES@G 3@2D MAR DIV ST MAJ JOHN I HORNEY@ISDI@MCB LEJEUNE, MAJ JEFFREY E LISTER@G 302D MAR DI To: MAJ MARK D MCGRAW@G3@II MEF, MAJ MICHAEL R RICHARDS@G3@II MEF From GS-12 DONALD J HASHAGEN@TSD10MCB LEJEUNE, on 11/24/97 12:50 PM:

GENTLEMEN,
DON'T KNOW WHO AT II MEF G-3 IS HANDLING THE REQUEST ADDRESSED IN CG 2D
MARDIV
MESSAGE DTG 210310Z, BUT IF MCB IS TO REQUEST CLOSURE OF THE AIWW IT NEEDS
TO
BE DONE TODAY. DON'T KNOW IF THE COAST GUARD WILL APPROVE IT AS THEY
REQUIRE
AT LEAST 90 DAYS NOTICE. HAVE GOTTEN A FEW APPROVED UNDER 90 DAYS, BUT AS
OF
LATE THEY HAVE COMPLAINED. THE MESSAGE REQUESTS A 4 HOUR BLOCK BTWN 1200 15
DEC AND 16 DEC. COAST GUARD REQUIRES ACTUAL TIMES OF CLOSURE TO ALLOW THEM
TO REGULATE BARGE TRAFFIC. IS MCB TO BE TASKED TO REQUEST CLOSURE OF THE
AIWW?

ANY HELP YOU COULD PROVIDE WOULD BE APPRECIATED.

DON

1.

GENTLEMEN.

DON'T KNOW WHO AT IT MEL G-3 IS HANDLING THE REQUEST ADDRETSED IN CG 2D

MARDIV

MARDIV MESSAGE DIG 210310Z, BUT IF MCB IS TO REQUEST CLOSURE OF THE NIWW IT NEED TO TO

BE DONE TODAY, DON'T KNOW IF THE COAST GUARD WILL APPROVE IT AS THEY REQUIRE

AT LEAST 90 DAYS NOTICE. HAVE GOTTEN A FEW APPROVED UNDER 90 DAYS. BUT AS

LATE THEY HAVE COMPLAINED. THE MESSAGE REQUESTS A 4 HOUR BLOCK BIWN 1200 15 DEC AND 16 DEC. COAST GUARD REQUIRES ACTUAL TIMES OF CLOSURE TO ALLOW THEM TO REGULATE BARGE TRAFFIC. IS MCB TO BE TASKED TO REQUEST CLOSURE OF THE

ANY HELP YOU COULD PROVIDE WOULD BE APPRECIATED.

иод

To:

MAJ MARK D MCGRAW@G3@II MEF

Cc:

MAJ MICHAEL R RICHARDS@G3@II MEF MAJ JOHN T HORNEY@TSD1@MCB LEJEUNE MAJ JEFFREY E LISTER@G 3@2D MAR DIV

LTCOL GARY R OLES@G 3@2D MAR DIV

Bcc:

From:

GS-12 DONALD J HASHAGEN@TSD1@MCB LEJEUNE

Subject: REQUEST FOR BRIDGE COMPANY SUPPORT

Monday, November 24, 1997 12:50:24 EST

Date: Attach:

Certify:

V

Priority:

Normal

Defer until:

Expires:

Forwarded by:

GENTLEMEN,

DON'T KNOW WHO AT II MEF G-3 IS HANDLING THE REQUEST ADDRESSED IN CG 2D MARDIV MESSAGE DTG 210310Z, BUT IF MCB IS TO REQUEST CLOSURE OF THE AIWW IT NEEDS TO BE DONE TODAY. DON'T KNOW IF THE COAST GUARD WILL APPROVE IT AS THEY REQUIRE AT LEAST 90 DAYS NOTICE. HAVE GOTTEN A FEW APPROVED UNDER 90 DAYS, BUT AS OF LATE THEY HAVE COMPLAINED. THE MESSAGE REQUESTS A 4 HOUR BLOCK BTWN 1200 15 DEC AND 16 DEC. COAST GUARD REQUIRES ACTUAL TIMES OF CLOSURE TO ALLOW THEM TO REGULATE BARGE TRAFFIC. IS MCB TO BE TASKED TO REQUEST CLOSURE OF THE AIWW?

ANY HELP YOU COULD PROVIDE WOULD BE APPRECIATED.

DON

MAJ MARK D MCGRAW@G3@II MEF

MAJ MICHAEL R RICHARDS@G3@II MEF

MAJ JOHN T HORNEY@TSDI@MCB LEJEUNE

MAJ JEFFREY E LISTER@G 3@2D MAR DIV

LICUL GARY R OLES@G 3@2D MAR DIV

Bcc: From: Subject: Date:

GS-12 DONALD J HASHAGENØTSD10MCB LEJEUNE REQUEST FOR BRIDGE COMPANY SUPPORT Monday, November 24, 1997 12:50:24 EST

Attach:

Normal

Certify: Priority: Defer until:

Expires: Forwarded by:

GENTLEMEN,

DON'T KNOW WHO AT II MEE G-3 IS HANDLING THE REQUEST ADDRESSED IN CG 2D MARBIV MESSAGE DTG 210310Z, BUT IF MCB IS TO REQUEST CLOSURE OF THE ALWW IT NEEDS TO BE DONE TODAY. DON'T KNOW IF THE COAST GUARD WILL APPROVE IT AS THEY REQUIRE AT LEAST 90 DAYS NOTICE. HAVE GOTTEN A FEW APPROVED UNDER 90 DAYS, BUT AS OF LATE THEY HAVE COMPLAINED. THE MESSAGE REQUESTS A 4 HOUR BLOCK BIWN 1200 IS DEC AND 16 DEC, COAST GUARD REQUIRES ACTUAL TIMES OF CLOSURE TO ALLOW THEM ID REGULATE BARGE TRAFFIC. IS MCB TO BE TASKED TO REQUEST CLOSURE OF THE ALWY?


ANY HELP YOU COULD PROVIDE WOULD BE APPRECIATED.

PTTUZYUW RUCKSAA0002 1041300-UUUU--RUCKSAA. ZNR UUUUU P 141402Z APR 98 ZYB FM CG MCB CAMP LEJEUNE NC//T30/T31/T32// TO COGARD MSO WILMINGTON NC//JJJ// INFO COMMARFORLANT//G-3// CG II MEF//G-3// CG SECOND MARDIV//G-3/G-4// CG SECOND FSSG//G-3// TENTH MAR//S-3// EIGHTH ENGRSPTBN//S-3// SECOND TKBN//S-3// COMCOGARDGRU FT MACON NC//OPS// COGARD STA SWANSBORO NC//FS// COGARD STA WRIGHTSVILLE BEACH NC//FS// CDRUSAED WILMINGTON NC//CO// BT UNCLAS //N01500// MSGID/GENADMIN/CG MCB CAMLEJ NC/T30/T31/T32// SUBJ/REQUEST FOR TEMPORARY CLOSURE OF THE ATLANTIC INTRACOASTAL /WATERWAY (AIWW) // REF/A/RMG/CG MCB CAMLEJ/011403ZAPR98// REF/B/EMAIL/2DMARDIV/13APR98// NARR/REF A IS A REQUEST TO TEMPORARILY CLOSE THE AIWW. REF B IS A REQUEST TO CHANGE TEMPORARY CLOSURE DATE. // POC/D. J. HASHAGEN/GS-12/DEPBRCO/-/TEL: DSN 751-2102/-/TEL:COML 910-451-2102// RMKS/1. REF IS A REQUEST TO INTERMITTENTLY CLOSE THE AIWW IN SUPPORT OF TYPE COMMANDERS AMPHIBIOUS TRAINING (TCAT 98-2) TO ALLOW 8TH ENGR SPT BN TO RAFT TANKS AND WHEELED VEHICLES ACROSS THE AIWW ON 18 MAY 98. REF B IS A REQUEST TO CHANGE THE CLOSURE DATE TO 17 MAY 98 TO ALLOW THE RETURN OF THE USS GUAM (LPH-9) TO YORKTOWN, VA ON 20 MAY 98.

2. CHANGED DATES AND TIMES ARE AS FOLLOWS:

DATE 17 MAY 98 TIME 0900-1500 AREAS AFFECTED
BETWEEN LAT 34 DEGREES
33' 40.02" N, LONG 77
DEGREES 17' 12.39" W AND
LAT 34 DEGREES 33' 43.26" N,
LONG 77 DEGREES 17' 12.47"
W. DURING PERIODS WHEN NO
RAFTING OPERATIONS ARE
TAKING PLACE, THE AIWW WILL
BE OPENED TO WATERBORNE
TRAFFIC.

1 OF 2




3. RANGE CONTROL WILL PROVIDE NAVY SAFETY BOATS DURING AIWW OPERATIONS TO REGULATE BOAT TRAFFIC DURING OPEN AND CLOSED PERIODS.

4. REGRET THE SHORT NOTICE AND INCONVENIENCE.//

BT #0002 NNNN

*** MDS office codes that have received this message: ***

BCOS	BEMD	BEMD1	MANP	MANP5
MANP6	PERS	T	T01	T02
T03	T04	T10	T11	T12
T13	T14	T15	T20	T21
T22	T23	T24	T30	T31
T32	T33	T40	T41	T42
T50	T51	T52	T53	T54
T55	T56	T60	T61	T62
T63	T64	TRNG	TRNG1	




```
PTTUZYUW RUCKSAA0003 0921500-UUUU--RUCKSAA.
ZNR UUUUU
P 011403Z APR 98 ZYB
FM CG MCB CAMP LEJEUNE NC//T30/T31/T32//
TO COGARD MSO WILMINGTON NC
INFO COMMARFORLANT//G-3//
CG II MEF//G-3//
CG SECOND MARDIV//G-3/G-4//
CG SECOND FSSG//G-3//
TENTH MAR//S-3//
EIGHTH ENGRSPTBN//S-3//
SECOND TKBN//S-3//
COMCOGARDGRU FT MACON NC//OPS//
COGARD STA SWANSBORO NC//FS//
COGARD STA WRIGHTSVILLE BEACH NC//FS//
CDRUSAED WILMINGTON NC//CO//
BT
UNCLAS
       //N01500//
MSGID/GENADMIN/CG MCB CAMLEJ NC/T30/T31/T32//
SUBJ/REQUEST FOR TEMPORARY CLOSURE OF THE ATLANTIC INTRACOASTAL
/WATERWAY (AIWW) //
REF/A/EMAIL/CG 2DMARDIV/980401//
AMPN/REF A IS A REQUEST TO TEMPORARILY CLOSE THE AIWW.//
POC/D. J. HASHAGEN/GS-12/DEPBRCO/-/TEL: DSN 751-2102/-
/TEL:COML 910-451-2102//
RMKS/1. REQUEST PERMISSION TO INTERMITTENTLY CLOSE THE AIWW IN
SUPPORT OF TYPE COMMANDERS AMPHIBIOUS TRAINING (TCAT 98-2) TO ALLOW
8TH ENGR SPT BN TO RAFT TANKS AND WHEELED VEHICLES ACROSS THE AIWW.
    DATES AND TIMES FOR REQUESTED CLOSURES ARE AS FOLLOWS:
   DATE
                      TIME
                                         AREAS AFFECTED
    18 MAY 98
                      0900-1500
                                         BETWEEN LAT 34 DEGREES
                                         33' 40.02" N, LONG 77
                                         DEGREES 17' 12.39" W AND
                                         LAT 34 DEGREES 33' 43.26" N,
                                         LONG 77 DEGREES 17' 12.47"
                                             DURING PERIODS WHEN NO
                                         RAFTING OPERATIONS ARE
                                         TAKING PLACE, THE AIWW WILL
                                         BE OPENED TO WATERBORNE
                                         TRAFFIC.
   RANGE CONTROL WILL PROVIDE NAVY SAFETY BOATS DURING AIWW
```

OPERATIONS TO REGULATE BOAT TRAFFIC DURING OPEN AND CLOSED PERIODS.

3. REGRET THE SHORT NOTICE AND INCONVENIENCE.//
BT


#0003

1 OF 2



PTTUZYUW RUCKSAA0003 3521200-UUUU--RUCKSAA. ZNR UUUUUU P 181403Z DEC 98 ZYB FM CG MCB CAMP LEJEUNE NC//TE&O// TO COGARD MSO WILMINGTON NC INFO COMMARFORLANT//G3// CG II MEF//G-3// CG SECOND MARDIV//G-3T// CG SECOND FSSG//G-3T// SECOND CBTENGRBN//S-3// EIGHTH ENGRSPTBN//S-3// SIXTH MAR//S-3// SECOND ASLTPHIBBN//S-3// COMCOGARDGRU FT MACON NC//OPS// COGARD STA WRIGHTSVILLE BEACH NC//FS// CDRUSAED WILMINGTON NC//CO// BT UNCLAS //N01500// MSGID/GENADMIN/CG MCB CAMLEJ NC/BRCO// SUBJ/REQUEST FOR TEMPORARY CLOSURE OF THE ATLANTIC INTRACOASTAL /WATERWAY (AIWW)// POC/D. J. HASHAGEN/GS-12/DEPBRCO/-/TEL:DSN 484-2102 /TEL:DSN 484-5803/TEL:COML 910-451-2102/TEL:COML 910-451-5803// RMKS/1. REQUEST PERMISSION TO INTERMITTENTLY CLOSE THE AIWW TO FIRE INERT LINE CHARGES AND ERECT A CONTINUOUS SPAN BRIDGE IN SUPPORT OF TYPE COMMANDERS AMPHIBIOUS TRAINING (TCAT 1-99). DATES AND TIMES FOR REQUESTED CLOSURES ARE AS FOLLOWS: DATE TIME AREAS AFFECTED 9 FEB 99 0700-0900 RANGE FAN FOR INERT LINE CHARGES IS BETWEEN LAT 34 DEGREES 33'42" N, LONG 77 DEGREES 17'15" W AND LAT 34 DEGREES 32'47" N. LONG 77 DEGREES 19'15" W. NOTE: THE FIRING OF THE INERT LINE CHARGES IS CONTINGENT UPON THE AMPHIBIOUS LANDING. DURING LIVE FIRING, THE AIWW WILL BE CLOSED FOR 30 MINUTE PERIODS WITHIN THE REQUESTED TWO HOURS. BRIDGE COMPANY, 8TH ENGR SPT 9 FEB 99 0700-1130 1230-1630 BN, WILL ERECT A CONTINUOUS SPAN BRIDGE BETWEEN LAT 34 DEGREES 33' 29.5" N, LONG 77


1 OF 2



RTTUZYUW RUCKSAA0003 2160900-UUUU--RUCKSAA. ZNR UUUUU R 041403Z AUG 95 ZYB FM CG MCB CAMP LEJEUNE NC TO COGARD MSO WILMINGTON NC INFO CG II MEF//G-3// CG SECOND MARDIV//G-3T// CDRUSAED WILMINGTON NC//CO// SECOND CBTENGRBN//S-3// EIGHTH MAR//S-3// SECOND ASLTPHIBBN//S-3// BT UNCLAS //N01500// MSGID/GENADMIN/CG MCB CAMLEJ NC/BRCO// SUBJ/REQUEST FOR TEMPORARY CLOSURE OF THE ATLANTIC INTRACOASTAL /WATERWAY (AIWW)// POC/D. J. HASHAGEN/GS-12/DEPBRCO/-/TEL:DSN 484-2102 /TEL:DSN 484-5803/TEL:COML 910-451-2102/TEL:COML 910-451-5803// RMKS/1. REQUEST PERMISSION TO INTERMITTENTLY CLOSE THE AIWW IN SUPPORT OF TYPE COMMANDERS AMPHIBIOUS TRAINING (TCAT) 1-96. 2. A REQUIREMENT EXISTS TO CLOSE THE AIWW FOR PERIODS OF 30 MINUTES FROM 0900-1300 28, 29, 30 AND 31 OCT 95. THE AREA AFFECTED IS BETWEEN LAT 34 DEGREES 33' 42" N, LONG 77 DEGREES 17' 15"W AND LAT 34 DEGREES 32' 47"N, LONG 77 DEGREES 19' 15" W. 3. RANGE CONTROL WILL PROVIDE NAVY SAFETY BOATS TO REGULATE BOAT TRAFFIC DURING OPEN AND CLOSED PERIODS.// BT #0003 NNNN

*** MDS office codes that have received this message: ***

BADJ	BADJBL	BADJC	BADJO	BCFU
BCOS	BCOSG	BCOSS	BCOSSS	BEMD
BEMD1	BRCO	BRCO DEPUTY	BRCO SAFETY	BRCO SECRETY
BTSD	CGAIDE	DECA	MANP	MANP1
MANP2	MANP3	MANP4	MANP5	MANP6
MSDD	TRMD	TRNG	TSDDEP	TSDSEC



Memorandum

DATE: 4 Apr 65

FROM: 4+61 M J REARDON

TO: Dep Ac/s Trng

SUBJ: 1959 request of Danger Zono Reg.


Con't find my copy of our 1959 request wither. Evelored showever, is the public notice pursuemt to it.

- The copy of the 1959 request (TiO)
copy was given to CG during the
briefing on 29 march.

- Will get it back from the Aile, burn off
a copy for your rife.

Vrey-

★ U.S. GOVERNMENT PRINTING OFFICE: 1984-705-012:17808



Memorandum

DATE: 4 Apr 65

FROM: L+ G1 M J REARDON

TO: Dep Ac/s Trng

SUBJ: 1959 Request & Danger Zone Reg.

Can't find my copy of our 1959 request either. Evelored however, is the public notice pursuemt to it.

(n)

the contract product

and an later land.

Samuel and

Cal & - The copy of the 1959 request (TiO) copy was given to CG during The briefing on 29 march. - will get it back from the Acke, burn of a copy for your info. They .



U. S. ARMY ENGINEER DISTRICT, WILMINGTON
CORPS OF ENGINEERS
308 CUSTOMHOUSE
WILMINGTON, NORTH CAROLINA

SAWOP

20 August 1959

PUBLIC NOTICE

The Commanding General, Marine Corps Base, Camp Lejeune, North Carolina, has made application for revision of Danger Zone Regulations affecting navigable waters endangered by military artillery and bombing operations in the vicinity of Onslow Beach, Camp Lejeune, North Carolina.

Attached hereto are maps showing areas of danger zones together with regulations which are proposed to govern navigation within these areas. It is to be noted that inclosures 1 and 2 are proposed revisions to existing danger zone areas. Inclosure 3 is proposed to establish a new danger zone area in an area where highly sensitive, unexploded projectiles are a serious hazard to life and property.

Please advise me if you have any objections to these proposed changes in Panger Zone Regulations or if you know of any person, firm, or association that may be opposed to this action. Objections will be received at this office until 21 September 1959.

3 Incls

Maps w/regulations

MH. C. ROWLAND, JR.
Colonel, Corps of Engineers
District Engineer

Col 5
- Maj Smith (TAP) is Action Officer on AINN

etr/project.

- He staffed the to I &L + ppo and just got their

comments back. He will brief 86an Cook today.


- Both Depto basically recommended

1. proceed w/ contion

2, usue showst have TAG provide Comments.

INCl. ZE

green &



U. S. ARMY ENGINEER DISTRICT, WILMINGTON CORPS OF ENGINEERS 308 CUSTOMHOUSE WILMINGTON, NORTH CAROLINA

SAWOP

20 August 1959

PUBLIC NOTICE

The Commanding General, Marine Corps Base, Camp Lejeune, North Carolina, has made application for revision of Danger Zone Regulations affecting navigable waters endangered by military artillery and bombing operations in the vicinity of Onslow Beach, Camp Lejeune, North Carolina.


Attached hereto are maps showing areas of danger zones together with regulations which are proposed to govern navigation within these areas. It is to be noted that inclosures 1 and 2 are proposed revisions to existing danger zone areas. Inclosure 3 is proposed to establish a new danger zone area in an area where highly sensitive, unexploded projectiles are a serious hazard to life and property.

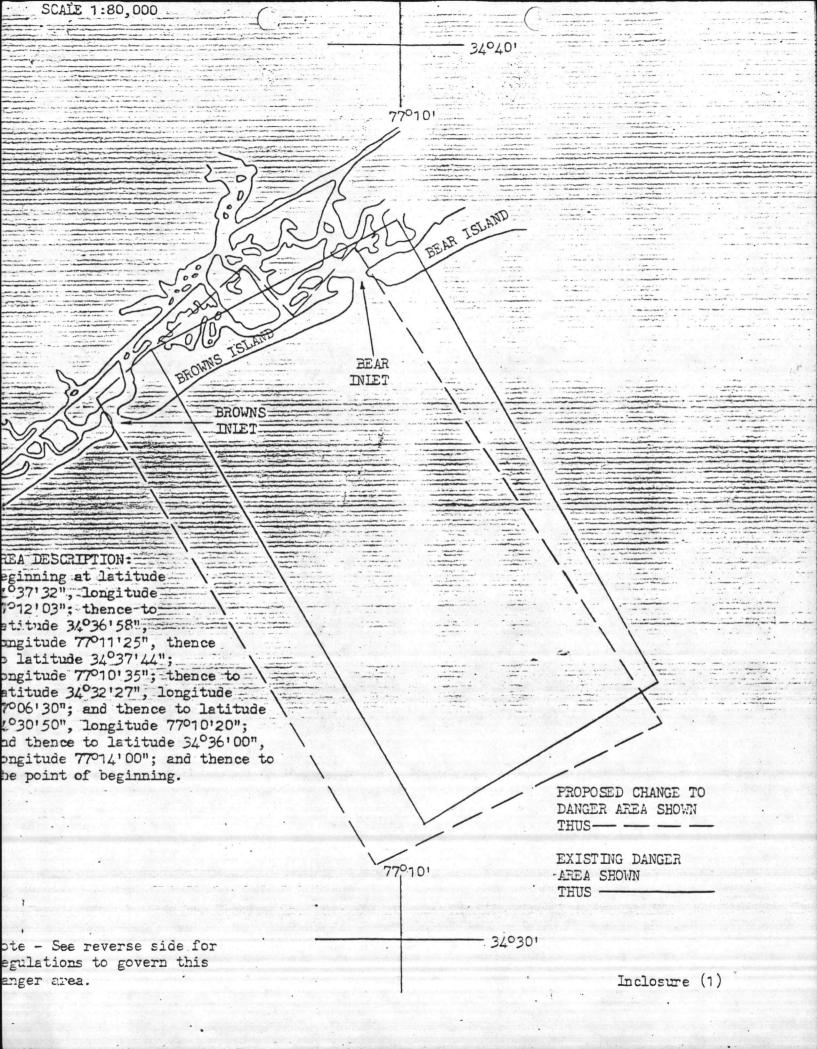
Please advise me if you have any objections to these proposed changes in Panger Zone Regulations or if you know of any person, firm, or association that may be opposed to this action. Objections will be received at this office until 21 September 1959.


Maps w/regulations

Scorand Collection may CE.
H. C. ROWLAND, JR.
Colonel, Corps of Engineers

District Engineer




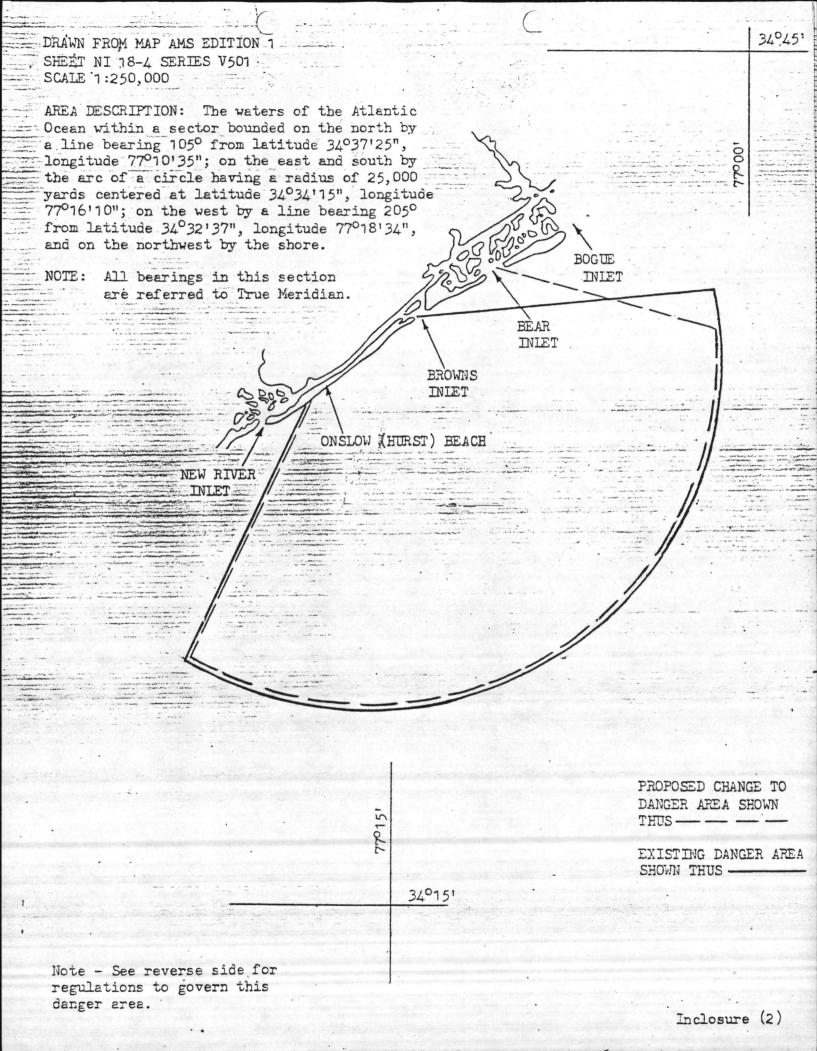





NORTH CAROLINA - Pamlico Sound, Bogue Sound, and adjacent waters - Danger area for Marine Corps operations amended as follows:

- (c) TARGET AND BOMBING AREA IN ATLANTIC OCEAN IN VICINITY OF BEAR INLET (1) The following described area will be used as a target and bombing area by Naval Aircraft: Beginning at latitude 34°37'32", longitude 77°12'03"; thence to latitude 34°36'58", longitude 77°11'25", thence to latitude 34°37'44"; longitude 77°10'35"; thence to latitude 34°32'27", longitude 77°06'30"; and thence to latitude 34°30'50", longitude 77°10'20"; and thence to latitude 34°36'00", longitude 77°14'00"; and thence to the point of beginning.
 - (2) THE REGULATIONS No person is allowed to fish nor are any boats, except boats attached to and operated by the United States Government bases in the vicinity, allowed to operate in the Target and Bombing Area as described above.
 - (3) ENFORCING AGENCY The regulations in this section shall be enforced by the Commander, Marine Corps Air Base, Cherry Point, North Carolina, or his authorized representatives.








The regulations. - (1) Sailing vessels and any watercraft having a speed of less than 5 knots shall keep clear of the closed sector at all times after notice of firing therein has been given. Vessels propelled by mechanical power at a speed greater than 5 knots may enter the sector without restriction except when the firing signals are being displayed. When these signals are displayed, vessels shall clear the closed sector immediately and no vessels shall enter such sector until the signals indicate that firing has ceased.

- (2) Firing will take place both day and night at irregular periods throughout the year. Insofar as training requirements will permit, underwater explosions will be restricted in the Atlantic Ocean sector during the periods May 1 to June 5, inclusive, and November 22 to December 15, inclusive.
- (3) Two days in advance of the day when firing in the sector is scheduled to begin, the enforcing agency will warn the public of the contemplated firing through the public press and the United States Coast Guard and the Cape Fear Pilots Association at Southport and the Pilots Association at Morehead City, North Carolina.
- ch) Towers at least 50 feet in height will be erected near the shore at the northeast and southwest limits of the Atlantic Ocean sector. On days when firing is to take place a red flag will be displayed on each of the towers marking the sector to be closed. These flags will be displayed by 8:00 a.m., and will be removed when firing ceases for the day. Suitable range markers will be erected indicating the bearings of the north and west limits of the Atlantic Ocean sector.
- (5) During the night firing red lights will be displayed on the towers and searchlights will be employed as barrier lights to enable safety observers to detect vessels which may attempt to enter the danger zone.
- (6) The regulations in this section shall be enforced by the Commanding General, Marine Corps Base, Camp Lejeune, North Carolina, and such agencies as he may designate.

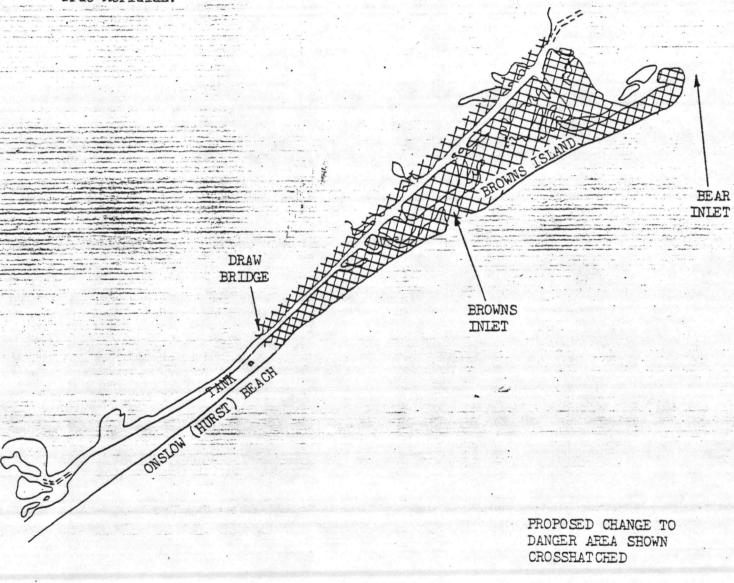


34°401

AREA DESCRIPTION: The sector of the Atlantic coast, to include all inlets, streams, bays, and water, marshes, islands, banks, and shores therein contained, bounded on the north by Bear Creek, on the East and South by the Atlantic Ocean to the meridian 77°16'20"; thence by this meridian to latitude 34°34'31"; and thence by a line bearing 44° from this point until the line intersects Bear Creek.


770101

NOTE: All bearings in this section are referred to True Meridian.



770201

34°301




ATLANTIC COAST SECTOR (Impact and danger area for aircraft bombing and cannon fires)

THE AREA. The sector of the Atlantic Coast, to include all inlets, streams, bays, and water, marshes, islands, banks, and shores therein contained, bounded on the North by Bear Creek, on the East and South by the Atlantic Ocean, to the meridian 77°16'20"; thence by this meridian to latitude 34°34'31"; and thence by a line bearing 44° from this point until the line intersects Bear Creek.

(NOTE: All bearings in this section are referred to true meridian)

THE REGULATIONS. (1) The waters included in the above areas shall be closed to navigation at all times except for through traffic proceeding along the Intracoastal Waterway or for vessels having specific authority from the Commanding General, Marine Corps Base, Camp Lejeune, North Carolina.

- (2) No vessel shall attempt to anchor or land in this area due to the presence of duds and unexploded ordnance.
- (3) The regulations in this section shall be enforced by the Commanding General, Marine Corps Base, Camp Lejeune, North Carolina, or his authorized representatives.



Public Motice dtd 20Aug59 re application by Commanding General, Marine Corps Base, Camp Lejeurs, M. C. for revision of Dangar Zone Regulations affecting navigable waters endangered by military artillery and bombing operations in the vicinity of Onslow Beach, Camp Lejeurs, North Carolina.

LIST TO RECEIVE ALL PUBLIC NOTICES RE PERMITS

WASHINGTON, D. C.

Sen. Sam J. Ervin, Jr., Senate Office Building, Washington 25, D. C. Sen. B. Everett Jordon, Senate Office Building, Washington 25, D. C. Asst. Chief of Engrs for Civil Wks, Dept of the Army, ATTN: Oprs Div, Misc Civil Wks Washington News Service, 1604 K. Street, NW
The American Waterway Operators, Inc., Suite 502, 1025 Conn. Ave., NW, Wash 6, D. C. Association of American Railroads, Transportation Bldg., Wash 6, D. C. (2)
Hydrographer, Hydrographic Office, Dept of the Navy.

RALEIGH, N. C.

Honorable Luther H. Hodges, Governor of the State of North Carolina

N. C. State Ports Authority (2)

N. C. Wildlife Resources Commission

N. C. Department of Conservation & Development

News and Observer

N. C. State Highway Commission

U. S. Dept of the Interior, Bureau of Sport Fisheries & Wildlife, Branch of River Basin Studies, 2404 Hillsboro Street

Dept of Administration Division, N. C. Department of Justice Director, N. C. Dept of Water Percures, PO Box 9392

NORFOLK, VIRGINIA

Chief Engineer, Norfolk Southern Railway Company
Esso Std Oil Co of New Jersey, Supply & Transportation Dept, 8201 Hampton Blvd, Nfk 8
Texas Company, Marine Dept., PO Box 5116, South Norfolk, Va
Southern Transportation Company, 8400 Larrymore Avenue
Norfolk, Baltimore & Carolina Line, 937 East Water Street
Dept of Commerce, US Coast & Geodetic Survey, SE Dist Hos, 102 W Olney Rd, Nfk 10
Commander, Fifth U. S. Coast Guard District

JACKSONVILLE, FLA.


Logan Diving and Salvage, 309 Consolidated Building, Jacksonville 2, Fla. Gulf Atlantic Towing Corporation, PO Box 4908, Jacksonville 1, Fla.

WILMINGTON, N. C.

N. C. State Highway Commission (6)
Parmele-Harrelson Dredging Corp., 242 Princess Street

NEW YORK, N. Y.

Continental Grain Co., 220 Produce Exchange, NY 4, NY, - ATTN: Coordination Dept. CAPTAINS CLUB, Inc., 111 East 39th Street, NY 16, NY.



International Paper Compa., Southern Kraft Division, Georgetown, South Carolina. Outboard Boating Club of America, 307 North Michigan Avenue, Chicago, Illinois. C. G. Willis, Inc., PO Box 128, Paulsboro, N. J. - ATTN: Mr. Jack Hogan.

Mr. John B. Quinn, 518 Sharpe Building, Lincoln, Nebraska.

S. C. Loveland Co Inc., 151 South Front Street, Philadelphia 6, Pennsylvania.
T. B. Hutcheson, Chief Engr., Seaborad Air Line Railroad Co., 3600 West Broad St., Richmond. Virginia.

Ben Wattenberg, Editor, RIVERS & HARBORS Magazine, 80 Lincoln Avenue, Stamford, Comm. Division Engr, USA Engr Div, S. Atlantic, PO Box 1889, Atlanta, Ga., - ATTN: SADKO. Keystone Steel Wire Company, Peoria, Illinois.


District Engineer WA Engineer District, Wilmington, H. C. Steve Wall, USA Mor Matrict, Wilmington, N. C. Commandant, U. S. Coast Oward Resignanters, Washington Z. D. C. Commandar, Service Force, US Atlantic Fleet, Dept of the Army, Washington 25, D. C. Regional Director, Fish & Wildlife Service, Dept of the Interior, Atlante, Georgia Director, Fish & Wildlife Service, Dept of the Interior, Weshington 25, D. C. Chief of Staff, USAF, Washington 25, D. C. (2) Communder, Third BS Army, Fort McPherson, Georgia Commandant, Fifth US Navel District, Korfolk 11, Virginia Rederal Aviation Agency, Segion 2, PO Box 1689, Fort Worth 1, Texas Fitheries Commissioner, Div of Commercial Fisheries, Morehead City, M. C. Board of Education, State of North Carolina, Raleigh, N. C. Commander, Serine Corps Air Bass, Cherry Point, R. C. (2) Wilmington Star-News, Wilmington, E. C. Carteret County News, Morehead City, N. C. State Port Pilot, Southport, N. C. Honorshie Graham A. Berden, House of Representatives, Washington 25, D. C. Honorable Graham A. Barden, Representative in Congress. New Bern, E. C.

CAMP LEJEURS, N. C. Commanding General, Marine Corps Base Public Mcs Officer, Marine Corps Base, ATTM: Mr. Sabella (2) Base Range Officer, Marine Corps Base, ATTM: Capt. Smith (2)

SHANSFORD, N. G. Sayor Postmester Leary Stanley Bert Tolson John Littleton, Jr. Fitzhegh Littleton John betherington J. C. Riggs Tyre Moore Hrs. Line Smith Legge th Meadows Carl Ward E. L. Williams Me R. Demnis Burns Moore Richard T. Riggs K. L. Milstead


The state of the s

Jealie K. Outhrie Dexter Buith Dr. J. P. Corbett Harry Moore Jesse T. Hoore W. C. Moore H. E. Link Craig Lisk Charlie Baker K. T. Casper Ed Milstead Edward Hurst John S. Jones E. B. Riggs Henry A. Telson Mr. A. D. Ermett, Dist Biologist, M Wildlife Resources Commission



SKEADS FERRY, N. C. Postmaster Parlie Fulcher Joe Millis Willard J. Riggs Grover Fulcher E. J. Rhodes George K. Shepard Fart Fulcher B. F. Millis James W. Lewis H. U. Justice Alton Capps Dave Millis Bert Edan Owen Jenkins --Cyrus Lewis Wilbur Shepard R. B. Lewis Clarence Phodes Odie Rhodes Id Levis Harry Lewis Lonnie Everett Arthur Everatt J. W. H111 Ollie Marine J. T. Fulcher Buck Powall Will Analey

JACKSCHVILLE, N. C. ros traster Mayor Chairman, Bd of Co. Com, Onslow County G. Z. Manitsby Ramon H. Askew E. W. Summersill H. E. Day Secretary, Chamber of Commerce Pender V. Capps Agent, Standard 011 Company Agent, The Texas Company Deily News Mr. J. T. Greshem, Attorney at Lew Mr. Carl Venters W. F. Justice, Clark of Court, Onslow Co.



The Honorable Arien Specter United States Senate Washington, DC 20510


Dear Senator Spector:

The following information is provided in response to your inquiry on behalf of Mr. Byard Bridge who, in his letter dated 17 February 1985, expressed concern with the cluster of the Atlantic intracoastal Waterway for routine training purposes in the vicinity of Camp Lejeune.

hir. Bridge outlined certain inconveniences he experienced navigating to and from Fiorida, in particular the practice of closing the Waterway in the vicinity of Camp Lejeune during live firing out to sea over the Waterway. He states the Marine Corps does not breadcast the closings on marine band radio, and there is a "conspiracy of silence" among the U.S. Coast Guard, U.S. Army Corps of Engineers, and Camp Lejeune concerning the closings. He also characterizes the closings as "unscheduled" and suggests plans to close the Waterway for two and four hour periods will exacerbate matters. He refers to the sizable territory owned by the Marine Corps between Virginia and Fierida and sake why our training cannot take place elsewhere, and he resemmends curtailing rather than expanding our use of the Waterway.

Marine Corps Base, Camp Lejeune is the world's most complete amphibious training base and the home of the Second Marine Division. Due in part to the ability to train with live ammunition on Camp Lejeune's ranges, Marines stationed here develop combat arms techniques which enable them to carry out their national defense responsibilities worldwide. As the Commanding General of Marine Corps Base, Camp Lejeune, my responsibilities include the efficient management of our many training ranges in a manner which ensures mission accomplishment, safety and environmental protection and which balances the competing needs and expectations of the general public.

The Atlantic intracoastal Waterway in the Camp Lejoune vicinity separates the mainland from the tidal marshes and barrier Islands. For four and one-half miles the Waterway actually crosses a training range used for live firing exercises for ever forty years. This is the portion which occasionally closes for one hour periods as a safety measure for the general public. At present, no boat is delayed longer than one hour while traveling the Waterway, and unrestricted travel is permitted on the Waterway during men-military use. Mr. Bridge's impression of a "conspiracy of silence" among the Marine Corps, Army Corps of Engineers and Coast Guard is inaccurate. Every reasonable effort is made to publish the notice of the closings well in advance of the actual date. The Corps of Engineers! Notice to Mariners is sent to between 5,500 and 6,000 addressees weekly along the East Coast between Maine and Florida. The Coast Guard Group, Fort Macon, North Carolina, broadcasts on marino band channel 16 three times each day advising boaters to switch to channel 22 for detailed information on Waterway closings and other range uses. Swans Point Marina in Speads Ferry, North Carolina, has closing notices available to the public on a



daily basis, as do numerous other marinas along the Waterway. Individuals may also obtain information on range uses and waterway closings by calling (804) 827-9225 or by writing the Commander, 5th Coast Guard District, Federal Building, 431 Crawford Street, Portsmouth, Virginia 23705. Rather than being "unscheduled," these closings are well planned and coordinated with other agencies and individuals having an interest in the Waterway.

I am considering a request to the Director, Wilmington District, U.S. Army Corps of Engineers to close the Waterway for periods of two and four hours in order to achieve more cost effective training when our larger mechanized systems, such as tanks and amphibious assault vehicles, are firing live ammunition. If this alternative is implemented, matters would not necessarily be made "worse," as Mr. Bridge suggests, as longer periods of closure would be implemented tess frequently than current practice, would occur at predictable hours, and would avoid seasonal peak uses of the Waterway. Moreover, the added cost effectiveness of the training under these conditions would save the taxpayer significant sums.

There are a number of Marine Corps installations on the East Coast. Each of them is, however, much smaller than Camp Lejeune, already intensively utilized, and unsuitable for the development of the type of artillery and tank gunnery ranges located here. Camp Lejeune is the only Marine Corps facility capable of meeting virtually all of the training needs of the Fleet Marine Force on the Atlantic Coast. Even if other Marine Corps facilities were available for training, the cost of moving men and materiel to those facilities would be prohibitive.


Finally, in regard to Mr. Bridge's suggestion that our use of the Waterway restricts commerce on navigable waters of the United States in a way the Congress never intended, it is relevant to note Title 33 U.S. Code §3 specifically provides for regulations which prevent injuries from target practice on navigable waters such as the Atlantic intracoastal Waterway as being in the interest of national defense. There are approximately 76 published danger zones on navigable waters published in 33 Code of Federal Regulations, Part 204, and they include portions of such bodies of water as Delaware Bay, Chesapeake Bay, the Petomac River, Lake Michigan and both the Atlantic and Pacific Oceans.

As montioned above, my primary responsibility is to ensure facilities of this installation are available to train Fiest Marine Forces for combat. Nevertheless, by closing the Waterway only occasionally is a manner which provides notice to interested mariners, I intend to strike a reasonable balance between the conduct of efficient training operations, the safety of all concerned, and the interests of citizens traveling the Waterway. I regret Mr. Bridge's sense of inconvenience and trust this letter has been responsive to your concerns.

Sincerety.

Diaker: maj Reardon Typist: Denthuland

L. H. BUENL Major General, U.S. Marine Corps Commanding General





UNITED STATES MARINE CORPS MARINE CORPS BASE CAMP LEJEUNE, NORTH CAROLINA 28542

1500 RCTL 11 Jan 85

From: Commanding General, Marine Corps Base, Camp Lejeune, North

Carolina 28542

To: Chief Regulatory Branch, U. S. Army Corps of Engineers,

Wilmington, North Carolina 28402

Subj: CLOSURE OF THE ATLANTIC INTRACOASTAL WATERWAY (AIWW)


Ref: (a) U. S. Coast Pilot 4, Paragraph 204.56

1. Request the AIWW be closed to all boat traffic from 2200 (local) 8 May to 2200, 10 May 1985 at the below points within the Enforcing Agency jurisdiction as defined in the reference:

Camp Lejeune Special Map GC 917278 (northeast of Onslow Beach Bridge) and GC 902266 (north of Riseley Pier).

- 2. This closure is required for training exercises during Solid Shield 85.
- 3. Upon approval, request appropriate Notices be published.
- 4. Point of contact is Camp Lejeune Range Control Officer, LtCol. F. J. Cizerle, autovon 484-5803.

M. CZERLE B. direction



MAR 2 9 1985
ROUTING ORDER ACTION INFO
ACIS TRAINING
A ACIS TRAINING

THAIRING FAC COCY

PPERATIONS CHIEF

CHAINING OFF

SACACTARY

.I.E

PRIDRITY

P 282133Z MAR 85

FM CG MCB CAMP LEJEUNE NC

TO CCGDFIVE PORTSMOUTH VA

INFO CG SECOND FSSG COMPHIBGRU TWO

CDRUSAED WILMINGTON NC

UNCLAS //N11102//

2D FSSG FOR EMBARK OFF SUBJ: LOCAL NOTICE TO MARINERS PRD 8 - 14 APRIL 85

A. FEDERAL CODE OF REG - TITLE 33

B. US GS CHART 11543

C. US GS CHART 11542

1. IAW THE REFS, REQ BELOW NOTICE OF LIVE FIRING BE PUB:

A. ATLANTIC COAST SECTOR: 0800R-1630R 8 APRIL 85; 0800R-2400R

9, 12 APRIL 85; 0900R-2400R 10 APRIL 85; 0830R-2400R 11 APRIL 85; 0900R-1600R 13, 14 APRIL 85.

B. AIWW: MARINERS CAN EXPECT A DELAY OF ABOUT ONE HOUR DURING TIMES STATED IN PARAGRAPH 1 A ABOVE.

C. NEW RIVER SECTOR:

(1) 0700R-1700R 8 - 12 APRIL 85 COURTHOUSE BAY

(2) 0001R-2400R 8 - 14 APRIL 85 FARNELL BAY

(3) 0700R-1700R 8 - 12 APRIL 85 TRAPS BAY

(4) 0700R-1700R 8 - 14 APRIL 85 STONES BAY

(5) 0600R-1930R 8 - 14 APRIL 85 STONE CREEK BAY

2. POC SSGT LAMAAK, RANGE CONTROL, AUTOVON 484-3065.

BT

TRNG(2)...ORIG FOR CG MCB CAMP LEJEUNE(8)
TFAC(1) BCOS(1) BSDO(1) CEOB(1) BFAC(1) DICB(1)

11102/15/0340

RTD:000-000/COPIES:0008

693626/088 CSN:VDTE00005 1 OF \$ MATA0088 088/00:27Z

282133Z MAR 85 CG MCB CAMP LE

U V N C L A S S I F I E D U

A will not often rise to limitity, although specific training activities occurring. The doming that time might possibly injure inautent Aysbanders and Chereby Chieff assistanted that the limited that are seen to the damages.


Wall respectfully a

NEL VOCEV

essenting the Colonel, W.S. Marine Garps

- 204.56 New River, N.C., and Vicinity; Marine Corps Firing Ranges.

 (a) Marine Corps firing ranges at Marine Corps Base Camp Lejeune,
 North Carolina involving waterways are grouped into four major
 areas; (1) New River and its eight sectors, (2) Atlantic Ocean in
 vicinity of Bear and Brown Inlet; (3) Atlantic Ocean east of New
 River Inlet, and (4) Inland waters and the Atlantic Intracoastal
 Waterway between Bear Creek and Onslow Beach Bridge. The boundaries
 and regulations for each area are described below. Note: All
 bearings in this section are referred to true meridian.
- (b) New River. The firing ranges include all waters to the high waterline within eight sections described as follows:
- (1) Trap Bay Sector. Bounded on the south by a line running from Cedar Point 280° to New River Light 70', thence 254° to Hatch Point; and on the northwest by a line running from Wilkins Bluff 232 to Hall Point.
- (2) Courthouse Bay Sector. Bounded on the southeast by the northwest boundary of the Traps Bay Sector and on the west by Sneads Ferry Bridge.
- (3) Stone Bay Sector. Bounded on the east by Sneads Ferry Bridge and on the north by a line running from a point on the east side of New River opposite the head of Sneads Creek 291° 30′ to the south side of the mouth of Stone Creek.
- (4) Stone Creek Sector. The northwest portion of Stone Bay, bounded on the south by the north boundary of the Stone Bay Sector; and on the east by longitude $77^{\circ}26^{\circ}$.
- (5) Grey Point Sector. Bounded on the south by the north boundary of the Stone Bay Sector; on the west by the east boundary of the Stone Creek Sector; and on the northeast by a line running from Town Point 113° to the south side of the mouth of French Creek.
- (6) Farnell Bay Sector. Bounded on the south by the northeast boundary of the Grey Point Sector, including Wallace Creek up to longitude 77°22′; and on the northwest by a line running from Paradise Point 243°30′ to Ragged Point.
- (7) Morgan Bay Sector. Bounded on the south by the north boundary of the Farnell Bay Sector, including Wallace Creek up to longtitude 77°22′; and on the northwest by a line running from Paradise Point 243°30′ to Ragged Point.
- (8) 'Jacksonville Sector. Bounded on the southeast by the northwest boundary of the Morgan Bay Sector, including Southwest Creek up to the point where it narrows to 200 feet in width, and Northeast Creek up to longitude 77° 23°30"; and on the north by an east-west line passing through New River Day Beacon 41.
- (c) The regulations. (1) Sailing vessels and any watercraft having a speed of less than 5 knots shall keep clear of any closed



IN REPLY REFER TO:

5100 RCTL 4 Apr 85

Lejeuene ine Corps Base,

Enc

men assiste, advice. This revision draft includes thanges

necessary to reflect current practices in the New River Sectors as well as the issue at hand -- extended (up to 4 hours) closures of the AIWW.

- I have attempted to retain as much of the original format and language as possible. The topic of closing the AIWW may be too general/vague. However, based upon the CG's guidance to us, he did not want to be specific in the CFR with respect to the mechanics of the closures.
- 3. After I get your input -- and, incidentally, you may want to give Al Terrell a look -- I will re-write as necessary, prepare a proposed cover letter for the CG and a staff position paper. You will again see this before it goes to the CG to allow formal SJA chop.
- 4. My suspense dates are: a) Receive your input by 12 April, b) Re-write and draft supporting documents by 22 April, c) Submit all for staffing, and d) Submit all to C/S by 25 April (tickler due date).

F. J. CIZERLE

Copy to:

AC/S, Trng and Ops - Addtl Info:

DIV, FSSG, ITS, MCRS, MCSSS AND ZAMAW all working on range data for 50 cal and above; to include quantitatine info (1e hours + days + nights needed by each unit, by each weapon). This will help formulate options for CG to decide, 1

Search 1.3

Marrier arcs name

Marrier arcs name

Libert Lucius Lucius Lucius Lucius Lucius

Range Control Officer Marine Corps Base Control

Staff Judge Advecte (fitcol Mice Residue) Marine

Comp Lejeune

Comp Lejeune

(1) Proposed Subject Revision

Please review the enclosure and provide comments.

- 44



UNITED STATES MARINE CORPS

Range Control
Marine Corps Base
Camp Lejeune, North Carolina 28542

IN REPLY REFER TO:

5100 RCTL 4 Apr 85

From: Range Control Officer, Marine Corps Base, Camp Lejeuene

To: Staff Judge Advocate (LtCol Mike Reardon), Marine Corps Base,

Camp Lejeune


Subj: CFR 33/U.S. COAST PILOT 4 REVISION

Encl: (1) Proposed Subject Revision

- 1. Please review the enclosure and provide comments, recommendations, advice. This revision draft includes changes necessary to reflect current practices in the New River Sectors as well as the issue at hand -- extended (up to 4 hours) closures of the AIWW.
- 2. I have attempted to retain as much of the original format and language as possible. The topic of closing the AIWW may be too general/vague. However, based upon the CG's guidance to us, he did not want to be specific in the CFR with respect to the mechanics of the closures.
- 3. After I get your input -- and, incidentally, you may want to give Al Terrell a look -- I will re-write as necessary, prepare a proposed cover letter for the CG and a staff position paper. You will again see this before it goes to the CG to allow formal SJA chop.
- 4. My suspense dates are: a) Receive your input by 12 April, b) Re-write and draft supporting documents by 22 April, c) Submit all for staffing, and d) Submit all to C/S by 25 April (tickler due date).

Copy to: AC/S, Trng and Ops

Search lights




sector at all times after notice of firing therein has been given. Vessels propelled by mechanical power at a speed greater than 5 knots may enter the sectors without restriction except when the firing signals are being displayed.

These firing signals will be red flags or streamers flown from flag poles located at latitude 34° 34′10", longitude 77° 21′06" for Traps Bay Sector; latitude 34° 34′12", longitude 77° 21′38" for Courthouse Bay Sector; latitude 34° 35′40", longitude 77° 26′11" for Stone Bay Sector; latitude 34° 36′38", longitude 77° 26′46" for Stone Creek Sector; latitude 34° 39′04", longitude 77° 20′38" for Grey Point Sector; latitude 34° 39′04", longitude 77° 20′38" and/or latitude 34° 39′54", longitude 77° 21′24" for Farnell Bay Sector; and lititude 34° 43′00", longitude 77° 24′57" and latitude 34° 43′00", longitude 77° 24′57" and latitude 34° 43′00", longitude 77° 24′57" for Morgan Bay/Jacksonville Sector.

When these signals are displayed, vessels shall clear the closed sectors immediately and no vessels shall enter such sectors until the signals indicate that firing has ceased.


- (2) Firing will take place both day and night at irregular periods throughout the year. When night firing is being done in any sector, flashing red lights will be illuminated at the applicable flag poles described in the preceeding regulations, or on warning signs erected in the New River.
- (3) Two days in advance of the day when firing in any sector except the Stone Creek sector is scheduled to begin, the enforcing agency will warn the public of the contemplated firing, stating the sector or sectors to be closed, through the public press and the United States Coast Guard and, in the case of the Atlantic Ocean sector, the Cape Fear Pilots Association at Southport, and the Pilots Association at Morehead City, North Carolina. The Stone Creek sector may be closed without advance notice.
- (d) Target and bombing area in the Atlantic Ocean in vicinity of Bear Inlet (1) the water within an area described as follows: Beginning at latitude 34° 37′32", longitude 77° 12′03"; thence to latitude 34° 36′58", longitude 77° 11′25"; thence to latitude 34° 34′44", longitude 77° 10′35"; thence to latitude 34° 32′27", longitude 77° 06′30"; thence to latitude 34° 28′55", longitude 77° 15′05"; thence to Onslow North Tower at latitude 34° 34′50", longitude 77° 15′10"; thence to the point of the beginning.
- (2) The regulations. Vessels may proceed along established waterways except during military training periods. Warning of military training periods will be given through Notices to Mariners and by displaying one hour prior to commencement a red danger streamer during daylight hours or a red light at night, from a flag pole 40 feet in height located at the U.S. Coast Guard Life Boat Station, Bogue Inlet, Swansboro, North Carolina, and from the observation tower 40 feet in height located at the northern end of Onslow (Hurst) Beach (Onslow North Tower). Prior to bombing and



firing operations, the area may be searched by plane. Watercraft in the area will be warned by aircraft "buzzing" of the impending target practice. Watercraft entering the area during live fire may also be warned by siren devices located atop the observation towers. Upon being so warned, vessels shall leave the area as quickly as possible by the most direct route.

Additionally, U. S. Navy safety boats will be positioned at the NE and SW limits on the Intracoastal Waterway during periods of live fire for the purpose of ensuring that traffic does not inadvertently enter the Danger Area during military use. During night firing red lights will illuminate warning signs at either end of the Danger Zone along the Intracoastal Waterway. During military use, boaters can expect a periodic delay before resuming transit of the waterway.

- (e) Target and missile area in Atlantic Ocean in vicinity of New River Inlet (1) The Atlantic Ocean east of New River Inlet within an area described as follows: The waters of the Atlantic Ocean within a sector bounded on the north by a line bearing 105° from latitude 34° 37′25" longitude 77° 10′35"; on the east and south by the arc of a circle having a radius of 25,000 yards centered at latitude 34° 34′15", longitude 77° 16′10" and on the west by a line bearing 205° from latitude 34° 32′37", longitude 77° 18′34" and on the northwest by the shore.
- (2) The Regulations: Vessels may proceed along the established waterways except during military training periods. Warning of military training periods will be given through Notices to Mariners and by displaying one hour prior to commencement a red danger streamer during daylight hours or a red light at night, from a flagpole 40 feet in height located at the U. S. Coast Guard Life Boat Station, Bogue Inlet, Swansboro, North Carolina, and from the observation tower 40 feet in height located at the southern end of Onslow (Hurst) Beach (Onslow South Tower). Prior to bombing and firing operations, the area may be searched by plane. Watercraft in the area may be warned by aircraft "buzzing" of the impending target practice. Additionally, safety craft may be stationed in the vicinity of New River Inlet and Bear Inlet to warn of impending target practice. Watercraft entering the area during live fire may also warned by siren devices locathed atop the observation towers. Upon being so warned, vessels shall leave the area as quickly as possible by the most direct route. Insofar as training requirements will permit, underwater explosions will be restricted in the Atlantic Ocean seactor (described in paragraph (a) of the section) during the periods May 1 and June 5, inclusive, and November 22 to December 15, inclusive.
- (f) Inland waters in the Browns Inlet areas between Bear Creek and Onslow Beach Bridge over the Atlantic Intracoastal Waterway (1) The area. Navigable waters between Bear Creek and Onslow Beach Bridge to include all inlets, streams, bays, and water therein contained, bounded on the north by Bear Creek, on the east and south by the Atlantic Ocean, to the meridian 77° 16′20"; thence by this meridian to latitude 34° 34′31"; and thence by a line bearing 44°




from this point until the line intersects Bear Creek.


(2) The regulations. (i) Vessels may proceed through the Atlantic Intracoastal Waterway in the area without stopping except during military training periods. Warning of military training will be given through Notices to Mariners and by displaying one hour prior to commencement a red danger streamer during daylight hours or a red light at night, from a flag pole 40 feet in height located at the U. S. Coast Guard Life Boat Station, Bogue Inlet, Swansboro, North Carolina, and from the observation tower 40 feet in height located at the northern end of Onslow (Hurst) Beach (Onslow North Tower) and from the observation tower at the northern end of the area near Bear Creek (Bear Tower). Prior to bombing and firing operations, the area may be searched by plane. Watercraft in the area will be warned by aircraft "buzzing" of the impending target practice. Watercraft entering the area during live fire may also be warned by siren devices located atop the observation towers. being so warned, vessels shall leave the area as quickly as possible by the most direct route.

Additionally, U. S. Navy safety boats will be positioned at the NE and SW limits on the Intracoastal Waterway during periods of live fire for the purpose of ensuring that traffice does not inadvertently enter the Danger Area during military use. During night firing red lights will illuminate warning signs at either end of the Danger Zone along the Intracoastal Waterway. During military use, boaters can expect a periodic delay before resuming transit of the waterway. In addition to Notices to Mariners, the Navy Safety boats monitor Marine Band Radio, Channel 16, and may be contacted for traffic advisory (call sign "Navy Boat Crew").

- (ii) All navigable waters in the area between the south bank of Bear Creek and the north bank of the north connecting channel between the Atlantic Intracoastal Waterway and Browns Inlet shall be closed to navigation at all times. There are highly sensitive, unexploded projectiles within the limits of this area.
- (iii) Vessels may proceed through the north connecting channel and the south connecting channel (Banks Channel) in the area between the Atlantic Intracoastal Waterway and Browns Inlet to the Atlantic Ocean without stopping during periods of nonmilitary use. Caution should be used when proceeding through these waters due to the presence of unexploded projectiles lying in this area.
- (iv) Navigable waters in the area between the south connecting channel (Banks Channel) leading to Browns Inlet and Onslow Beach Bridge on both sides of the Atlantic Intracoastal Waterway are open to unrestricted navigation during periods of nonmilitary use. An unknown element of risk exists in this area due to the possible presence of unexploded projectiles.
- (v) Vessels having specific authority from the Commanding General, Marine Corps Base, Camp Lejeune, North Carolina, may enter the area.




(g) Enforcing agency. The regulations of this section shall be enforced by the Commanding General, Marine Corps Base, Camp Lejeune, North Carolina or his authorized representatives.



caliber, hour periods actice. dished by the nge safety of the ority to ing to CG, ww.

Intracoastal Waterway Traffic Problem

- Range G-5, G-6 and G-7 have been active for large caliber, direct fire (LCDF) weapons for more than 20 years.
- Over the years, practice of closing AIWW for one hour periods to allow live firing evolved, remains current practice.
- Closure effected through Notices to Mariners, published by the U. S. Army Corps of Engineers in Wilmington.
- Enforcement accomplished by the Navy boat crew range safety boats positioned at the north and south boundary of the surface danger zones (SDZ) in the AIW.
- Title 33, U. S. Code, paragraph 3, delegates authority to close Atlantic Coast Sector (ACS) during live firing to CG, MCB, however, same authority does not apply to AIWW.
- Requests for Notices to Mariners, sent by MCB Range Control to U. S. Army COE, have been accepted, published and through legal precedence, effectively closed AIWW during live firing.
- Recent, new LCDF weapon systems added to FMF inventory, utilization of "G" ranges has continued to increase; thereby highlighting disruptive effect of going into a "check fire" every hour for AIWW traffic.
- Local radio, TV, and newspaper media informed of MCB operations over navigable waters and Commanding General's ongoing examination of subject.
- Local community leaders given tour and briefing, and have pledged their support for one of alternative solutions: closure of AIWW for 2 or 4 hour periods, depending upon type live firing training.
- Both Range Control Officer and Staff Judge Advocate have discussed expanded closure of AIWW proposal with COE District Engineer and his regulatory/legal branch. Cooperation and support have been assured.
- During recent, past meeting of the Range Facility Management Committee all users have requested additional LCDF range time. Enclosure (1) for annual LCDF range requirements.
- Costs associated with supported units going off-base to accomplish LCDF weapons training are highlighted as enclosure (2).
- Per Maj Parker, CMC Legal Office; they sent proposal to Trug Feb/Mar & time frame; 1) could probably be done 2) timing of Laul Acquisition; bally (politically) timel.
- Pachage, presently, is at Ting Dept, Home, Atlor M. Eleraft, Poc. nothing has been done.



LCDF RANGE REQUIREMENTS (ANNUALLY)

	RANGE T	IME: HOURS	RANGE T	ME: DAYS	
UNIT	<u>l hr</u>	2-4 hrs	<u>l hr</u>	2-4 hrs	3
MCAS, NR MAG 26 MAG 29	100 100	60 60	10	6	
	100	80	10	6	
2d MAW MWHS-2 3d LAAM WTS-27	12 36 36	7 22 22	2 4 4	1 2 2	
MCB					
ITS MCSSS	204 320	106 192	20 32	11 19	
FSSG	384	230	38	23	
2d MarDiv Regts (2,6,8)	880	530	88	53	
Arty	240	192	24	19 Dir	ect fire
AAV LAV Tanks	320 800 1,200	256 640 800	32 80 120	26 64 COA	illery X and 25mm cal and mm
Totals:	4,632 hrs	3,117 hrs	463 days	312 day	S

NOTES:

1) LCDF = .50 cal MG unless specified otherwise

2) all figures include approximately 25% night firing

3) not all training days are equal due to differing POI/qualif. requirements

4) 1 hr column = AIWW closed for one hour periods

5) 2-4 hrs column = AIWW closed for two and four hour periods

comparisons:

a 365 day year x 10 hr trng day provides 3,650 range hours


a 365 day year x 12 hr trng day provides 4,380 range hours

a 365 day year x 13 hr trng day provides 4,745 range hours

a 261 day year x 12 hr trng day provides 3,132 range hours

a 261 day year x 13 hr trng day provides 3,393 range hours

a 313 day year x 12 hr trng day provides 3,756 range hours



EAST COAST REGIONAL REVIEW BOARD

COSTS ASSOCIATED WITH OFF-BASE TRAINING

PROPOSAL: Expand one hour AIWW closure to two and four

hours

REQUIREMENTS: Increased Range Use

New Tank/LAV Gunnery Range Improved Unit Firepower

BENEFITS: Improved Proficiency and Readiness

More Home Base Training

- Time Savings - Money Savings

-- Tank Battalion transportation costs

to Ft. Pickett = \$250,000.00
-- Battalion deployment to MCB 29

Palms = \$619,000.00

COSTS OF DELAY: Hourly Personnel Costs due to AIWW

Interruptions:


- Tank Company = \$1,460.00 - AMTRAC Company = \$2,284.00

- Infantry Trng School = \$1,794.00 Downrange safety sweep (boats, helos,

sentries) = \$2,100.00

AVERAGE DAILY COST OF FIELD TRAINING:

Tank Battalion = \$17,815.65 AMTRAC Battalion = \$29,908.15 Infantry Battalion = \$3,998.71



fike Alww

TRNG/OPS 6 May 85

POSITION PAPER


Subj: ATLANTIC INTRACOASTAL WATERWAY (AIWW) TRAFFIC CONTROL

Ref: (a) Title 33 U.S. Code Paragraph 3 (U.S. Coast Pilot 4, Paragraph 204.56)

- 1. PROBLEM: To improve training time and efficiency of large caliber, direct fire (LCDF) weapons at Camp Lejeune.
- 2. WHY REQUIRED; Currently, the surface danger zones (SDZ) for ranges G-5, G-6, and G-7 extend south over the AIWW and into the Atlantic Coast Sector (ACS) as authorized in the reference. (See TAB A.) These are the only ranges authorized for large caliber, direct fire weapons: .50 cal MG, 105mm Tank Main Gun, 25mm LAV chain gun; artillery direct fire. Opening the AIWW after every 60 minute closure is overly restrictive to training with these weapon systems and is particularly counterproductive when firing on the move. Frequently, units do not complete training requirements due to range availability and/or, once at the range, inability to fire for the required hours.

3. BACKGROUND

- a. Ranges G-5, G-6, and G-7 have been active for LCDF weapons for more than 20 years. Over the years, the practice of closing the AIWW for one hour periods to allow live firing has evolved, and remains the current practice today. This closure is effected through Notices to Mariners, published by the U.S. Army Corps of Enginers (COE) in Wilmington, and physically by the Navy Boat Crews range safety boats positioned in the AIWW at the north and south boundary of the SDZ. (TAB A).
- b. That portion of the SDZ within the ACS is closed by Notices to Mariners and periodically patrolled by the Navy Boat Crew and U.S. Coast Guard craft from the Swansboro station.
- c. The reference clearly delegates authority to close the ACS during live firing to the CG, MCB. However, this same authority does not apply to the AIWW. Nonetheless, the requests for Notices to Mariners, routinely sent by Range Control to U.S. Army COE, have been accepted, published and through legal prescedence, effectively closed the AIWW during live firing.
- d. With recent, new LCDF weapon systems added to the FMF inventory, utilization of the refurbished "G" ranges has continued to increase; thereby highlighting the disruptive effect of going into a "check fire" every hour for the AIWW traffic.




- e. Local radio, television, and newspaper media have been informed of MCB operations over navigable waters and the Commanding General's ongoing examination of the subject.

 f. Local community leaders have been given a tour and a briefing on the subject and have pledged their support for one of the alternative solutions: closure of the AIWW for 2 or 4 hour periods, depending upon type live firing training.
- g. Both Range Control Officer and Staff Judge Advocate have discussed the expanded closure of the AIWW proposal with the COE District Engineer and his regulatory/legal branch. Cooperation and support have been assured.
- h. During recent, past meeting of the Range Facility
 Management Committee all users have requested additional LCDF range
 time. TAB B summarizes annual LCDF range requirements.
- i. Costs associated with supported units going off-base to accomplish LCDF weapons training are highlighted at TAB C.

4. COURSES OF ACTION

- a. Status Quo
- b. Increase Off-Base Firing
- c. Increase Closure Time of AIWW
- d. Construct New Ranges
- e. Discussion:
- (1) COA A is dismissed as unsuitable (does not solve the problem) and unacceptable (not cost effective/not efficient training). This is well documented in unit after action reports, requests for more range time, or additional ranges for LCDF weapons.
- (2) COA B is infeasible (cannot accomplish with own resources) and fails to accomplish the command mission of supporting fleet training where possible. This COA also does not solve the problem as stated. FMF unit training costs also render this COA unacceptable, as shown at TAB C.
- (3) <u>COA C</u>, when effected, immediately solves the problem (suitable) with own resources (feasible) at no additional direct costs and does so efficiently and safely (acceptable). Based upon prior coordination and staffing of this proposal, the indirect costs, i.e., reaction, are evaluated as minimal.
- (4) <u>COA D</u> will only partially solve the problem. Due to the extremely large SDZ required for LCDF weapons, available land within the base boundary will only support a .50 cal range. To ease the scheduling demand for G-5, 6, and 7, the Range Facility Management Committee (RFMC) (BO 11102.2) is studying locations for



an additional .50 cal range. However, even the addition of this range (FY 86) will not favorably impact training time/efficiency for the many other LCDF weapons. The only locations capable of supporting the SDZ required for tank and LAV main guns and artillery direct fire, remain the southern portion of the base with the SDZ extending south over the AIWW and into the ACS. Firing from the beach (south of the AIWW) provides no targets nor fire and maneuver training. COA D is infeasible, unsuitable, and only partially acceptable.

5. RECOMMENDED POSITION: Increase routine closure of the AIWW to two hours during .50 cal firing and four hours during main gun (tank/LAV) shoots. See TAB D proposed schedule.


6. POSITION OF OTHER AGENCIES

- a. U.S.A. COE: COA C is reasonable, just and supportable. The review, approval and regulation amendment is projected to take six months.
- b. Local Community: Following the tour and briefing, local community leaders endorsed support for (COA C) the proposal to increase closure times of the AIWW during LCDF.
- c. Supported Units: Although an additional .50 cal range would provide more uninterrupted firing, it would not provide the extended distance needed for main guns/artillery direct fire (up to 18,500 meters). Additionally, any other .50 cal range has the disadvantage of closing needed training/maneuver aras during firing.
- 7. RATIONALE FOR RECOMMENDATION: Improved training efficiency and effectiveness -- both in the short and long run -- with minimum impact upon our civilian neighbors and/or supported units. Most adequately solves the problem and supports the MCB mission.

8. RECOMMENDED ACTION

- a. Approve in concept, COA C.
- b. Rewrite the governing regulation (Title 33 U.S. Code Paragraph 3, Part 204.56) to clarify the CG's authority to close the AIWW during firing.
- c. Forward the rewrite under cover letter to the District Engineer, USA COE, for action leading to approval.


<u>我们的我们的现在分词,我们的我们的</u>是我**没有的,我们**我的,我们的我们的,我们的,我们的,我们的,我们的一个,我们们的,我们们的,我们们的,我们们的,我们们的,我们们的一个,我们就会会会会会会会会会会会会会会会。



d. Continue the status quo pending formal change to the regulations.

Commanding Decision	General's	Approved	Disapproved
		8a.	
		8b.	
	hos tre	8c.	
		8d.	

Revision draft at TAB E Letter for signature at TAB F



TRNG/OPS 30 May 85

POINT PAPER

Subj: Intracoastal Waterway Traffic Problem

Encl: (1) LCDF Range Requirements (Annually)

- (2) Costs Associated With Off-Base Training
- 1. Ranges G-5, G-6 and G-7 have been active for large caliber, direct fire (LCDF) weapons for more than 20 years.
- 2. Over the years, the practice of closing the AIWW for one hour periods to allow live firing has evolved and remains the current practice today.
- 3. The closure is affected through Notices to Mariners, published by the U. S. Army Corps of Engineers in Wilmington.
- 4. Enforcement is accomplished by the Navy boat crew range safety boats positioned at the north and south boundary of the surface danger zones (SDZ) in the AIWW.
- 5. Title 33, U. S. Code, paragraph 3, clearly delegates authority to close the Atlantic Coast Sector (ACS) during live firing to the CG, MCB, however, the same authority does not apply to the AIWW.
- 6. The requests for Notices to Mariners, routinely sent by MCB Range Control to U. S. Army COE, have been accepted, published and through legal precedence, effectively closed the AIWW during live firing.
- 7. With recent, new LCDF weapon systems added to the FMF inventory, utilization of the "G" ranges has continued to increase; thereby highlighting the disruptive effect of going into a "check fire" every hour for the AIWW traffic.
- 8. Local radio, TV, and newspaper media have been informed of MCB operations over navigable waters and the Commanding General's ongoing examination of the subject.
- 9. Local community leaders have been given a tour and a briefing on the subject and have pledged their support for one of the alternative solutions: closure of the AIWW for 2 or 4 hour periods, depending upon type live firing training.
- 10. Both Range Control Officer and Staff Judge Advocate have discussed the expanded closure of the AIWW proposal with the COE District Engineer and his regulatory/legal branch. Cooperation and support have been assured.

SCORES IN MARKET STATE OF THE

- Subj: Intraceastal waterway Miaffic Problem
- Encl: (I LCDE Kance Squirements (Arnually)
- (2) Costs Associated With Off-Lass Training
- l, Ranges (-5, G-6 and 3-7 have been active for Barce callbar Sirect fire (LCEF) weapone for more than 20 years.
- 2. Oyer the years, the practice of closing the Alwa for one nous, pariods to allow live faring has evolved and remains the current practice focay.
- 2. The Clovie is affected through Motices to Mariners, joublished by the F. S. Tray Co.ps of Entireers in Albuington.
- 4. Entopcement is scopmplished by the Navy boat grow range is lety boats gosttoned at the north and south boundary of the surface canger zones (SDS) in the NAW.
- S. Title 33, U. S. Code, peragraph 3, clearly delegates euthority to close the Atlantic Cass: Sector (ACS) auxino live taring to the 46, MCB, however, the same authority does not smally to the ALMW.
- 6. The raquests for Notices to Marghers, foutifiely sent by MCL ; Rende Control to U. S. Army GOE, have been accepted, on Lished and through legal pracedance, effectively closed the NIW during live figure.
- I. Fith fecent, new LOSE weakon eystems added to the FMF inventory, utilization of the FG" ranges has continued to increase; thereby applicability the distubling effect of coincide a "check fire" every nour for the AIM traffic.
- *. boosh radro, TV, see newspaper mediashave been informed of. MOE operations over navigable waters and the Contanished Cemeral onequing examination of the subject.
- " to to the community language have been given a tobe and a printing on the subject and where oldness their support for one of the fitternative adjutions: clasure of the fixe for 2 of 4 hour periods, debending upon two live fixing training.
- out, note kange Control Officer and Staff Judge Advocate have classified the expanded classife of the AlWa proposal with the Con-District Engineer and his requision/legal branch; Cooperation and assured

- ll. During recent, past meeting of the Range Facility Management Committee all users have requested additional LCDF range time. Enclosure (1) summarizes annual LCDF range requirements.
- 12. Costs associated with supported units going off-base to accomplish LCDF weapons training are highlighted at enclosure (2).

11. During recent, bast mosting of the Range Pacility Maraugment Committee all users have requested additional iCDF range time:

12. Costs sasociated with supported units oning off-base to

LCDF RANGE REQUIREMENTS (ANNUALLY)

A pic s	RANGE TIME: HOURS		RANGE TIME: DAYS		<u>rs</u>
UNIT	<u>l hr</u>	2-4 hrs	<u>1 hr</u>	2-4 h	nrs
MCAS(H) NR			D. William		and the state of t
MAG 26	100	60	10	6	
MAG 29	100	60	10	6	
2d MAW					*
MWHS-2	12	7	2	1	
3d LAAM	36	22	4	2	
WTS-27	36	22	4	2 2	
МСВ					
ITS	204	106	20	11	
MCSSS	320	192	32	19	
FSSG	384	230	38	23	
2d MarDiv					
Regts (2,6,8)	880	530	88	53	
Arty	240	192	24	19	Direct fire artillery
AAV	320	256	32	26	
LAV	800	640	80		COAX and 25mm
Tanks	1,200	800	120		.50cal and 105mm
Totals:	4,632 hrs	3,117 hrs	463 days	312	days

NOTES:

1) LCDF = .50 cal MG unless specified otherwise

2) all figures include approximately 25% night firing

 not all training days are equal due to differing POI/qualif. requirements

4) 1 hr column = AIWW closed for one hour periods

5) 2-4 hrs column = AIWW closed for two and four hour periods

6) comparisons: a 365 day year x 10 hr trng day provides 3,650 range hours
a 365 day year x 12 hr trng day provides 4,380 range hours
a 365 day year x 13 hr trng day provides 4,745 range hours
(Mon-Fri) a 261 day year x 12 hr trng day provides 3,132 range hours
a 261 day year x 13 hr trng day provides 3,393 range hours
(Mon-Sat) a 313 day year x 12 hr trng day provides 3,756 range hours

The state of the state of	and the second second	Service of the Park State of the State of th	CONTRACT PROPERTY
24、美元,中国共和国政治	第 0月日日医院院3月15日	经时间包括指数分别是	LODE RANGE

attender ut storye i transcription i transcription	Service of the servic	a second segment	and the agreement
The second secon	and the second s	and the second states of Lates of Second	konfeligi i nigjablega tar nar sver i niverskom Konfeligiot (12. s. s.) Ber algebregative i sver av serve serv
		or descriptional said	the same and
1 H 1 2 4 4 4 5 5 7 1H 1	27 P - 2 - 3	30 3	1.04
			Livery Lord For a mapping
		10.1	MCAD(H) NRE
	03		
01	.08	40.0±12.	PER DAME
		The second second	26 FAW 425
The first and the second of th			TOTAL DESIGN
			- 4PS-27
			MCB
	90T5	Sec. 25	ETT.
	192	320	A PERSON
	230 1	1,480	FSSG A
			2 Mailti
The second secon	0.5 5	088	21069
tion a service of the contract the company of the contract of the contract of the contract of the contract of	harmad in Anthological palmet, or in 1966 type in our	militim galibert in propinti allaga any como	and the property of the Salvana
24. Ly Diract sire	and the residence of the second	LAK BOND	THE PROPERTY OF THE PARTY
3.7	7.2	320	VAA
75 75 75 75 75 75 75 75 75 75 75 75 75 7		860	companies a specific form
Table (cm) 1, 98 Since USF	0.08	THE QU'S I	Tankach
nma o n			
		And the Billion	
463 days 312 days 1.			
[김 씨는 이 집에 하는 그래요? 그래에 걸어왔다는 점인			: 27007
		and the state of t	498
egiwagib b	nlace coentra	MON SAMORE	3 3 (T)
25. nigat firing	vielralizanas	afirti on the power	and the first
하는 경기에 가는 사람들이 가는 아니라 아니라 아니는 아니는 아니는 아니는 아니라 아니라 아니라 아니는		- In the office of	Ife ton (
A CARACTER TO COMPANY OF A CARACTER OF A CAR			recultuer
abol wer appor	ona for here		ignored for horseless that a second of the same
Evo and love bone certode			
으로 배경되었다는 경기 교육하는 전 이번 시간 시간 시간 사람들이 되었다. 그런 것은 전기를 하고 있는 시간에 대한 경기를 모르는 것을 받는 것은 것이다.	and the second of the second o		in more (A
	21100		
THE COURSE OF THE CONTRACT OF	St x-day vad		
and the same of	Specification and the second of the party		and the second second second
" esty serioud to thing in			
	TRO	Harris L.	
The firing Tay consides a 137	7.5	1000	- 110 147
		TOTALL SE	
or trans day pacerifes 3,353			
	SALL SALLON	SOUTE A STATE OF	et gjerte de nere en
AP CONTROL AND THE STATE OF THE			rse scom)
the state of the s	8240/	20461	4.4



UNITED STATES MARINE CORPS

Range Control
Marine Corps Base
Camp Lejeune, North Carolina 28542

IN REPLY REFER TO:

COSTS ASSOCIATED WITH OFF-BASE TRAINING

PROPOSAL:

Expand one hour AIWW closure to two and

four hours.

REQUIREMENTS:

Increased Range Use

New Tank/LAV Gunnery Range Improved Unit Firepower

BENEFITS:

Improved Proficiency and Readiness

More Home Base Training

Time SavingsMoney Savings

- Tank Battalion transportation costs

to Ft. Pickett = \$250,000.00

- Battalion deployment to MCB 29

Palms = \$619,000.00

COSTS OF DELAY:

Hourly Personnel Costs Due to AIWW

Interruptions:

- Tank Company = \$1,460.00 - AMTRAC Company = \$2,284.00

- Inf Trng School = \$1,794.00

Downrange safety sweep (boats, helos,


sentries) = \$2,100.00

AVERAGE DAILY COST OF FIELD TRAINING:

- Tank Battalion = \$17,815.65

- AMTRAC Battalion = \$29,908.15

- Infantry Battalion = \$3,998.71



POINT PAPER

Subj: Artillery Firing Restrictions (FAA Airspace, Blast Focus)

- 1. In the past, artillery firing was restricted by "Blast Focus." During the summer 1984 the CG, MCB directed we "lean forward in the foxhole" on this restriction. Since that time Range Control has continued to increase the daily blast focus (lessen the firing restriction) to the point where, for all practical purposes, no restriction applies. There have been no additional complaints of noise or shock wave damage from either military or neighboring civilian personnel. The revised range SOP has deleted the blast focus requirement.
- 2. Currently, artillery firing is limited to a maximum altitude of 17,999 feet, as authorized within Restricted Airpsace 5306D. Additionally, artillery can only fire from/into areas under a restricted airspace. At Camp Lejeune the Verona Loop training areas are not under a restricted airspace; thereby limiting artillery to the east side of the base. In April 1985 a request for modification to R5306D & R5306E was submitted to cover Verona Loop and to extend the maximum altitude to 29,000 feet (to handle the M198 and 8" high angle firing). COMCABEAST and CG, MCAS, CPNC support this modification and have forwarded the proposal to the FAA.

FOINT, PAPER

Subject Artillery Firing Restrictions (FA; Attenara, Blast Boods)

i. In the loast, artillery firing was restricted by "Blast Foods." During the summar 1064 the CG, MCB directed We "lear forward in the Toxhole" on this restriction, "Since that time Pance Control has continued to increase the daily blast focus (lessen the firing restriction) so the point where, for all practical purposes, no restriction applies. There have been no additional complaints of noise or shock wave damage from elther military or neighboring divising personnel. The revises range 500, has delated the shield focus constraints.

Of 17, 903 feet, as authorized within Restricted Airpgace 53050 and 17, 903 feet, as authorized within Restricted Airpgace 53050 and it conditionally artiflery can only fire from into areas under a restricted airsource. It Camp Leteure the Varoa Loan Leain ... areas are not under a restricted airspace; thereby limiting artiflery to the east side of the base. In Artil 1506 a respect for modification to P53050 s P5306E was submitted to cover Verona Loop and to extend the maximum altitude to 29,000 feet (to addle the first of and 8" night and 10 first of and save forwarded the process to the FAA.

Memorandum

5420/8 FAC

DATE:

FROM: Chief of Staff, Marine Corps Base, Camp Lejeune

TO: Assistant Chief of Staff, Training and Operations

SUBJ: EAST COAST REGIONAL REVIEW BOARD (ECRRB) MEETING ON 4 JUNE 85

Encl: (1) ECRRB Background Information

- 1. The enclosure provides background information on the subject meeting. The Commanding General has selected for presentation three major issues affecting Camp Lejeune. Background on these issues in point paper format will be developed as shown below and assembled for the Commanding General's briefing package:
- a. Intracoastal Waterway Traffic Problem AC/S Training & Operations.
- b. Artillery Firing Restrictions (FAA Airspace, Blast Focus) AC/S Training & Operations.
- c. Private Developments and Recreational Demands for Onslow Beach - AC/S, Facilities.
- 2. Please provide these point papers to AC/S, Facilities for coordination/submission by COB 28 May 85.



e programme de la companya de la com

The property of the second second

The view of the control of the contr

y B. The Landon Company of the Compa

TO THE STANDARD OF THE STANDARD OF THE STANDARD STANDARD

The transfer of the second control of the second of the se

The state of the s

UNITED STATES MARINE CORPS Marine Corps Base Camp Lejeune, North Carolina 28542-5001

5420/9 FAC 22 M/A 1985

MEMORANDUM FOR THE COMMANDING GENERAL CHIEF OF STAFF 2

Subj: EAST COAST REGIONAL REVIEW BOARD

Ref: (a) CS Tickler #674-85

- 1. As requested by the reference, I contacted Colonel Townsend, AC/S, Logistics, MCRD, Parris Island, by telephone on 22 May. The conversation with Colonel Townsend revealed General Olmstead has decided to have the first conference from 1030-1600, 4 June 1985. The morning portion of the conference will be to identify the scope of the encroachment problems and the briefings will primarily be given by the General officers or staff officers as may be desired. The conference will break at 1200 for lunch. The afternoon session will be to define the problems into two categories:
 - a. Potential losses and,
 - b. Encroachment restrictions.

These two categories will then be broken down into near-term, midterm or long-term problems. Additionally, it is emphasized that the first meeting would establish common denominators for problems throughout the east coast; i.e., common grounds to fight encroachment problems.

- 2. General Olmstead has indicated he wants this first meeting to be short; no cocktail party, just a basic meeting to start and establish the problems for the Regional Review Board.
- 3. Colonel Townsend has requested that we provide coffee and doughnuts for the conference and a recorder or stenotype operator to take notes of the meeting.

Very respectfully,


R. A. TIEBOUT AC/S, Facilities

Ken alusted colled me an this.

Please give me your suggested

tolking papers on the 2 or 3 points

that we feel most theatened by. Fincl (1)



V POINT PAPERS FOR CG'S BRIEFING PACKAGE



UNITED STATES MARINE CORPS

Marine Corps Base Camp Lejeune, North Carolina 28542-5001

IN REPLY REFER TO:

5420/8 FAC 1.5 MAY 1985

From: Commanding General, Marine Corps Base, Camp Lejeune

To: Commanding General, Marine Corps Recruiting Depot, Parris

Island, South Carolina 29905-5001 (Attn: AC/S Logistics

Colonel Townsend)

Subj: EAST COAST REGIONAL REVIEW BOARD

1. As requested, the date of 4 June 1985 is confirmed for the subject conference and the following agenda items are proposed:

- a. Current Encroachment and Environmental Issues at Camp Lejeune:
 - (1) Safety constraints and firing interruptions caused by traffic on the Atlantic Intracoastal Waterway.
 - (2) Presence of endangered species.
 - (3) Private development

FAC

FAC

FAC

- (4) FAA airspace restrictions on artillery firing.
- b. Future Encroachment and Environmental Issues:
 - (1) Construction of highway bypasses through the base. FAC
 - (2) Expanded FAA airspace restrictions on artillery firing.
 - (3) Public recreational demands for the beaches. FAC
 - (4) Private development in noise sensitive areas.
 - (5) Land use limitations for archaeological and NR historical protection.
- c. Defining Military Training Land Requirements in the Master Planning Process.
- d. Activity Response to Encroachment.

2. Request that you please let me know as soon as possible the number of attendees and how many will need overnight accommodations.

B. W. ELSTON
By direction

보다 그는 그는 그는 그리고 있다면 하면 사람이 되는 것이 되는 것이 없는 사람들이 되었다면 하는데 하는데 하는데 되었다.



UNITED STATES MARINE CORPS Marine Corps Base Camp Lejeune, North Carolina 28542-5001

IN REPLY REFER TO: CS Ser: 666-85 06 May 85

TICKLER PART I

0:	FAC			
. 0,2	The following	has been entered in	to the Tickle	er System:
	ORIGINATOR	SUBJECT	DUI	E DATE
	Chief of Star	Ef Ltr from Gen Ol	Imstead 14	May 85
		W. W. Major	INDSAY, Jr. USMC	
		TICKLER PART	II	
				15 May 85
	Staff Secr	etary, Marine Corps	Base, Camp L	ejeune
	Returned. Complete	etary, Marine Corps d action attached. extension of due dat		ejeune because
	Returned. Complete Request	d action attached.	e to	
	Returned. Complete Request Request	d action attached. extension of due dat	e toanged to	because
	Returned. Complete Request Request	d action attached. extension of due dat action section be ch	e toanged to	because
	Returned. Complete Request Request	d action attached. extension of due dat action section be ch	e toanged to	because
XX	Returned. Complete Request Request	d action attached. extension of due dat action section be ch	e toanged to	because on required.

	, 5,
	way or all of
	にする。大学
	7.75
	AND THE WAR
	and the same of th
	and the same
	1
power and the process of the second s	STREET, ALL I SALES OF
	and the first problem
	Salahan Libraria



UNITED STATES MARINE CORPS

Marine Corps Base Camp Lejeune, North Carolina 28542-5001

IN REPLY REFER TO:

5420/8 FAC 1.5 MAY 1985

From: Commanding General, Marine Corps Base, Camp Lejeune

To:


Commanding General, Marine Corps Recruiting Depot, Parris Island, South Carolina 29905-5001 (Attn: AC/S Logistics

Colonel Townsend)

Subi: EAST COAST REGIONAL REVIEW BOARD

- 1. As requested, the date of 4 June 1985 is confirmed for the subject conference and the following agenda items are proposed:
 - a. Current Encroachment and Environmental Issues at Camp Lejeune:
 - (1) Safety constraints and firing interruptions caused by traffic on the Atlantic Intracoastal Waterway.
 - (2) Presence of endangered species.
 - (3) Private development
 - -(4) FAA airspace restrictions on artillery firing.
 - b. Future Encroachment and Environmental Issues:
 - (1) Construction of highway bypasses through the base.
 - (2) Expanded FAA airspace restrictions on artillery firing.
 - (3) Public recreational demands for the beaches.
 - (4) Private development in noise sensitive areas.
 - (5) Land use limitations for archaeological and historical protection.
 - c. Defining Military Training Land Requirements in the Master Planning Process.
 - d. Activity Response to Encroachment.
- Request that you please let me know as soon as possible the number of attendees and how many will need overnight accommodations.

By direction





COMMANDING GENERAL

Marine Corps Recruit Depot/affly meeting Eastern Recruiting Region from By Parris Island, South Carolina 29905-5001


1 May 1985


Dear General Buehl:

Pursuant to the direction of Lieutenant General Crist, I am in the process of getting the East Coast Regional Review Board underway. Preliminary staff liaison indicates the dates of 4-5 June can be accommodated by all participants. My present intention is to use 4 June as the primary date and 5 June, if needed, for any unfinished business. I plan to accept your kind offer to host the meeting at the COM at Camp Lejeune.

I view this first meeting as a time to set our course for future efforts. To this end, I solicit your ideas both as to what our major problems are now, or are likely to be in the future, and how we should best tackle them. I think that by establishing a consensus on objectives and best courses of action, our future efforts will be more coordinated, consistent, and effective.

My staff point of contact is our Assistant Chief of Staff for Logistics, Colonel Dave Townsend, (Autovon 832-2511). I would appreciate it if your point of contact would send him a letter or memo by 15 May confirming your availability on 4 June and providing your thoughts for our agenda. This will





provide time to sort out your suggestions, prepare a meaningful agenda, and get back to you in timely fashion.

Warm Regards,

Steve

STEPHEN G. OLMSTEAD Major General, U. S. Marine Corps

Major General Louis H. Buehl Commanding General, Marine Corps Base Camp LeJeune, NC 28542-5001


Ac/s, Includes

tale C4's write for artim.

So me know of the 400 give

selebote is femille.

14 mggs



¥ 4/25

UNITED STATES MARINE CORPS Marine Corps Base Camp Lejeune, North Carolina 28542-5001

5050 FAC 24 APR 1985

MEMORANDUM FOR THE COMMANDING GENERAL CHIEF OF STAFF

Subj: EAST COAST REGIONAL REVIEW BOARD

Ref: (a) CG's Note dtd 12 April 1985

- 1. I have established initial liaison with all command points of contact, as per your instructions. Major General Olmstead's representative accepted our offer to host the event, and proposed some time frames for the first meeting. We agreed the period 3-5 June would be the most convenient; anticipating the meeting to last only one day. We expect some official correspondence within days.
- 2. The Lejeune Room of the Officers' Club has been tentatively reserved from 3-5 June for the conference, and two rooms have been set aside in the Senior Officers Guest House for Major General Olmstead.
- 3. We will coordinate any agenda topics with Division and FSSG to present a "Camp Lejeune" position. I will keep you informed.
- 4. The points of contact for each command are:

MCRD/ERR, Parris Island: Col Townsend

2d MAW: Col Judkins/Maj Boswell

2d MarDiv: Col Way


COMCABEAST: Col Waddell 2d FSSG: Col Scanlon

Very respectfully,

That of 5

B. W. ELSTON AC/S, Facilities

Egsent A






From: Commanding General, Marine Corps Base

To: ACOS Jacilities VIA . 9/5

Allase apen on active file and lines of Communestion with the 800 at each of the atter commands. We would be hoppy to hast.





Dear Lou,

Attached is the Charter for the East Coast Regional Review Board which has now been approved by the Commandant. As you can see, we managed to incorporate many of your recommendations.

The Commandant has great hopes for the new organization, as do we all. The establishment of this Board is the first step in getting our act together to meet ever increasing pressures from the civilian sector on our shrinking resources.

Concurrently, we are putting together a Washington Review Group of which I will be the Chairman. Although it is anticipated that your Board will address most of the regional issues and develop a common approach, there may be some that need Headquarters' attention. The Washington Group will provide that conduit for you.


I have written Steve Olmstead to request he convene the Board as soon as possible to launch this effort. Good luck!

Warm regards,

smc &

GEORGE B. CRIST
Lieutenant General, U. S. Marine Corps
Deputy Chief of Staff for
Installations and Logistics

Major General Louis H. Buehl III, USMC Commanding General Marine Corps Base Camp Lejeune, North Carolina 28542-5001



Charter

MARINE CORPS EAST COAST REVIEW BOARD

1.0 Background

The East Coast Regional Review Board is chartered to facilitate the early identification of potential community issues, which if not addressed, may result in a conflict between the military mission of our East Coast bases and the goals of communities in which they are located.

2.0 Mission

Review Marine Corps requirements for land use and compatible air space on a regional basis.

Identify current and potential land use compatibility issues which pose a threat to the viability of military installations.

Study the impact of these issues on East Coast Marine Corps operations.

Resolve local issues.

Formulate Marine Corps policy recommendations and courses of action to the Commandant when local resolution of an issue cannot be accomplished. In such cases, all pertinent information shall be forwarded to the Washington Review Group for final review and recommendation to the Commandant.

3.0 Organization


Membership of the Board shall consist of:

- CG, MCRD/ERR Parris Island
- CG, 2d Marine Air Wing
- CG, 2d Marine Division
- CG, COMCABEAST
- CG, MCB Camp Lejeune
- CG, 2d Force Service Support Group

Admission of other Department of the Navy personnel will be at the discretion of the Board by simple majority vote. Chairmanship of the Board will be vested in the most senior member. Legal support will be provided by an attorney designated by the Counsel for the Commandant.

4.0 Procedures

The Board will convene as often as the Chairman deems necessary, but at least once a quarter at a location of his



choice. Official minutes will be kept of each meeting. All minutes, recommendations, and unresolved issues will be forwarded to the Commandant via the Washington Review Group and treated for offical use only until such time as they have been reviewed and a course of action decided. A copy of the minutes and recommendations will also be distributed to CG, FMFLANT and commanding officers of affected commands, as appropriate.

the page to the property of the control of the control of the
일과 마늘, 그 중요에 다꾸는 것이 하는데 뭐요? 그렇
and the second of the second
r ngaga a transferance di Albanya, manakan bi mag
a period significant (period from the period of the period
n og filler har sem signer som en getter som en skale i som en skale i store en skale i store en skale i store
L LAND DE LE
a regionalities a compression production and the confidence appropriate a section of the control of

UNITED STATES MARINE CORPS

Marine Corps Base


Camp Lejeune, North Carolina 25842-5001

2 November 1984

Dear General Crist:

This is in response to your letter of 24 October 1984 in which you proposed the establishment of an East Coast Regional Review Board. I heartily concur in the proposed Regional Review Board to address encroachment and environmental problems facing East Coast activities.

Presently, encroachment pressures are being felt at Camp Lejeune in several forms. To mention a few, the City of Jacksonville is seeking right-of-way for a U.S. Highway 17 Bypass through Montford Point, the State of N.C. has announced plans to bypass the small community of Verona using Marine Corps property, and extensive commercial real estate development is occurring on the south side of New River Inlet and in the Brown's Island area. There is also significant interference with training from watercraft traveling the Atlantic Intracoastal Waterway. We are presently seeking to address these and related issues in an ongoing revision of the Camp Lejeune Complex Master Plan. However, additional emphasis and staff support should be placed on the encroachment program at all levels along with increased coordination with local community planning.



Establishment of a regional forum is timely--I look forward to the continued development of the East Coast Regional Review Board.


Most respectfully,

L. H. BUEHL Brigadier General, U.S. Marine Corps

Lieutenant General G. B. Crist
Deputy Chief of Staff for
Installations and Logistics
Headquarters Marine Corps
Washington, DC 20380

Drafter: B. Alexander/Mr. Elston


Typist: H Foster FAC 1Nov84



10.26.83

From: Commanding General

ACOS Facilier Prepare that response please. I concur such a forum could be helpful. Cite the three encrockment comes we are now contending with - . Hed 19 Verma · HW # 24 By fors - The developer to around Brown 2 Islam and new Rener Inlet Like to have 15 Wich of Movember 17






Dear Lou:

Over the past several years there has been a dramatic increase in the number of serious encroachment and environmental problems facing the entire Marine Corps throughout the world. Major land use, environmental and air space encroachments have occurred at almost all of our installations. These encroachments have produced an accumulative effect of reducing the Marine Corps ability to properly train its Marines for their combat role. This very serious trend has been further exacerbated by the emerging requirements for expanded training areas and ranges to support new weapon systems and equipment now being introduced into our operating forces.

The West Coast Marine Corps installations have felt the brunt of the current encroachment pressure to date, but these pressures have now spread to all Marine Corps installations. In recognition of West Coast problems Commanding General, 3rd MAW, recommended the establishment of a regional review board to address on a regional basis the problems of encroachment on their installations and operations. The charter for this board is currently being prepared by my staff. The proposed board would be made up of general officers representing the Major West Coast Marine Corps installations and commands. Initial legal support would be provided by Counsel, Marine Corps Western Bases, but we envision a dedicated full-time billet in the future. Staff support would be supplied by the Community Planning and Liaison Office, COMCABWEST. It would meet at least quarterly and the chairman would be the most senior member.



The board's principle function is to identify encroachment issues and formulate recommendations to solve the problems. If help is needed from Headquarters, the board's recommendation would be sent to the Washington Encroachment Group at Headquarters Marine Corps, for resolution.

Since General Kelley has approved the West Coast Regional Review Board establishment, I thought it would be in the best interest of the Marine Corps to explore the development of a East Coast Regional Review Board. If established it would act as an early warning mechanism to avoid many of the major community and environmental issues we ...w face at our West Coast activities.

In order to improve the Marine Corps' stance on issues of importance to our installations' continued operations in the future, I request you consider my proposal and provide comments to me by 9 November I can quickly finalize and implement this valuable management tool.


Best Wishes,

GEORGE B. CRIST

prac &

Lieutenant General, U. S. Marine Corps
Deputy Chief of Staff for
Installations and Logistics

Brigadier General Louis H. Buehl III, USMC Commanding General Marine Corps Base Camp Lejeune, North Carolina 28542-5001



· 2d MAR DIV Suleminion


EAST COAST REGIONAL REVIEW BOARD 4-5 JUN 85

FOCUS: Set course for future action.


- 1. Consensus on objectives.
- 2. Identify organization/structure for proactive approach.
- 3. Determine resources to support program.
- 4. Identify near term/future issues.

Fundamental to the above is an understanding of the "Forces" at work that are the source of the problem:

- Population Dynamics
 - * Shift from Rural to Urban
 - * "Sunbelt" migration
 - * Retirement/Vacation/Recreation trends
- Environmental Legislation
 - * Wetlands, Wildlife, Waste Disposal, Historic Resources
 - * Interagency Consultation Requirements
 - * Attendant loss of military authority over land use issues
- What is happening DOD wide?
 - * Learn from mistakes of others
 - * Knowledge will support development of an encroachment planning strategy
- Vulnerability to encroachment signaled by
 - * Mission change, e.g. away from amphib
 - * Population Growth
 - * Withdrawn Lands
 - * Dependant Infrastructure
 - * Remote Location
 - * Ineffective Community Interface
 - * Ineffective Intergovernmental Coordination



- Land Use Issues for Camp Lejeune, NC
 - * Encroachment
 - -- West Onslow Beach Development
 - -- Waterway Traffic (Safety/Firing Interruptions)
 - -- Airspace Restrictions
 - -- Highway 17 Bypass (Jax/Verona)
 - -- Private Developments along base perimeter
 - * Environmental
 - -- Endangered Species
 - -- Pollution Abatement
 - -- Coastal Zone Management
 - -- Noise Pollution
 - -- Archeological/Historical



MANUTANIA



Intracoastal Waterway Traffic Problem

Encl: (1) LCDF Range Requirements (Annually) (2) Costs Associated With Off-Base Training

- ₱. Ranges G-5, G-6 and G-7 have been active for large caliber, direct fire (LCDF) weapons for more than 20 years.
- 2. Over the years, the practice of closing the AIWW for one hour periods to allow live firing has evolved and remains the current practice today.
- D. The closure = affected through Notices to Mariners, published by the U. S. Army Corps of Engineers in Wilmington.
- Enforcement accomplished by the Navy boat crew range safety boats positioned at the north and south boundary of the surface danger zones (SDZ) in the AIWW.
- Title 33, U. S. Code, paragraph 3, clearly delegates authority to close the Atlantic Coast Sector (ACS) during live firing to the CG, MCB, however, the same authority does not apply to the AIWW.
- 6. The Requests for Notices to Mariners, routinely sent by MCB Range Control to U. S. Army COE, have been accepted, published and through legal precedence, effectively closed the AIWW during live firing.
- ?. With Recent, new LCDF weapon systems added to the FMF inventory, utilization of the "G" ranges has continued to increase; thereby highlighting the disruptive effect of going into a "check fire" every hour for the AIWW traffic.
- Local radio, TV, and newspaper media have been informed of MCB operations over navigable waters and the Commanding General's ongoing examination of the subject.
- on the subject and have pledged their support for one of the alternative solutions: closure of the AIWW for 2 or 4 hour periods, depending upon type live firing training.
- 2. Both Range Control Officer and Staff Judge Advocate have discussed the expanded closure of the AIWW proposal with the COE District Engineer and his regulatory/legal branch. Cooperation and support have been assured.

And I for a printer of the second of the contract of the contr

P. wer the veeps time aratics office of the for the for cost of the portion of the corrections of the corrections the corrections of the corrections the corre

And the second of the second o

entropies to else Same Allanti. Coast Sept a (1964) auriguality a sitia actività della controlità della cont

A service of the service of

- During recent, past meeting of the Range Facility Management Committee all users have requested additional LCDF range time. Enclosure (1) summarizes annual LCDF range requirements.

18. Dirich i cent, mat melice of the land entities was solding and consideration of the solding and consideration of the sold of the sold

FAA Dispace restrictions on Artillery foring

- Artillery firing is limited to maximum allitude 17,999 feet

 This is authorized within Restricted Arispace 5306D.

 Artillery can only fire from justo areas under a restricted air space.

 Ot Camp Lejeune, Verona Loop training areas not under restricted airspace.

 Because of above artillery is limited to east side of base

FAA Ariognes restaining on Mathering General
. Antillary forms in handled to a stampen all till 17, 999 fort
" Tive so restained withen Rechard Herosona 63060.
· Astalland the willy fire head pute acres while a restlerated according
* It Comp Regions , Caron Land Transmiss not under return the major
. Escares & abone artilling in South to east wide of lower

Expanded FAA auspace restrictions of artillery foring


- · april 85 request submittel for modification to aurgase R5306D and
- · Modification submitted would cover Verous food areas. · Modification would extend may allitude to 29,000 feet.
- · Wolification would bauble M198 and 8" high angle firming
- · COM CAB EAST Supports modifications
 · Brownsal forwarded to FAA
- · CON CAB EAST 2911332 May 85 to CMC stated in part --- after subsequent in formal negotiation with FAA, this HQ has Officially responded to FAA with counter proposals That would effectively retain the special Use A inspace (SVA) to accomplish same training as is now being accomplished and would to accomodate additional gunsights and higher allitude artillery foring

English Fra mapin withiting of willing from · agrice 85 request submitted for mobile colon to surgar P. 13020 m. Model when submoth would count hours book and Moderation would extend was alleted to salver test Mod Visation would haveled MIRR and 8" hand smalled COMERCENT Surports was a seen of * CONCAR EAST 2911 53 2 Planes to CHIC alabe - in sent The without with a firm of war work on in Strain the first of the arts maybe to the the party of the formation of th werten some the heral that was a last to days which it

List of Current and Potential Encroachment Problems Facing East Coast Commanders

1 Tragsopas Safety constraints and firing interruptions caused by traffic on the Atlantic Intracoastal Waterway. NREA + Presence of endangered species. + Private development along base perimeter. + FAA airspace restrictions on artillery firing. + Construction of highway bypasses through the base. Facilities + Expanded FAA airspace restrictions on artillery + Public recreational demands for the beaches. Facilities + Private development in noise sensitive areas. Facilities + Land use limitations for archaeological and Facilities a historical protection. Population Growth. 102-West Onslow Beach Development Pollution Abatement including noise. · Coastal Zone Management. Continued Use of Port Facilities at Moorehead City when present lease expires. - Mid-Atlantic Electronic Warfare Range (MAEWR) development and special use air space (MOAs). - Encroachment on Bombing Ranges and HCALF, Bogue. - Airspace and Training Route Constrictions/Restrictions.

- MCB CLNC - 29 Mar. Div - OTHER



POINT PAPER

Subj: Artillery Firing Restrictions (FAA Airspace, Blast Focus)

- 1. In the past, artillery firing was restricted by "Blast Focus." During the summer 1984 the CG, MCB directed we "lean forward in the foxhole" on this restriction. Since that time Range Control has continued to increase the daily blast focus (lessen the firing restriction) to the point where, for all practical purposes, no restriction applies. There have been no additional complaints of noise or shock wave damage from either military or neighboring civilian personnel. The revised range SOP has deleted the blast focus requirement.
- 2. Currently, artillery firing is limited to a maximum altitude of 17,999 feet, as authorized within Restricted Airpsace 5306D. Additionally, artillery can only fire from/into areas under a restricted airspace. At Camp Lejeune the Verona Loop training areas are not under a restricted airspace; thereby limiting artillery to the east side of the base. In April 1985 a request for modification to R5306D & R5306E was submitted to cover Verona Loop and to extend the maximum altitude to 29,000 feet (to handle the M198 and 8" high angle firing). COMCABEAST and CG, MCAS, CPNC support this modification and have forwarded the proposal to the FAA.

SET TO THE

This wrillow thein westerense (BAA Wireserry Mart Forne)

It like to a strength or finish was contricted to "eleit coue. Y Curing the squarer 1984 the CG. MCD directed we "loom forward in the crack of twice restriction. Since that time want forward in the cout of the daily plant formally each too increase the daily plant formally each too the coint where, who ellipsed the coint when here have been no accided purposes, no respection applies. There have been no ellipsed for labors of noise or shoot wave denace from either will the or relief bands formally civilian operations. The reviews bands that blast focus requirement.

e. Curroully, estilling fighted to listical to a maximum alkitude of the continuation of the continuation

Acos Try & ops ACOS ING + 07.


BL voted to support our

MEMORANDUM instratue on 3.6.85 President From: To: Members of the Board of Directors of The Chamber of February 26, 1985 Date: Re: Proposed Changes on the Closing of the Intracoastal Waterway At the last board meeting, I mentioned to you that I was to attend a briefing concerning certain proposed changes in the closing of the Intracoastal Waterway during training exercises at Camp Lejeune. This briefing was held on Friday, February 15, 1985, and was attended not only by myself but also by members of the Board of County Commissioners, the county attorney, Roger Moore, the county manager, Rick Leary, former Department of Transportation member, Louis Sewell, as well as other representatives of the civilian community. At the present time the waterway routinely closes for one-hour intervals during live fire training exercises. Under the proposed changes, the waterway would be subject to closure for periods of up to four hours. The purpose of this change is to permit a number of additional training exercises at Camp Lejeune which, without these changes, could only be achieved at other military locations such as Fort Pickett, Virginia, Twenty Nine Palms, California, Fort Bragg, North Carolina, as well as other facilities located other than at Camp Lejeune. There would result significant savings of taxpayer monies if these changes were implemented. At the present time the base has not put the extended closure periods into effect. Although the Commanding General has jurisdictional control of the Intracoastal Waterway and the legal authority to close navigable waters within the boundaries of the base to ensure

At the present time the base has not put the extended closure periods into effect. Although the Commanding General has jurisdictional control of the Intracoastal Waterway and the legal authority to close navigable waters within the boundaries of the base to ensure safety, he has decided to first give us, the base neighbors, an opportunity to provide comments concerning the impact of such a policy. Since the one hour closure will still be used when adequate to accomplish training objectives, and the two or four hour closure will be infrequent, the impact should be minimal. The base, of course, will continue to publish advance Notices to Mariners and the news media as to live firing times and places.

In view of the above, I believe it would be appropriate for this matter to be discussed at our next board meeting with the end result being the approval of a resolution or policy statement to the base either in favor or not in favor of these proposed changes.

In the interim, should any of you have any questions concerning this matter, please do not hesitate to contact me at 455-3637.



1110200

11102 TRNG/OPS 18 NOV 1985

From: Commanding General, Marine Corps Base, Camp Lejeune To: Deputy Chief of Staff for Training, Headquarters U. S. Marine Corps, Washington, DC 20380-0001

Subj: ATLANTIC INTRACOASTAL WATERWAY (AIWW) TRAFFIC CONTROL

Ref: (a) Title 33 U S Code of Federal Regulations (U S Coast Pilot 4 Section 204.5b)

Encl: (1) CG MCB ltr TRNG/OPS 11102 dtd 4 Jun 85

(2) Title 33 U S Code of Federal Regulations Section 204.5b (extracts)

(3) Dept of the Army Wilmington Dist Corps of Engineers ltr SAWCO-E dtd 5 Jul 85

- 1. Since we have discussed the subject on the phone a couple of times I thought I would follow up with a letter spelling out the assistance you and your staff might provide. Although our current procedures for temporarily closing the waterway are not in immediate jeopardy, the initiative to extend the closures could backfire and bring the whole process to a halt with a severe impact on live fire training with the .50 caliber machine gun, the LAV's 25mm gun and tank main gun. The following paragraphs and enclosures provide the background and highlight our problem.
- 2. In June 1985, the Commanding General, Marine Corps Base, Camp Lejeune submitted a request to the District Engineer, Army Corps of Engineers in Wilmington, enclosure (1), which proposed an expanded closure of the AIWW. This proposed change to the reference, an enclosure to the letter, would allow the waterway to be closed for periods of two or four hours when certain types of live fire training were underway. Enclosure (2) is the current regulation.
- 3. The District Engineer's response was not favorable (enclosure (3)). He pointed out that the reference did not actually authorize any closure of the AIWW except in extreme emergencies; however he agreed (since he has in fact supported these delays for many years) not to take any immediate action on the present policy of one-hour closures. Additionally he pointed out (1) that such closure may be beyond the authority of the Secretary of the Army and (2) that the State of North Carolina, Division of Coastal Management would need to be involved in the decision process.

\$ NOV 1995

Aromi Compending General, Marine Coros Dase, Camurio auno. Toka Desity Chist of Steff for Continue, Austonistars - Commenter and Commenter and

Person for Tinger 33 p. A. Code of Enjeral Househortons (U.S.)

Solver of the first transfer of the following sections of the first transfer of the firs

eres it a laborio della religioni york ere is 1.5° (5). E luga e especiale della compania

Alegio a capeta and period and antique of the control of the contr


The country of the contract of

3. The Coeffee Cartification of the personal functions (a clear of the coeffee) and the coeffee cartification of the cartification of the coeffee cartification o

they include portions of such bodies of water as Delaware Bay, Chesapeake Bay, the Potomac River, Lake Michigan and both the Atlantic and Pacific Oceans.

As mentioned above, my primary responsibility is to ensure facilities of this installation are available to train Fleet Marine Forces for combat. Nevertheless, by closing the Waterway only occasionally in a manner which provides notice to interested mariners, I intend to strike a reasonable balance between the conduct of efficient training operations, the safety of all concerned, and the interests of citizens trayeling the Waterway.

L. H. BUEH





UNITED STATES MARINE CORPS

Marine Corps Base Camp Lejeune, North Carolina 28542-5001

IN REPLY REFER TO:

TRNG/OPS 11102 4 June 1985

From: Commanding General, Marine Corps Base, Camp Lejeune,

North Carolina

To: District Engineer, U.S. Army Corps of Engineers, Wilmington

District

Subj: ATLANTIC INTRACOASTAL WATERWAY (AIWW) TRAFFIC CONTROL.

Ref: (a) Title 33 U. S. Code of Federal Regulations, Part 204

Encl: (1) Camp Lejeune Special Maps


(2) Title 33, U.S. CFR (U.S. Coast Pilot 4, Sec 204.56) Revision

- 1. Marine Corps Base, Camp Lejeune is the world's most complete amphibious training base and the home of the Second Marine Division. Due in part to the ability to train with live ammunition on Camp Lejeune's ranges, Marines stationed here develop combat arms techniques which enable them to carry out their national defense responsibilities worldwide. As the Commanding General of Marine Corps Base, Camp Lejeune, my responsibilities include the efficient management of our many training ranges in a manner which ensures mission accomplishment, safety and environmental protection and which balances the competing needs and expectations of the general public.
- 2. The Atlantic Intracoastal Waterway in the Camp Lejeune vicinity separates the mainland from the tidal marshes and barrier islands. For four and one-half miles the Waterway actually crosses 3 training ranges used for live firing exercises for over forty years. These ranges support large caliber direct-fire (LCDF) weapons such as:


.50 cal machine guns, Dragon and TOW missiles, 105mm tank main guns, 25mm chain guns, and artillery direct fire (105mm/155mm/8")

Enclosure (1) depicts the location of these ranges (G-5, G-6, G-7) and their surface danger zones (SDZ), which extend over the AIWW and into the Atlantic Coast Sector(ACS).

3. Over the years, the practice of closing the AIWW for one hour periods to allow safe, live firing has evolved and remains the current practice today. This closure is effected through Notices to Mariners, published by the U. S. Army Corps of Engineers (COE) in Wilmington, and physically by the Navy Boat Crews range sarety boats positioned in the AIWW at the north and south boundary of the SDZ (see map). That portion of the SDZ within the ACS is closed by Notices to Mariners and periodically patrolled by the Navy Boat Crew and U. S. Coast Guard craft from the Swansboro station.




- 4. The reference clearly delegates authority to close the ACS during live firing to the Commanding General, Marine Corps Base, Camp Lejeune. However, this same clear authority does not specify the AIWW. Nonetheless, requests for Notices of Closure have been accepted, published and through legal precedents, effectively closed the AIWW during live firing.
- 5. With recent, new LCDF weapon systems added to the Fleet Marine Force, utilization of these ranges has continued to increase; thereby highlighting the disruptive effect of going into a "check fire" every hour for an hour due to boat traffic on the AIWW. At present, no boat is delayed longer than one hour while traveling the AIWW, and unrestricted travel is permitted during non-military use.
- 6. Due to the size, configuration and boundary encroachment of Camp Lejeune, repositioning these ranges and their attendant SDZs is infeasible. Similarly, sending units off post to conduct LCDF training is infeasible and cost prohibitive. Of the alternatives available to me to achieve more cost effective and efficient training when larger mechanized systems -- such as tanks, armored vehicles, and amphibious assault vehicles -- are firing live ammunition, the proposal to close the AIWW for two and four hour periods is the most suitable.
- 7. This proposal was briefed on site to you and several local community leaders from the Jacksonville/Onslow County area earlier this year. All have pledged their support for the proposal. These longer closures would be implemented less frequently than current practice, would occur at standard predictable hours, and would avoid seasonal peak uses of the AIWW. Moreover, the added cost effectiveness of the training under these conditions would save the taxpayer significant sums.
- 8. In order to implement this option, request the reference be clarified and rewritten as proposed at enclosure (2). In addition to providing for closures of the AIWW, the language of the proposal has been updated to include specific safety procedures for each of the Marine Corps firing ranges involving navigable waters:
 - a. New River and its eight sectors,
 - b. Atlantic Ocean in vicinity of Bear and Brown Inlet,
 - c. Atlantic Ocean east of New River Inlet.
- d. Inland waters and the AIWW between Bear Creek and Onslow Beach Bridge.
- 9. Finally, it is relevant to note Title 33 U.S. Code 3 specifically provides for regulations which prevent injuries from target practice on navigable waters such as the Atlantic Intracoastal Waterway as being in the interest of national defense. There are approximately 76 published danger zones on navigable waters published in 33 Code of Federal Regulations, Part 204, and

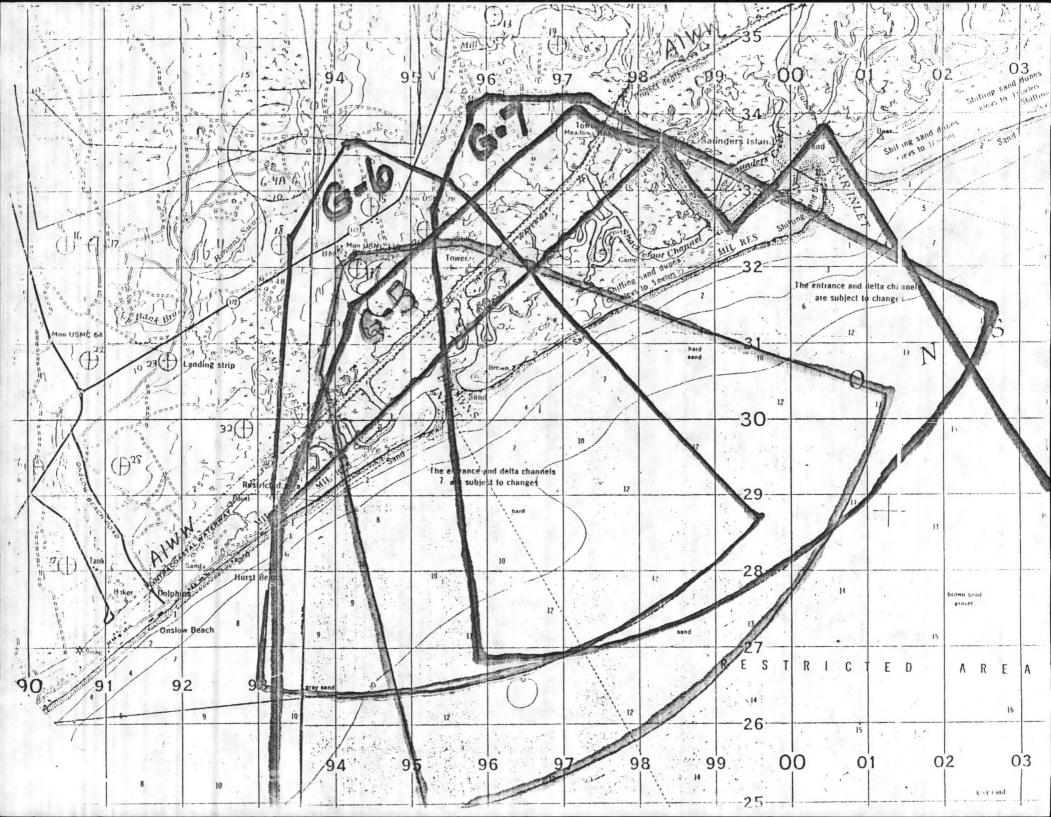


they include portions of such bodies of water as Delaware Bay, Chesapeake Bay, the Potomac River, Lake Michigan and both the Atlantic and Pacific Oceans.

As mentioned above, my primary responsibility is to ensure facilities of this installation are available to train Fleet Marine Forces for combat. Nevertheless, by closing the Waterway only occasionally in a manner which provides notice to interested mariners, I intend to strike a reasonable balance between the conduct of efficient training operations, the safety of all concerned, and the interests of citizens traveling the Waterway.


L. H. BUEH






1	

- 204.56 New River, N.C., and Vicinity; Marine Corps Firing Ranges.
 (a) Marine Corps firing ranges at Marine Corps Base Camp Lejeune,
 North Carolina involving waterways are grouped into four major
 areas; (1) New River and its eight sectors, (2) Atlantic Ocean in
 vicinity of Bear and Brown Inlet; (3) Atlantic Ocean east of New
 River Inlet, and (4) Inland waters and the Atlantic Intracoastal
 Waterway between Bear Creek and Onslow Beach Bridge. The boundaries
 and regulations for each area are described below. Note: All
 bearings in this section are referred to true meridian.
- (b) New River. The firing ranges include all waters to the high waterline within eight sections described as follows:
- (1) Trap Bay Sector. Bounded on the south by a line running from Cedar Point 280° to New River Light 70°, thence 254° to Hatch Point; and on the northwest by a line running from Wilkins Bluff 232 to Hall Point.
- (2) Courthouse Bay Sector. Bounded on the southeast by the northwest boundary of the Traps Bay Sector and on the west by Sneads Ferry Bridge.
- (3) Stone Bay Sector. Bounded on the east by Sneads Ferry Bridge and on the north by a line running from a point on the east side of New River opposite the head of Sneads Creek 291° 30° to the south side of the mouth of Stone Creek.
- (4) Stone Creek Sector. The northwest portion of Stone Bay, bounded on the south by the north boundary of the Stone Bay Sector; and on the east by longitude $77^{\circ}26^{\circ}$.
- (5) Grey Point Sector. Bounded on the south by the north boundary of the Stone Bay Sector; on the west by the east boundary of the Stone Creek Sector; and on the northeast by a line running from Town Point 113 to the south side of the mouth of French Creek.
- (6) Farnell Bay Sector. Bounded on the south by the northeast boundary of the Grey Point Sector, including Wallace Creek up to longitude 77° 22′; and on the northwest by a line running from Paradise Point 243° 30′ to Ragged Point.
- (7) Morgan Bay Sector. Bounded on the south by the north boundary of the Farnell Bay Sector, including Wallace Creek up to longtitude 77°22′; and on the northwest by a line running from Paradise Point 243°30′ to Ragged Point.
- (8) Jacksonville Sector. Bounded on the southeast by the northwest boundary of the Morgan Bay Sector, including Southwest Creek up to the point where it narrows to 200 feet in width, and Northeast Creek up to longitude 77° 23′30"; and on the north by an east-west line passing through New River Day Beacon 41.
- (c) The regulations. (1) Sailing vessels and any watercraft having a speed of less than 5 knots shall keep clear of any closed



- 204.56 New River, N.C., and Vicinity; Marine Corps Firing Ranges.

 (a) Marine Corps firing ranges at Marine Corps Base Camp Lejeune,
 North Carolina involving waterways are grouped into four major
 areas; (1) New River and its eight sectors, (2) Atlantic Ocean in
 vicinity of Bear and Brown Inlet; (3) Atlantic Ocean east of New
 River Inlet, and (4) Inland waters and the Atlantic Intracoastal
 Waterway between Bear Creek and Onslow Beach Bridge. The boundaries
 and regulations for each area are described below. Note: All
 bearings in this section are referred to true meridian.
- (b) New River. The firing ranges include all waters to the high waterline within eight sections described as follows:
- (1) Trap Bay Sector. Bounded on the south by a line running from Cedar Point 280° to New River Light 70°, thence 254° to Hatch Point; and on the northwest by a line running from Wilkins Bluff 232 to Hall Point.
- (2) Courthouse Bay Sector. Bounded on the southeast by the northwest boundary of the Traps Bay Sector and on the west by Sneads Ferry Bridge.
- (3) Stone Bay Sector. Bounded on the east by Sneads Ferry Bridge and on the north by a line running from a point on the east side of New River opposite the head of Sneads Creek 291° 30° to the south side of the mouth of Stone Creek.
- (4) Stone Creek Sector. The northwest portion of Stone Bay, bounded on the south by the north boundary of the Stone Bay Sector; and on the east by longitude 77° 26°.
- (5) Grey Point Sector. Bounded on the south by the north boundary of the Stone Bay Sector; on the west by the east boundary of the Stone Creek Sector; and on the northeast by a line running from Town Point 113° to the south side of the mouth of French Creek.
- (6) Farnell Bay Sector. Bounded on the south by the northeast boundary of the Grey Point Sector, including Wallace Creek up to longitude 77°22′; and on the northwest by a line running from Paradise Point 243°30′ to Ragged Point.
- (7) Morgan Bay Sector. Bounded on the south by the north boundary of the Farnell Bay Sector, including Wallace Creek up to longtitude 77°22′; and on the northwest by a line running from Paradise Point 243°30′ to Ragged Point.
- (8) Jacksonville Sector. Bounded on the southeast by the northwest boundary of the Morgan Bay Sector, including Southwest Creek up to the point where it narrows to 200 feet in width, and Northeast Creek up to longitude 77° 23′30"; and on the north by an east-west line passing through New River Day Beacon 41.
- (c) The regulations. (1) Sailing vessels and any watercraft having a speed of less than 5 knots shall keep clear of any closed




vessels propelled by mechanical power at a speed greater than 5 knots may enter the sectors without restriction except when the firing signals are being displayed.

These firing signals will be red flags or streamers flown from flag poles located at latitude 34° 34′10″, longitude 77° 21′06″ for Traps Bay Sector; latitude 34° 34′12″, longitude 77° 21′38″ for Courthouse Bay Sector; latitude 34° 35′40″, longitude 77° 26′11″ for Stone Bay Sector; latitude 34° 36′38″, longitude 77° 26′46″ for Stone Creek Sector; latitude 34° 39′04″, longitude 77° 20′38″ for Grey Point Sector; latitude 34° 39′04″, longitude 77° 20′38″ and/or latitude 34° 39′54″, longitude 77° 21′24″ for Farnell Bay Sector; and lititude 34° 43′00″, longitude 77° 24′57″ and latitude 34° 43′00″, longitude 77° 24′57″ and latitude 34° 43′00″, longitude 77° 24′57″ for Morgan Bay/Jacksonville Sector.

When these signals are displayed, vessels shall clear the closed sectors immediately and no vessels shall enter such sectors until the signals indicate that firing has ceased.

- (2) Firing will take place both day and night at irregular periods throughout the year. When night firing is being done in any sector, flashing red lights will be illuminated at the applicable flag poles described in the preceeding regulations, or on warning signs erected in the New River.
- (3) Two days in advance of the day when firing in any sector except the Stone Creek sector is scheduled to begin, the enforcing agency will warn the public of the contemplated firing, stating the sector or sectors to be closed, through the public press and the United States Coast Guard and, in the case of the Atlantic Ocean sector, the Cape Fear Pilots Association at Southport, and the Pilots Association at Morehead City, North Carolina. The Stone Creek sector may be closed without advance notice.
- (d) Target and bombing area in the Atlantic Ocean in vicinity of Bear Inlet (1) the water within an area described as follows: Beginning at latitude 34° 37′32", longitude 77° 12′03"; thence to latitude 34° 36′58", longitude 77° 11′25"; thence to latitude 34° 34′44", longitude 77° 10′35"; thence to latitude 34° 32′27", longitude 77° 06′30"; thence to latitude 34° 28′55", longitude 77° 15′05"; thence to Onslow North Tower at latitude 34° 34′50", longitude 77′ 15′10"; thence to the point of the beginning.
- (2) The regulations. Vessels may proceed along established waterways except during military training periods. Warning of military training periods will be given through Notices to Mariners and by displaying one hour prior to commencement a red danger streamer during daylight hours or a red light at night, from a flag pole 40 feet in height located at the U.S. Coast Guard Life Boat Station, Bogue Inlet, Swansboro, North Carolina, and from the observation tower 40 feet in height located at the northern end of Onslow (Hurst) Beach (Onslow North Tower). Prior to bombing and


-



firing operations, the area may be searched by plane. Watercraft in the area will be warned by aircraft "buzzing" of the impending target practice. Watercraft entering the area during live fire may also be warned by siren devices located atop the observation towers. Upon being so warned, vessels shall leave the area as quickly as possible by the most direct route.

Additionally, U. S. Navy safety boats will be positioned at the NE and SW limits on the Intracoastal Waterway during periods of live fire for the purpose of ensuring that traffic does not inadvertently enter the Danger Area during military use. During night firing red lights will illuminate warning signs at either end of the Danger Zone along the Intracoastal Waterway. During military use, boaters can expect a periodic delay before resuming transit of the waterway.

- (e) Target and missile area in Atlantic Ocean in vicinity of New River Inlet (1) The Atlantic Ocean east of New River Inlet within an area described as follows: The waters of the Atlantic Ocean within a sector bounded on the north by a line bearing 105 from latitude 34°37′25″ longitude 77°10′35″; on the east and south by the arc of a circle having a radius of 25,000 yards centered at latitude 34°34′15″, longitude 77°16′10″ and on the west by a line bearing 205 from latitude 34°32′37″, longitude 77°18′34″ and on the northwest by the shore.
- The Regulations: Vessels may proceed along the established waterways except during military training periods. Warning of military training periods will be given through Notices to Mariners and by displaying one hour prior to commencement a red danger streamer during daylight hours or a red light at night, from a flagpole 40 feet in height located at the U. S. Coast Guard Life Boat Station, Bogue Inlet, Swansboro, North Carolina, and from the observation tower 40 feet in height located at the southern end of Onslow (Hurst) Beach (Onslow South Tower). Prior to bombing and firing operations, the area may be searched by plane. Watercraft in the area may be warned by aircraft "buzzing" of the impending target practice. Additionally, safety craft may be stationed in the vicinity of New River Inlet and Bear Inlet to warn of impending target practice. Watercraft entering the area during live fire may also warned by siren devices located atop the observation towers. Upon being so warned, vessels shall leave the area as quickly as possible by the most direct route. Insofar as training requirements will permit, underwater explosions will be restricted in the Atlantic Ocean sector (described in paragraph (a) of the section) during the periods May 1 and June 5, inclusive, and November 22 to December 15, inclusive.
- (f) Inland waters in the Browns Inlet areas between Bear Creek and Onslow Beach Bridge over the Atlantic Intracoastal Waterway (1) The area. Navigable waters between Bear Creek and Onslow Beach Bridge to include all inlets, streams, bays, and water therein contained, bounded on the north by Bear Greek, on the east and south by the Atlantic Ocean, to the meridian 77°16′20″; thence by this paridian to latitude 34°34′31″; and thence by a line bearing 44°




from this point until the line intersects Bear Creek.


(2) The regulations. (i) Vessels may proceed through the Atlantic Intracoastal Waterway in the area except during military training periods at which times the Atlantic Intracoastal Waterway is closed to commercial and recreational use. Warning of military training will be given through Notices to Mariners and by displaying one hour prior to commencement a red danger streamer during daylight hours or a red light at night, from a flag pole 40 feet in height located at the U. S. Coast Guard Life Boat Station, Bogue Inlet, Swansboro, North Carolina, and from the observation tower 40 feet in height located at the northern end of Onslow (Hurst) Beach (Onslow North Tower) and from the observation tower at the northern end of the area near Bear Creek (Bear Tower). Prior to bombing and firing operations, the area may be searched by plane. Watercraft in the area will be warned by aircraft "buzzing" of the impending target practice. Watercraft entering the area during live fire may also be warned by siren devices located ator the observation tower. Upon being so warned, vessels shall leave the area as quickly as possible by the most direct route.

Additionally, U. S. Navy safety boats will be positioned at the NE and SW limits on the Intracoastal Waterway during periods of live fire for the purpose of ensuring that traffice does not inadvertently enter the Danger Area during military use. During night firing red lights will illuminate warning signs at either end of the Danger Zone along the Intracoastal Waterway. During military use, boaters can expect a periodic delay before resuming transit of the waterway. In addition to Notices to Mariners, the Navy Safety boats monitor Marine Band Radio, Channel 16, and may be contacted for traffic advisory (call sign "Navy Boat Crew").

- (ii) All navigable waters in the area between the south bank of Bear Creek and the north bank of the north connecting channel between the Atlantic Intracoastal Waterway and Browns Inlet shall be closed to navigation at all times. There are highly sensitive, unexploded projectiles within the limits of this area.
- (iii) Vessels may proceed through the north connecting channel and the south connecting channel (Banks Channel) in the area between the Atlantic Intracoastal Waterway and Browns Inlet to the Atlantic Ocean except during military training periods, at which times the channels are closed to commercial and recreational use. Caution should be used when proceeding through these waters due to the presence of unexploded projectiles lying in this area.
- (iv) Navigable waters in the area between the south connecting channel (Banks Channel) leading to Browns Inlet and Onslow Beach Bridge on both sides of the Atlantic Intracoastal Waterway are open to unrestricted navigation except during military training periods, at which times they are closed to commercial and recreational use. An unknown element of risk exists in this area due to the possible presence of unexploded projectiles.



- (v) Vessels having specific authority from the Commanding General, Marine Corps Base, Camp Lejeune, North Carolina, may enter the area.
- (g) Enforcing agency. The regulations of this section shall be enforced by the Commanding General, Marine Corps Base, Camp Lejeune, North Carolina or his authorized representatives.



inadvertently entered the area shall immediately leave the area.

(2) Target and bombing areas. The areas described in paragraph (b) (1) and (2) of this section will be used as a target and bombing area for both 5 day and night operations. No use will be made of the area described in paragraph (b) (1) of this section for target and bombing operations during the period 30 days prior to and during the annual duck hunting season as established by the State of North Carolina. 10 Dummy ammunition, waterfilled or smoke bombs, and inert rockets will be used, except during wartime when live ammunition, bombs, and rockets may be used. The areas will be open to navigation except conducted by naval aircraft. In area B described in paragraph (b) (2) of this section the placing of nets, traps, buoys, pots, fishponds, stakes, or other equipment which may interfere with target vessels operating in the area shall not be permitted. The areas will 20 be patrolled and vessels shall clear the area under patrol upon being warned by the surface patrol craft or when "buzzed" by patrolling aircraft. As a further means of warning vessels of naval aircraft operations in the area described in paragraph (b) (1) 25 of this section, a cluster of flashing red lights at night and a large red flag by day will be displayed from the range observation tower located in the approximate center of the shore side of this area.

(3) Naval Aviation Ordnance test area. The area 30 described in paragraph (c) of this section shall be closed to navigation except for such military vessels as may be directed by the enforcing agency to enter

on assigned duties.

(4) Enforcing agency. The regulations in this 35 section shall be enforced by the Commander Fleet Air Norfolk, and such agencies as he may designate.

§204.55 Pamlico Sound and adjacent waters, N.C.; danger zones for Marine Corps operations. (a) Bombing and rocket firing area in Pamilico Sound in 40 vicinity of Brant Island-(1) The area. The waters within a circular area with a radius of 3.0 statute miles having its center on the southern side of Brant Island at latitude 35°12'30", longitude 76°26'30".

(2) The regulations. The area shall be closed to 45 navigation at all times except for vessels engaged in operational and maintenance work as directed by the enforcing agency. Prior to bombing or firing operations the area will be "buzzed" by plane. Upon being so warned vessels working in the area shall leave the 50

area immediately.

(b) Bombing, rocket firing, and strafing areas in Pamlico Sound and Neuse River-(1) The areas. (i) The waters within a circular area with a radius of 1.8 statute miles naving its center at latitude 50 02 12, 55 longitude 76°28'00'

(ii) The waters within a circular area with a radius of 0.5 statute mile having its center at latitude

35°00'30", longitude 76°29'50".

radius of 0.5 statute mile having its center at latitude 35'04'12", longitude 76'28'24"

(iv) The waters within a circular area with a

radius of 0.5 statute mile having its center at latitude 35°01'42", longitude 76°25'48"

(v) The waters within a circular area with a radius of 0.5 statute mile having its center at latitude

34°58'48", longitude 76°26'12"

(2) The regulations. (i) The areas described in paragraph (b)(1)(i) and (ii) will be used as bombing, rocket firing, and strafing areas. Live and dummy ammunition will be used. The areas shall be closed to navigation at all times except for such vessels as may be directed by the enforcing agency to enter on assigned duties. The areas will be patrolled and vessels "buzzed" by the patrol plane prior to the conduct of operations in the areas. Vessels which for periods when ordnance exercises are being 15 have been inadvertently entered the danger zones upon being so warned shall leave the area immediately.

> (ii) The areas described in paragraph (b) (iii), (iv), and (v) of this section will be used as bombing, rocket firing, and strafing areas. Practice and dummy ammunition will be used. All operations will be conducted during daylight hours, and the areas will be open to navigation at night. No vessel shall enter these areas during the hours of daylight without special permission from the enforcing agency. The areas will be patrolled and vessels "buzzed" by the patrol plane prior to the conduct of operations in the areas. Vessels which have inadvertently entered the danger zones upon being so warned shall leave the

areas immediately.

(c) Enforcing agency. The regulations of this section shall be enforced by the Commander, Marine Corps Air Bases, East, Cherry Point, North Caroli-

na, or his authorized representatives.

§204.56 New River, N.C., and vicinity; Marine Corps Firing Ranges. (a) Atlantic Ocean east of New River Inlet. The waters of the Atlantic Ocean within a sector bounded on the north by a line bearing 105° from latitude 34°37'25", longitude 77°10'35"; on the east and south by the arc of a circle having a radius of 25,000 yards centered at latitude 34°34'15", longitude 77°16'10"; on the west by a line bearing 205° from latitude 34°32'37", longitude 77°18'34", and on the northwest by the shore.

Note: All bearings in this section are referred to


true meridian.

(b) New River. The firing ranges include all waters to the high waterline within eight sections

described as follows:

- (1) Trap Bay Sector. Bounded on the south by a line running from Cedar Point 280° to New River Light 70, thence 254° to Hatch Point; and on the northwest by a line running from Wilkins Bluff 232° to Hall Point.
- (2) Courthouse Bay Sector. Bounded on the southeast by the northwest boundary of the Traps Bay Sector and on the west by Sneads Ferry Bridge.
- (3) Stone Bay Sector. Bounded on the east by Sneads Ferry Bridge and on the north by a line (iii) The waters within a circular area with a 60 running from a point on the east side of New River opposite the head of Sneads Creek 201°30' to the south side of the mouth of Stone Creek.

 (4) Stone Creek Sector. The northwest portion of



Stone Bay, bounded on the south by the north boundary of the Stone Bay Sector; and on the bast

by longitude 77°26'.

(5) Grey Point Sector. Bounded on the south by the north boundary of the Stone Bay Sector; on the 5 west by the east boundary of the Stone Creek Sector; and on the northeast by a line running from Town Point 113° to the south side of the mouth of French Creek.

(6) Farnell Bay Sector. Bounded on the south by 10 the northeast boundary of the Grey Point Sector, including French Creek up to longitude 77°20'; and on the north by a line running from Hadnot Point

285°30' to Holmes Point.

(7) Morgan Bay Sector. Bounded on the south by 15 the north boundary of the Farnell Bay Sector, including Wallace Creek up to longitude 77°22'; and on the northwest by a line running from Paradise

Point 243°30' to Ragged Point.

- (8) Jacksonville Sector. Bounded on the southeast 20 of beginning. by the northwest boundary of the Morgan Bay Sector, including Southwest Creek up to the point where it narrows to 200 feet in width, and Northeast Creek up to longitude 77°23'30"; and on the north Beacon 41.
- (c) The regulations. (1) Sailing vessels and any watercraft having a speed of less than 5 knots shall keep clear of any closed sector at all times after notice of firing therein has been given. Vessels 30 propelled by mechanical power at a speed greater than 5 knots may enter the sectors without restriction except when the firing signals are being displayed. When these signals are displayed, vessels shall clear the closed sectors immediately and no 35 vessels shall enter such sectors until the signals indicate that firing has ceased.

(2) Firing will take place both day and night at irregular periods throughout the year. Insofar as training requirements will permit, underwater explo- 40 sions will be restricted in the Atlantic Ocean sector (described in paragraph (a) of this section) during the periods May 1 and June 5, inclusive, and

November 22 to December 15, inclusive.

any sector except the Stone Creek sector is scheduled to begin, the enforcing agency will warn the public of the contemplated firing, stating the sector or sectors to be closed, through the public press and Atlantic Ocean sector, the Cape Fear Pilots Association at Southport, and the Pilots Association at Morehead City, North Carolina. The Stone Creek sector may be closed without advance notice.

(4) Towers at least 50 feet in height will be 55 steeted near the shore at the northeast and southwest limits of the Atlantic Ocean sector, and towers at least 25 feet in height will be erected near the starly shore at the upper and lower limits of each store a sed flag will be displayed on each of the wers marking the sector or sectors to be closed. time tiags will be displayed by 8:00 a.m., and will

be removed when firing ceases for the day. Suitable range markers will be erected indicating the bearings of the north and west limits of the Atlantic Ocean

(5) During the night firing, red lights will be displayed on the towers; and, in the case of the Atlantic Ocean sector, searchlights will be employed as barrier lights to enable safety observers to detect vessels which may attempt to enter the

danger zone.

(d) Target and bombing area in Atlantic Ocean in vicinity of Bear Inlet-(1) The water within an area described as follows: Beginning at latitude 34°37′32″, longitude 77°12′03″; thence to latitude 34°36′58″, longitude 77°11′25″; thence to latitude 34°37′44″, longitude 77°10′35″; thence to latitude 34°32′27″, longitude 77°06′30″; thence to latitude 34°28′55″, longitude 77°15′05″; thence to latitude 34°34′50″, longitude 77°15′10″; thence to the point

(2) The regulations. Vessels may proceed along established waterways except during military training periods. Warning of military training periods will be given through Notices to Mariners and by by an east-west line passing through New River Day 25 displaying one hour prior to commencement a red danger streamer during daylight hours or a red light at night, from a flag pole 40 feet in height located at the U.S. Coast Guard Life Boat Station, Bogue Inlet, Swansboro, North Carolina, and from observation tower 40 feet in height located at the northern end of Onslow (Hurst) Beach. Prior to bombing and firing operations, the area will be searched by plane. Watercraft in the area will be warned by aircraft "buzzing" of the impending target practice. Upon being so warned, vessels shall leave the area as


quickly as possible by the most direct route. (e) Inland waters in the Browns Inlet area between Bear Creek and Onslow Beach Bridge over the Atlantic Intracoastal Waterway-(1) The area. Navigable waters between Bear Creek and Onslow Beach Bridge to include all inlets, streams, bays, and water therein contained, bounded on the north by Bear Creek, on the east and south by the Atlantic Ocean, to the meridian 77°16′ 20"; thence by this (3) Two days in advance of the day when firing in 45 meridian to latitude 34°34'31"; and thence by a line bearing 44° from this point until the line intersects

Bear Creek.

(2) The regulations. (i) Vessels may proceed through the Atlantic Intracoastal Waterway in the the United States Coast Guard and, in the case of the 50 area without stopping except in cases of extreme emergencies.

> (ii) All navigable waters in the area between the south bank of Bear Creek and the north bank of the north connecting channel between the Atlantic Intracoastal Waterway and Browns Inlet shall be closed to navigation at all times. There are highly sensitive unexploded projectiles within the limits of this area.

(iii) Vessels may proceed through the north con-New River sector. On days when firing is to take 60 necting channel and the south connecting channel (Banks Channel) in the area between the Atlantic Intracoastal Waterway and Browns Inlet to the Atlantic Ocean without stopping during periods of



nonmilitary use. Caution should be used when proceeding through these waters due to the presence of unexplored projectiles lying in this area.

(iv) Navigable waters in the area between the south connecting channel (Banks Channel) leading 5 to Browns Inlet and Onslow Beach Bridge on both sides of the Atlantic Intracoastal Waterway are open to unrestricted navigation during periods of nonmilitary use. An unknown element of risk exists in this projectiles.

(v) Warning of impending military use of the area will be contained in weekly Notice to Mariners.

(vi) Vessels having specific authority from the Commanding General, Marine Corps Base, Camp 15 the periods when the rifle range is in use will be Lejeune, North Carolina, may enter the area.

(f) Enforcing agency. The regulations of this section shall be enforced by the Commanding General, Marine Corps Base, Camp Lejeune, North Carolina, or his authorized representatives.

§204.80 Archers Creek, Ribbon Creek and Broad River, S.C.; U.S. Marine Corps Recruit Depot Rifle and Pistol Ranges, Parris Island. (a) During the periods when the rifle and pistol ranges on Parris restricted to navigation:

(1) At the rifle range. Archers Creek between Broad River and Beaufort River and Ribbon Creek from Broad Creek entrance. The area is inclosed by

the following points:	
32°21′40″N.,	80°44′52″W.;
NGC 7 - CARL SERVICE ALL DESCRIPTION OF SERVICE AND A SERV	80°44′38″W.;
32°21′51″N.,	[P - P - P - P - P - P - P - P - P - P
32°21′54″N.,	80°44′41″W.;
32°22′01″N.,	80°44′21″W.;
32°22′08″N.,	80°44′15″W.;
32°22′15″N.,	80°44′07″W.;
32°22′17″N	80°44′05″W.;
32°22′20″ N.,	80°43′52″W.;
32°22′17″N.,	80°43′48″W.;
32°22′17″ N.,	80°43′47″W.;
32°21′44″N.,	80°43′28″W.;
	80°43′13″ W.:
32°21′30″ N.,	
32°20′55″ N.,	80°42′23″W.;
32°20′21″ N.,	80°42′24″ W.;
32°20′06″ N.,	80°42′43″W.;
32°20′12″N.,	80°43′01″W.;
32°20′18″ N.,	80°43′22″W.;
32°20′28″ N.,	80°43′33″W.;
32°20′30″ N.,	80°43′37″W.;
32°20′35″ N.,	80°43′41″W.;
and thence to point	00044/63//11/
32°21′40″N.,	80°44′52″W.

(2) At the pistol range. An area in Broad River inclosed by the following points:

32°19'27" N., 80°42'27" W .: 80°43'24" W .:. 32°18'57" N., 80°43′54" W. 32°19'39" N., 32°20′00″N., 80°43'36" W .: 80°43'15" W.

The area will be adequately marked by red flags for the convenience and protection of the general

(b) Firing over these ranges will normally take place between the hours of 6:30 a.m. and 5 p.m., Monday through Friday, and from 6 a.m. to 12 noon on Saturday, National holidays excepted, and at other times as designated and properly published by the Commanding General, Parris Island Marine Base.

(c) Vessels and other watercraft shall not enter the restricted waters when firing is in progress. At area due to the possible presence of unexploded 10 all other times these waters are open to navigation. Safety regulations shall be enforced at all times with the following specific precautions being provided by the Parris Island Marine Base:

(1) At the rifle range-Warning signs indicating posted at the entrances to Archers Creek and Ribbon Creek. Also the warning signs will be placed at the corners of the rifle range impact area.

(2) At the pistol range-Warning flag shall be 20 flown from top of a lookout tower with a sentry lookout during actual firing. Also a patrol boat shall be accessible for clearing the area and warning all approaching vessels of the danger zone area and the schedule of firing. During storms or similar emer-Island are in use, the following areas will be 25 gencies this area shall be opened to vessels to reach safety without undue delay for the preservation of life and property.

(d) The regulations in this section shall be enforced by the Commanding General, Marine Corps 30 Recruit Depot, Parris Island, South Carolina, and

such agencies as he may designate.

§204.81 Atlantic Ocean off Georgia Coast; air-toair and air-to-water gunnery and bombing ranges for fighter and bombardment aircraft, United States Air 35 Force. (a) The danger zones-(1) For fighter aircraft. An area approximately 30 miles offshore between Wassaw Sound and Brunswick, Georgia, described as follows: Beginning at latitude 31°55'30", longitude 80°24'00"; thence 90° true to longitude 80°16'00"; 40 thence southwesterly to latitude 31°10'00", longitude 80°43'00"; thence 270° to longitude 80°51'00"; and then northeasterly to the point of beginning.


(2) For bombardment aircraft. An area approximately 70 miles off shore between Savannah Beach 45 and Brunswick, Georgia, described as follows: Beginning at latitude 32°00'00". longitude 79°43'00"; thence 90° true to longitude 79°07'00"; thence southwesterly to latitude 31°10'00", longitude 79°24'00"; thence 270° true to longitude 80°00'00"; and thence 50 northeasterly to the point of beginning.

(b) The regulations. (1) The danger zones shall be open to navigation except when aerial gunnery or

bombing practice is being conducted.

(2) Prior to conducting each practice the entire the will be perfolled by sincreft to warn any watercraft found in the vicinity that such practice is about to take place. The warnings will be by "buzzing", i.e., by flying low over the watercraft. Any watercraft shall, upon being so warned, imme-60 diately leave the area designated and shall remain omiside the area until practice are censed

(3) The regulations in this a man shall be enforced by the Commanding Officer. 2d Bombard-





DEPARTMENT OF THE ARMY WILMINGTON DISTRICT, CORPS OF ENGINEERS P.O. BOX 1890 WILMINGTON, NORTH CAROLINA 28402-1890

IN REPLY REFER TO

SAWCO-E

5 July 1985

SUBJECT: Atlantic Intracoastal Waterway (AIWW) Traffic Control

Commanding General Marine Corps Base Camp Lejeune, NC 28542-5001

1. Reference:

- a. Your letter, TRNG/OPS, 11102, dated 4 June 1985, subject as above.
- b. Title 33 U.S. Code of Federal Regulations, Part 204 and Part 209.
- 2. This will acknowledge receipt of your request for changes to 33 CFR 204.56 that would include, if approved, the closure of the Atlantic Intracoastal Waterway (AIWW) for periods of 2 and 4 hours on an essentially daily basis.
- 3. On 25 March 1985, in my office, this matter was discussed with members of your staff, LTC F. J. Cizerle and LTC Higginbothom. LTC Cizerle explained your current practice of delaying traffic on the AIWW for an hour-on, hour-off basis during most weekdays throughout the year and the pending need to expand the on-off periods to 2 and 4 hours for 3 or 4 days each week for about 32 weeks each year. My staff and I expressed particular concern for two matters. First, the current hour-on/hour-off procedure is not authorized by the Federal Regulations which explicitly state "Vessels may proceed through the Atlantic Intracoastal Waterway in the area without stopping except in cases of extreme emergencies" [33 CFR 204.56(e)(2)]. Second, your request for the effective closure of a Congressionally designated Federal navigation channel on a regular basis for significant periods of time is a proposal without precedent and one which must receive very careful consideration and review by the public, the State of North Carolina, and the affected Federal agencies.
- 4. We agreed during our 25 March 1985 meeting to take no immediate action regarding your current practice of delaying traffic on an hour-on/hour-off basis during your military exercises. It should, however, be clearly recognized that such delays do not constitute the "extreme emergencies" specified in the Code of Federal Regulations, are undertaken at the risk of the Marine Corps Base, Camp Lejeune, and are beyond the authority granted to you by the Secretary of the Army through his approval of the current regulations. Our file reflects the expressed intent of the Marine Corps to not delay traffic on the AIWW when the regulations were requested in 1959 and approved in 1961. At the present time, we will continue to announce an

Annual Property of the Parket of the Parket

the term of the property of the control of the cont

THE CONTRACT OF THE CONTRACT O

Space in the second second to the second sec

1 - 10 - 11 - 11 - 1

. Availa de la cidas, carlo muit à permit de la convente de la con

. The control of the

This will asked that a retire of room request for absorber on 12 ope 200.0
 That could include, in retire of the asserts of the Atlantic lpt accessal.
 That could include, in retire of the asserticity will bests.

. The Strategic Land, in any office, this satisfy wit electrons with to have developed states and some states and states and states and states and some states and the states are states are states and the states are states are states are states are states and the states are states a

The circulations are control to the profit of the profit of the control of the co

interpolycommon we no provide a minister of sile of during and of the sile of

SAWCO-E
5 July 1985
SUBJECT: Atlantic Intracoastal Waterway (AIWW) Traffic Control

expected delay of about 1 hour in passage through the area until any appropriate changes in 33 CFR 204 regarding your current request can be made.

- 5. Your proposal to expand the alternating AIWW closures to 2 and 4 hour periods is, as already stated, without precedent in Congressionally designated navigation channels. It is not entirely clear that the authority of the Secretary of the Army pursuant to the provisions of Chapter XIX of the Army Act of 9 July 1918 or of Section 7 of the River and Harbor Act of 8 August 1917 extends so far as to significantly curtail the free and unobstructed use by the public of a Federal navigation channel authorized and designated by the Congress for such use. I have referred this question, by copy of this letter, to the Office of the Chief of Engineers. It will also be necessary for you to certify to the North Carolina Division of Coastal Management (NCDCM) that this proposal is consistent with the North Carolina Coastal Management Plan. My receipt of a concurrence from the State with your certification will be necessary prior to any final action on your request.
- 6. It is requested that you furnish an assessment of each of the changes you have proposed. Such an assessment should include detailed discussion of the nature and severity of the restrictions on public use of the various areas, with special attention given to precise descriptions and discussions of the differences you envision from what is now prescribed in the Code of Federal Regulations. It is anticipated that the NCDCM will require similar details in order to properly evaluate the impact of your proposal. This detailed assessment will be necessary prior to our further action on your request. If there are questions regarding its content or degree of detail, you should contact Charles W. Hollis, Chief of my Regulatory Branch.
- 7. I am prepared to assist you in any way I can in meeting your needs and objectives consistent with the above procedures, our mandate in law, and authority granted to me by the Secretary of the Army.

Wayne A. HANSON

Colonel, Corps of Engineers

Commanding

CF w/incoming corres:

DAEN-CWO-N

Division of Coastal Management North Carolina Department of Natural Resources and Community Development P. O. Box 27687 Raleigh, NC 27611-7687

Charles & Super

SANGO-S TUBJECT: Atlantic Intracoastal waterway (ALWW) Traffic Control

expected delay of about 1 hour in parange through the area until any appropriate changes in 33 OFR 204 regarding your current request can be made.

- J. Your proposal to expand the alternating ATW closures to 2 and 4 nour periods is, as already stated, without precedent in convressionally designated navigation enamels. It is not entirely clear that the authority of the Army presuant to the provisions of Chapter XIX of the Army Act or 9 July 1918 or of Section 7 of the River and Jarbor Act or 8 August 1917 extends so far as to significantly curtail the free and unobstructed use by the public of a Federal navigation channel authorized and designated by the Congress for such use. I have referred this question, by copy of this letter, at one Orlice of the Chief of angineers. It will also be necessary for you to critisty to the Jetti Carplina Division of Coastal Management Plan. My armoosal is consistent with the Morth Carplina Coastal Management Plan. My accept of a concurrence from the State with your destification will be necessary prior to any rined action on your request.
- O. It is requested that you furnish an asset sment of each of the changes you have promoted. Such an account of bull in Indo Stills discussion of the mature and severity of the restrictions on within as of the various areas, with special attention given to precise descriptions and procusions of the distances you envision from what is now prescribed in the Code of Tederal Regulations. It is anticipated that the MCD(S) will require similar details in order to properly evaluate the impact of you proposal. This that ted assessment will be necessary that to our retire action of your request. If there are questions regarding its doubted or decree of detail, you should coulted Charles W. Hollis, Chief of we should tory carren.
 - 7. I am prepared to assist you in my way I can in desting your useds and objectives consistent with the above procedure; our mendare in law, and authority granted to me by the Shored resident.

WAYNO M. BARSON

Colonel, corre of highneers

GR-w/incoming correct

ME-ONO-KIAG

Division of Coastal Management Morth Carolina Department of matter 1 Resources and Community Development P. O. 20x 2/08/

SAWCO-E

SUBJECT: Standing Operating Procedure for Range Conrol Operations (Range Control SOP)

by particular regulations for that area. Within 204.56, paragraph (a) describes the "Atlantic Ocean east of New River Inlet," paragraph (b) describes the "New River" and the eight restricted sectors, and then paragraph (c) sets forth the regulations for those areas. Next, paragraph (d)(1) describes the target and bombing area in the Atlantic Ocean in the vicinity of Bear Inlet, and paragraph (d)(2) sets forth the regulations for that area. Finally, paragraph (e)(1) describes the "Inland waters in the Browns Inlet area between Bear Creek and the Onslow Beach Bridge over the Atlantic Intracoastal Waterway," and paragraph (e)(2) prescribes the regulations for that area. It should be noted that the channel of the AIWW is not specified as "restricted" in any of these areas; indeed, paragraph (e)(2)(i) states that "Vessels may proceed through the Atlantic Intracoastal Waterway in the area without stopping except in cases of extreme emergencies." This exception of the AIWW is important and should be especially quoted in your Range Control SOP to avoid violations of Federal regulations by your officers who may routinely not allow vessels to proceed through the AIWW.

4. In my letter of 5 July 1985 reference c. above, I pointed out that your current routine closures of the AIWW for regularly scheduled firing exercises were not "extreme emergencies" and were therefore not authorized by the current regulations. I also requested additional information to assist us in processing your request to change the CFR to authorize your delay of vessels in the AIWW. Under the current regulations, you are responsible for enforcing all sections of 33 CFR 204.56, including assuring that vessels are not stopped in the AIWW except in cases of extreme emergencies. I have a similar responsibility to assure that the public rights of navigation are protected in all waters that are not otherwise regulated under Federal law or regulation. To continue to delay the traffic without authority places the Federal Government in a vulnerable position regarding the liability for the navigators costs or other damages resulting from the delays. In this regard, I believe that it is imperative that you pursue the necessary changes to the CFR to authorize your current practice of delaying the AIWW traffic for regularly scheduled firing exercises. As I pointed out in my earlier letter, I am prepared to assist you in this matter in any way I can. Please contact me or Mr. Charles W. Hollis, Chief of my Regulatory Branch.

Wayne A. Hanson

Colonel, Corps of Engineers

Commanding

SANCOVA:

SHaligor: Standing Operating Procedure for Range Connol Operations

by satisforder requilations for that mean minimal 200.55, pringrate (a) describes the "New River" and the eight restricted sectors, and then contagraph (c) gets forth the regulations for those areas. Next, paragraph (d)(1) isotrabes the target and bombing area in the Atlantic Ocean in the victuity of secribes the target and bombing area in the Atlantic Ocean in the victuity of few init, and paragraph (d)(2) sets forth the regulations for that area for the principle of the contagraph (d)(1) describes the "inland waters in the Atlantic area between Bear Greek and the Onsion Seach Bridge over the Atlantic littrecescal Waterway," and paragraph (d)(2) prescribes the Atlantic fat area. It should be noted that the channel of the ATW is not specified as "restricted" in any of these areas; indeed, paragraph (e)(2)(1) states that "Caseris may proceed through the Atlantic Intracoustal Materway in the area without stopping except in races of extreme amergencies." This exception of the ATW is important and should be sepecially quoted to your Range Control countiedly not allow vestals to proceed through the ATW.

Correct rottine closures of the ALL for regularly actionized out that your correct rottine closures of the ALL for regularly actionized by the were mot "extra demargancies" and were the regulations. I also requested additional information to assist ut in correct regulations. I also request additional information to assist ut in processing your request to change if "to an horize your delay of vessel in the ATOM. Under the current regulations, you are responsible for enforcing all sections of 33 cts 204.56; including assuring the vessels are not stopped in the ATOM except in cases of extra me smergencies. I have a similar responsibility to assure that the multicrights of mayigation are arbitrary all vaters that are not offering regulated under Federal law or regulation. To continue to delay the traffic without authority places the regulation. To continue to delay the traffic without authority places the regulations costs or other darares resulting from the delays. In this regard, Albelteve costs or other darares resulting from the necessary changes to the OFR to authorize your series that you cover the necessary changes to the OFR to submorize your series. As it befored out in my earlier litter, I am prepared to assist you in this matter may may I can. Please contact me or mr. Charles W. Hollis, Charles W. Hollis, Charles W. Hollis, Charles Warner of can be said on the contact me or the contact me or the charge of the charge of the contact me or the charge of the ch

Woyne & Tanson Colonel, Corps . Calleers

Cormanding



DEPARTMENT OF THE ARMY

WILMINGTON DISTRICT, CORPS OF ENGINEERS P.O. BOX 1890 WILMINGTON, NORTH CAROLINA 28402-1890

IN REPLY REFER TO

SAWCO-E

10 December 1985

SUBJECT: Standing Operating Procedure for Range Control Operations

(Range Control SOP)

Commanding General Marine Corps Base Camp Lejeune, NC 28542-5001

1. Reference:

- a. Your Base Order P11102.1K dated 11 Oct 1985 transmitting your revised Range Control SOP Manual BO P11102.1, effective 1 November 1985.
 - b. Title 33, Code of Federal Regulations, subsection 204.56.
- c. SAWCO-E letter of 5 July 1985, subject: Atlantic Intracoastal Waterway (AIWW) Traffic Control.
- 2. Referenced revised Range Control SOP Manual has recently been received and reviewed by my staff and found to contain an incomplete quotation of Federal regulations that may cause confusion regarding navigation rights in the Atlantic Intracoastal Waterway (AIWW). Chapter 4, Section 4012 of the SOP, entitled NAVIGABLE WATERS cites the United States Coast Pilot 4 (USCP 4) as the source of Federal regulations describing restricted and danger zones within the navigable waters in the vicinity of Camp Lejeune, North Carolina. The Coast Pilot is not a Federal Regulation. It is an annual publication of the U.S. Department of Commerce for the purpose of providing a ready reference for guidance and assistance for all parties using or having an interest in the navigable waters within the region covered by the publication. Federal regulations are quoted in the Coast Pilot merely as a part of the guidance for particular areas. The actual regulations are found in Title 33 of the Code of Federal Regulations in subsection 204.56. The correct cite is "33 CFR 204.56." The Coast Pilot is also incorrectly referred to as a regulation in Appendix A, under the headings "Coast Pilot 4" and "Navigable Waters."
- 3. The applicable Federal regulations are not quoted completely nor paraphrased accurately in section 4012, paragraphs 1.a., b., c., or 2.a. resulting in a mistaken understanding that the Atlantic Intracoastal Waterway (AIWW) is included as a restricted area. In the CFR the regulations are arranged such that specific restricted areas are described and then followed

THE A SET IS MINISTED IN

Son as not because agains for are become the range Course to day the same Course to the s

Command of Comerat Martine Corpo Scale Cate Latouce, NC CCCCC-500

in the second second

landres rect for the more control of the set that you have the set of the set

to the State of Ade to the test of the test of the state of the state

Reference of the contraction of

In the content of the first state of the content of

d. The applicable sector in the first and the quarter of applicable is part of applicable in a part of applicable in a configuration of applicable in a configuration of a configuration of applicable in a configuration of a





DEPARTMENT OF THE NAVY HEADQUARTERS UNITED STATES MARINE CORPS WASHINGTON, D.C. 20380-0001

IN REPLY REFER TO

11000 TAP4301 17 DEC 1985

From: Commandant of the Marine Corps

To: Commanding General, Marine Corps Base, Camp Lejeune, North

Carolina 28542-5001

Subj: ATLANTIC INTERCOASTAL WATERWAY, TRAFFIC CONTROL

Ref: (a) CG, MCB Camp Lejeune 1tr 11102 TRNG/OPS dtd 18 Nov 85

1. Your request for assistance regarding the atlantic coast inland waterway is presently being reviewed by the various departments within this Headquarters that could affect the situation. As you well know, this is a complicated issue; satisfactory solutions may require some time, because of the numerous agencies involved.

2. Accordingly, you will be provided appropriate periodic updates to keep you abreast of information. The point of contact in this Headquarters is Major Bill Smith, Training Department, AUTOVON 224-2404.


H. E. PIERPAN
Colonel, U. S. Marine Corps
Acting Deputy Chief of Staff for Training

Sout

20 Dec 85

CG

Our 18 Nov 85 ltr to CMC laid out the the problems we had uncovered in attempting to close the inland waterway for the 4 hour pd. Among these was the discovery we had no apparent authority to close it at all.





DEPARTMENT OF THE NAVY HEADQUARTERS UNITED STATES MARINE CORPS WASHINGTON, D.C. 20380-0001

IN REPLY REFER TO

11000 TAP4301 17 DEC 1985

From: Commandant of the Marine Corps

To: Commanding General, Marine Corps Base, Camp Lejeune, North

Carolina 28542-5001

Subj: ATLANTIC INTERCOASTAL WATERWAY, TRAFFIC CONTROL


Ref: (a) CG, MCB Camp Lejeune ltr 11102 TRNG/OPS dtd 18 Nov 85

1. Your request for assistance regarding the atlantic coast inland waterway is presently being reviewed by the various departments within this Headquarters that could affect the situation. As you well know, this is a complicated issue; satisfactory solutions may require some time, because of the numerous agencies involved.

2. Accordingly, you will be provided appropriate periodic updates to keep you abreast of information. The point of contact in this Headquarters is Major Bill Smith, Training Department, AUTOVON 224-2404.

H. E. PIERPAN Colonel, U. S. Marine Corps

Acting Deputy Chief of Staff for Training



SAWCO-E

SUBJECT: Standing Operating Procedure for Range Conrol Operations

(Range Control SOP)

by particular regulations for that area. Within 204.56, paragraph (a) describes the "Atlantic Ocean east of New River Inlet," paragraph (b) describes the "New River" and the eight restricted sectors, and then paragraph (c) sets forth the regulations for those areas. Next, paragraph (d)(1) describes the target and bombing area in the Atlantic Ocean in the vicinity of Bear Inlet, and paragraph (d)(2) sets forth the regulations for that area. Finally, paragraph (e)(1) describes the "Inland waters in the Browns Inlet area between Bear Creek and the Onslow Beach Bridge over the Atlantic Intracoastal Waterway," and paragraph (e)(2) prescribes the regulations for that area. It should be noted that the channel of the AIWW is not specified as "restricted" in any of these areas; indeed, paragraph (e)(2)(i) states that "Vessels may proceed through the Atlantic Intracoastal Waterway in the area without stopping except in cases of extreme emergencies." This exception of the AIWW is important and should be especially quoted in your Range Control SOP to avoid violations of Federal regulations by your officers who may routinely not allow vessels to proceed through the AIWW.

4. In my letter of 5 July 1985 reference c. above, I pointed out that your current routine closures of the AIWW for regularly scheduled firing exercises were not "extreme emergencies" and were therefore not authorized by the current regulations. I also requested additional information to assist us in processing your request to change the CFR to authorize your delay of vessels in the AIWW. Under the current regulations, you are responsible for enforcing all sections of 33 CFR 204.56, including assuring that vessels are not stopped in the AIWW except in cases of extreme emergencies. I have a similar responsibility to assure that the public rights of navigation are protected in all waters that are not otherwise regulated under Federal law or regulation. To continue to delay the traffic without authority places the Federal Government in a vulnerable position regarding the liability for the navigators costs or other damages resulting from the delays. In this regard, I believe that it is imperative that you pursue the necessary changes to the CFR to authorize your current practice of delaying the AIWW traffic for regularly scheduled firing exercises. As I pointed out in my earlier letter, I am prepared to assist you in this matter in any way I can. Please contact me or Mr. Charles W. Hollis, Chief of my Regulatory Branch.

Wayne A. Hanson

Colonel, Corps of Engineers

Commanding


SANCO-TISER

Sheligga: Standing Operating Procedur for Paren Courol Operations (Range Control SOP)

routively not allow vestals to proceed through the Alima SOP to avoid violations of wederal rapulation by sour acticets dim 11 the Aleit is important and should be especially quoted in your mange Control without stopping except in cases of extremo guergencies. This exception of "Vessels may proceed through the Atlantic Intracoastal Materway in the area as "restricted" in any or these acquestalands pergraph (a)(1)(1) manifills that area. It should be noted that the channel of the ATAW is not specified Introchastal Waterway," and paragraph (e)(2) prescribes the raged tions for area between Bear Creak and the Onslow Reach ridge over the Atlantic Fine two paragraph (a)(1) describes the " aland waters in the Brown Talet Rear Inlut, and paragraph (4)(2) sats forth the regulations for that area. ascribes the target and some on area in the Atlantic Ocean . the state by (a) lara janj pa remiambne for these a met " Mari griff, garagriph (a)()). machiles the "law Miver" and the eighter-stricte sectors, and then enthings pho Assertings the "Artentic Ocean east of New Blue Jake," paragraph (b) on particular regulations for the

Mr. Charles W. Hollis, Chief of my Regulatory Branch. property to assist you do this eatter it any may I can. Find contact me or authorize your current practice of delaying the ANA traffic for regularly schedul I firing exercises. As I pointed out in my earlier latter, I am that it is imperative flat you pursue the presenty pringer to the CVP to In this regard, I believe costs or other demands resulting from the Aclays. Covernment in a vulnerally position reporting the liability for the navigator. To contlime to delay the transic atthout authority places the Federal all vaters that are not othersise regulated under federal law or regulation. responsibility to assure that the public rights of mayigation are protected to in the ALW except in cases of extra m: emergencies. I have a similar . all sections of 33 . . 202. Sop angluding assur he that versels are not scopped in the Allen, inder the current regulations, you are responsible for enforcin processing your request to change the CPR to authorize your delay of vessels of current regulation . Lalia requested additional information to assist us in were not fextr a emergencies? and were the reduce not suthorized by the current routine clos as of the first terminal sale made biring exercite 4. In my letter of . Jaky 1983 r foronce c. above, Lapointed out that your

Mayne A. Lamson Colonel, Corps of Engineers Cormanding





UNITED STATES MARINE CORPS MARINE CORPS BASE CAMP LEJEUNE, NORTH CAROLINA 28542-5001

IN REPLY REFER TO: 11000 TRNG/OPS 21 Feb 86

MEMORANDUM FOR THE DISTRICT ENGINEER, U. S. ARMY CORPS OF ENGINEERS, WILMINGTON DISTRICT

From: Assistant Chief of Staff, Training and Operations, Marine

Corps Base, Camp Lejeune, North Carolina 28542-5001

Subj: ATLANTIC INTRACOASTAL WATERWAY (AIWW) TRAFFIC CONTROL

Ref: (a) District Engineer ltr SAWCO-E dtd 5 Jul 85

(b) District Engineer ltr SAWCO-E dtd 10 Dec 85

1. In response to reference (a) we have requested assistance from our headquarters in Washington, D. C. on this complex issue. As soon as we have their guidance we will be in touch with Mr. Hollis regarding the changes required to establish in law either the current practice or the expanded closures previously outlined.

- 2. The changes to our range regulations recommended in reference (b) have been incorporated in change #1 to the SOP which will be published shortly.
- 3. I appreciate your concern, the offers of assistance, and your agreement to continue the current practices until the appropriate changes can be made.

Respectfully,

J. A. SPEICHER Colonel USMC

re please

	the speciment of



UNITED STATES MARINE CORPS MARINE CORPS BASE CAMP LEJEUNE, NORTH CAROLINA 28542-5001

IN REPLY REFER TO: 11000 TRNG/OPS 21 Feb 86

MEMORANDUM FOR THE DISTRICT ENGINEER, U. S. ARMY CORPS OF ENGINEERS, WILMINGTON DISTRICT

From: Assistant Chief of Staff, Training and Operations, Marine

Corps Base, Camp Lejeune, North Carolina 28542-5001

Subj: ATLANTIC INTRACOASTAL WATERWAY (AIWW) TRAFFIC CONTROL

Ref: (a) District Engineer ltr SAWCO-E dtd 5 Jul 85


(b) District Engineer ltr SAWCO-E dtd 10 Dec 85

1. In response to reference (a) we have requested assistance from our headquarters in Washington, D. C. on this complex issue. As soon as we have their guidance we will be in touch with Mr. Hollis regarding the changes required to establish in law either the current practice or the expanded closures previously outlined.

- 2. The changes to our range regulations recommended in reference (b) have been incorporated in change #1 to the SOP which will be published shortly.
- 3. I appreciate your concern, the offers of assistance, and your agreement to continue the current practices until the appropriate changes can be made.

Respectfully,

J. A. SPEICHER Colonel USMC



Note 2

declaration of the Secretary of War of danger zone 4. Review—Sufficiency of evidence accounts. regulations were not barred by laches notwithstanding lack of diligence where the government did not show prejudice by the delay sufficient tobar the action. Todd v. U.S., 1961, 292 F.2d 841, 155 Ct.Cl. 87.

Where plaintiffs' fishing nets and equipment

and property rights in fishing location in Chesapeake Bay were taken by the Secretary of War during wartime by the issuance of danger zone regulations governing navigation in the Bay, plaintiffs were entitled to \$20,000 for the value of their fishing rights plus \$2,400 for the depreciated value of certain nets and \$840 for the value of poles for such nets. Id.

Issuance of navigation regulation did not preclude reliance by government on defense of dominant navigation servitude in action for damage to oyster grounds resulting from dredging and pier construction operations. York Cove Corp. v. U.S., D.C.Va.1970, 317 F.Supp. 799.

continued by All suches a second

3. Jurisdiction

Alleged negligence of campground operator to warn sailor, who used campground boat ramp, that water level on navigable lake was high and that power lines hung over lake same 1600 feet from campground did not bear such a significant relationship to traditional maritime activity, as regards sailor's death when mast of boat struck power lines, as to create federal admiralty jurisdic-Bendlin v. Virginia Elec. & Power Co., D.C.N.C.1978, 449 F.Supp. 934

e transcription of of minimum sequence on

In prosecution which resulted in conviction for unauthorized entry into military danger zone during naval gunnery practice session, trial court's finding that defendants knew zone was closed to nonmilitary navigation before they entered it was supported by sufficient evidence, including evidence that Navy had routinely distributed a notice of practice schedule, defense mapping agency had transmitted information as a part of its daily radio broadcasts, red warning flag flew atop highest point on eastern half of island, patrol boat intercepted defendants' flotilla before it entered zone and warned lead boat, and another patrol boat warned defendants, and they still did not leave for approximately three hours. U.S. v. Saade, C.A. Puerto Rico 1981, 652 F.2d 1126.

5. - Remand

Regulation creating military danger zone off southeastern coast of island of Vieques during naval gunnery practice session was authorized solely by this section expressly restricting power of Secretary of the Army to prescribe target practice regulations by requiring that Secretary ensure such regulations do "not unreasonably " " interfere with or restrict the food fishing industry"; therefore, before defendants' convictions of unauthorized entry into military danger zone could be affirmed, further proceedings were required to determine whether regulation unreasonably interfered with food-fishing industry, as contended by defendants. U.S. v. Saade, C.A. Puerto Rico 1981, 652 F.2d 1126.

de monto de despois de la constante de la cons § 5. Abolition of tolls on Government canals, canalized rivers, etc.: expense of operation, repairs to and reconstruction of canals, etc.; Panama Canal water excepted and the water of the family for the tree to the ground of the

Notes of Decisions

Service charges 4

4. Service charges

This section prohibiting collection of tolls of operating charges for use of certain works on rivers and harbors belonging to United States did not prevent State Harbor Commission from collecting harbor service charge from harbor users even though Army Corps of Engineers contributed to cost of harbor construction where title to nearly all land under water and harbor belonged to Commission or private companies and Army Corps of Engineers did not construct harbor but reinibursed Commission for part of its costs. Indiana Port Commission v. Bethlehem Steel Corp., D.C.Ind. 1981, 534 F.Supp. 858, reversed on other grounds 702 F.2d 107.

WATERS DECLARED NONNAVIGABLE; CHANGE OF NAME

§ 27b. Chicago River, West arm of South Fork of South Branch

The portion of the west arm of the South Fork of the South Branch of the Chicago River, as established by the ordinance of the city of Chicago on July 17, 1911, in the southwest quarter of section 32, township 39 north, range 14 east of the third principal meridian, in the city of Chicago, county of Cook, State of Illinois, lying westerly of a straight line drawn from a point in south dock line of the said west arm 203.94 feet westerly of the point of intersection of the south dock line of the said west arm with the west dock line of the east arm of the South Fork of the South Branch of the Chicago River as established by said city of Chicago ordinance of July 17, 1911, measured along the south dock line of said west arm, thence to a point in the north dock line of the said west arm said point being 278 feet westerly of the intersection of the north dock line of the said west arm with the west dock line of the South Fork of the South Branch of the Chicago River as established by said city of Chicago ordinance of July 17, 1911, measured along the north dock line of said west arm of the South Fork of the South Branch of the Chicago River, is declared to be and is on and after September 1, 1959 to be regarded as a nonnavigable water of the

NAVIGATION-NAVIGABLE WA

to the property of the second

United States within the meaning of the Constit Provided, That plans for a suitable bulkhead t waterway shall be submitted to and approved States Army, prior to the placing of such fill.

(Pub.L. 86-218, Sept-1, 1959, 73 Stat. 448.)

Library References

Navigable Waters \$ 12.

C.J.S. Navigable Waters \$ 7.

§ 53a. Additional portion of Benton Harbo water water and the same water and the same

The Benton Harbor Canal, from the west line to the west line of Riverview Drive extended no and State of Michigan, be, and the same is her water of the United States within the meaning United States.

(Pub.L. 88-88, 5 1, Aug. 5, 1963, 77 Stat. 118.)

Library References Navigable Waters €1(2).

CJ.S. Navigable Waters § 7.

as the second and an absolute and § 59b. Bayous Terrebonne and LeCarpe, Los

Bayou Terrebonne west of Barrow Street Intracoastal Waterway in the city of Houma, St not navigable waters of the United States with and laws of the United States.

The right to alter, amend, or repeal this sect (Pub.L. 86-226, §§ 2, 3, Sept. 8, 1959, 73 Stat. 455.)

Codification. Section is comprised of sections 2. Libra and 3 of Pub.L. 86-226. Section 1 of Pub.L. Na 86-226 was not classified to the Code.

§ 59c. East River, New York


That portion of the East River, in New York tetween the south line of East Seventeenth Stre States pierhead line as it existed on July 1, 1965 Street, extended eastwardly, is hereby declared United States within the meaning of the Cons States.

(Pub.L. 89-298, Title III, § 307, Oct. 27, 1965, 79 Stat

§ 59c-1. East and Hudson Rivers, New York

Those portions of the East and Hudson River York, lying shoreward of a line within the Unite August 13, 1968, and bounded on the north extended westerly and the south side of Rober eastwardly, are hereby declared to be nonnav within the meaning of the laws of the United only to portions of the above-described area wh for bulkheading and filling shall be approved b through the Chief of Engineers, on the basis of location and structural stability of the bulkhea and maintain the remaining navigable waterw the Federal Government for any engineering

(Pub.L. 90-483, Title I, § 113, Aug. 13, 1968, 82 Stat.



cularly as to th immediate other vessel The Michael 2d 965, cer 282 U.S. 893

Chil

S

rigation regt was solely th tug and field, D.C:N. ed 48 F.24

& mittost bids the use nited States, prosecution. les and regary of war 908, 164 P.

-12 orns out reguladepartment elegated by r their vioticular rule see estract

et to this w, so that y drawing subject to the act. U. 74 F. 207.

diesel top or for himct to dam n between canal with en was on by it of thority of of search-Lane beun The Ernie . 808.

who was ine along sion with two tow romulgat-. Was at

nthwest

iles and asses of ient for through s there-

in constructed. The term "South and Southwest Passes," as employ-Ch. 1 ed in this section, shall be construed as embracing the entire extent of channel in each case, between the upper ends of the works at the head of the pass and the outer or sea ends of the jetties at the entrance from the Gulf of Mexico; and any willful violation of any rule or regulation made by the Secretary of the Army in pursuance of this section shall be deemed a misdemeanor, for which the owner or owners, agent or agents, master or pilot of the vessel so offending shall be separately or collectively responsible, and on conviction thereof shall be punished by a fine of not less than \$100, nor exceeding \$500, or by imprisonment for not exceeding three months, or by both fine and imprisonment, at the discretion of the court. Mar. 3, 1909, c. 264, § 5, 35 Stat. 818. er : 4 to be elected a presence of routing

of elliptoment to in Historical Note was designated the Department of the a Secretary of the Army. Army and the title of the Secretary of War was changed to Secretary of the Army by Act July 26, 1947, c. 343, Title II, § 205(a), 61 Stat. 501. Section 205(a) of Act July 26, 1947 was repealed by section 53 of Act Aug. 10, 1956, c. 1041, 70A Stat. 641. Section 1-of Act Aug. 10, 1956 enacted "Title 10, Armed Forces", which in sections 3011-3013 continued the military Department of the Army

Codification. The Department of War under the administrative supervision of

These provisions were part of section 5 of the River and Harbor Appropriation Act of 1909.

These provisions superseded previous similar provisions relating to the navigation of the South Pass only, contained in Act Aug. 11, 1888, c. 860, § 5, 25 Stat. 424, amended by Act Sept. 19, 1890, c. 907, § 3, 26 Stat. 452.

Cross References Appropriations for examinations and surveys, see section 725s(b) (18) of Title 31, Felony and misdemeanor defined, see section 1 of Title 18, Crimes and Criminal

Money and Finance. Notes of Decisions Procedure.

Constitutionality 1 Violation of regulations 2

1. Constitutionality


Act Aug. 11, 1888, c. 860, § 5 (superseded by this section), was not invalid as conferring legislative authority on the secretary of war, as he was only authorized to make the rules, and it is the ect of congress which declares the violation to be a misdemeanor. U. S. v. Breen, C.C.La.1889, 40 F. 402.

2. Violation of regulations

In action for damages to spur dikes with which vessel collided while navi-gating Southwest Pass in Mississippi river, instruction that, if navigation lecame difficult because of fog, pilot was required to anchor, notwithstanding it violated regulation enacted pursuant to this section, and that his failure to anchor would be negligence, was erroneous, since question whether he was guilty of negligence in navigating in fog was for jury. Dampskibsselskabet Atalana A/S v. U. S., C.C.A.La.1929, 31 F.

Regulations to prevent injuries from target practice

Authority to adopt regulations. In the interest of the national defense, and for the better protection of life and property on the navigable waters of the United States, the Secretary of the Army is authorized and empowered to prescribe such regulations as



Ch. 1

he may deem best for the use and navigation of any portion or area of the navigable waters of the United States or waters under the jurisdiction of the United States endangered or likely to be endangered by Artillery fire in target practice or otherwise, or by the proving operations of the Government ordnance proving grounds at Sandy Hook, New Jersey, or at any Government ordnance proving ground that may be established elsewhere on or near such waters, and of any portion or area of said waters occupied by submarine mines, mine fields, submarine cables, or other material and accessories pertaining to seacoast fortifications, or by any plant or facility engaged in the execution of any public project of river and harbor improvement; and the said Secretary shall have like power to regulate the transportation of explosives upon any of said waters: Provided, That the authority conferred shall be so exercised as not unreasonably to interfere with or restrict the food fishing industry, and the regulations prescribed in pursuance hereof shall provide for the use of such waters by food fishermen operating under permits granted by the Department of the Army.

Detail of vessels to enforce regulations. To enforce the regulations prescribed pursuant to this section, the Secretary of the Army may detail any public vessel in the service of the Department of the Army, or, upon the request of the Secretary of the Army, the headof any other department may enforce, and the head of any such department is authorized to enforce, such regulations by means of any public vessel of such department.

Posting and violation of regulations. The regulations made by the Secretary of the Army pursuant to this section shall be posted in conspicuous and appropriate places, designated by him, for the information of the public; and every person who and every corporation which shall willfully violate any regulations made by the said Secretary pursuant to this section shall be deemed guilty of a misdemeanor, and upon conviction thereof in any court of competent jurisdiction shall be punished by a fine not exceeding \$500, or by imprisonment (in the case of a natural person) not exceeding six months, in the discretion of the court.

Venue and jurisdiction of offenses; procedure. against the provisions of this section, or any regulation made pursuant thereto, committed in any Territory or other place subject to the jurisdiction of the United States where there is no court having general jurisdiction of crimes against the United States, shall be cognizable in any court of such place or Territory having original jurisdiction of criminal cases in the place or Territory in which the offense has been committed, with the same right of appeal in all cases as is given in other criminal cases where imprisonment not exceeding six months forms a part of the penalty, and jurisdiction is conferred upon such courts and such courts shall exercise the same for such purposes; and in case any such offense be committed beyond the territorial jurisdiction of any court having

jurisdiction thereof, the offense been committed within the juris be found or into which he is firs court having jurisdiction thereof §§ 1-4, 40 Stat. 892, 893.

Histor

Codification. The Department of Was was designated the Department of the Army and the title of the Secretary of War was changed to Secretary of th Army by Act July 26, 1947, c. 343. Titl II, § 205(a), 61 Stat. 501. Section 205(a of Act July 26, 1947 was repealed section 53 of Act Aug. 10, 1956, c. 10-70A Stat. 641. Section 1 of Act Aug. 1 1956 enacted "Title 10, Armed Forces which in sections 3011-3013 continue the military Department of the Arn under the administrative supervision a Secretary of the Army.

The Coast Artillery has been chang to Artillery under authority of June 28, 1950, c. 383, Title III, § 306

Cros

Felony and misdemesnor defined, Procedure.


Water gauges on ? 8 4.

The Secretary of the Arm water gauges established, and fall of the Mississippi River a

For the purpose of secur waters of the Mississippi Ra in this section, upon the app Secretary of the Army is au sition, from time to time, upo sums as may be necessary to gregate for each year the su c. 860, § 6, 25 Stat. 424; Jun 30, 1954, c. 1076, § 1(15), 68 !

Derivation. R.S. § 5252 was from Res. Feb. 21, 1871, No. 40, 1

Codification. The Department was designated the Department Army and the title of the Secre War was changed to Secretary Army by Act July 26, 1947, c. 55 II, § 205(a), 61 Stat. 501. Section of Act July 26, 1947 was repe



jurisdiction thereof, the offense shall be deemed and held to have been committed within the jurisdiction in which the offender may be found or into which he is first brought, and shall be tried by the court having jurisdiction thereof. July 9, 1918, c. 143, Subch. XIX, §§ 1-4, 40 Stat. 892, 893:

Historical Note

Codification. The Department of Warwas designated the Department of the Army and the title of the Secretary of War was changed to Secretary of the Army by Act July 26, 1947. c. 343. Title II, § 205(a), 61 Stat. 501. Section 205(a) of Act July 26, 1947 was repealed by section 53 of Act Aug. 10, 1956, c. 1041, 70A Stat. 641. Section 1 of Act Aug. 10, 1956 enacted "Title 10, Armed Forces", which in sections 3011-3013 continued the military Department of the Army under the administrative supervision of a Secretary of the Army.

The Coast Artillery has been changed to Artillery under authority of Act June 28, 1950, c. 383, Title 111, § 306(a),

64 Stat. 269. Section 306(a) of Act June 28, 1950 was repealed by Act Aug. 10, 1956, c. 1041, \$ 53, 70A Stat. 641. Section 1 of Act Aug. 10, 1956, enacted "Title 10, Armed Forces" which in section 3063 continued the Artillery as a basic branch of the Army.

This section is from subchapter 19 of the Army Appropriation Act for the fiscal year 1919, Act July 9, 1918.

The four paragraphs of this section were, respectively, sections 1 to 4 of said subchapter 19.

The first two paragraphs of this section superseded similar provisions of Act Aug. 8, 1917, c. 49, § 8, 40 Stat. 206.

Cross References

Felony and misdemeanor defined, see section 1 of Title 18, Crimes and Criminal Procedure.

Water gauges on Mississippi River and tributaries

The Secretary of the Army is authorized and directed to have water gauges established, and daily observations made of the rise and fall of the Mississippi River and its tributaries.

For the purpose of securing the uninterrupted gauging of the waters of the Mississippi River and its tributaries, as provided for in this section, upon the application of the Chief of Engineers, the Secretary of the Army is authorized to draw his warrant or requisition, from time to time, upon the Secretary of the Treasury for such sums as may be necessary to do such work, not to exceed in the aggregate for each year the sum of \$9,600. R.S. § 5252; Aug. 11, 1888, c. 860, § 6, 25 Stat. 424; June 13, 1902, c. 1079, § 9, 32 Stat. 374; Aug. 30, 1954, c. 1076, § 1(15), 68 Stat. 967.


Historical Note

Derivation. R.S. § 5252 was derived from Res. Feb. 21, 1871, No. 40, 16 Stat.

Codification. The Department of War was designated the Department of the Army and the title of the Secretary of War was changed to Secretary of the Army by Act July 26, 1947, c. 343, Title II, § 205(a), 61 Stat. 501. Section 205(a) of Act July 26, 1947 was repealed by

section 53 of Act Aug. 10, 1956, c. 1041, 70A Stat. 641. Section 1 of Act Aug. 10, 1956 enacted "Title 10, Armed Forces", which in sections 3011-3013 continued the military Department of the Army under the administrative supervision of a Secretary of the Army.

The first paragraph of this section is from R.S. § 5252, which, as enacted, authorized and directed the establishment



n Mercer County, State of N.D., D.C.N.D. 439 F.Supp. 483. ion of beach between high and low water. of ocean is owned by state and is open to whenever it can be reached and used. Asse Island Condemnation Cases Opinion No. Lind 1970, 311 F.Supp. 1039, adhered to Supp. 1170. isbility for damages' to of previous 4 16.

hages for lost profits arising from loss of use sel for repairs after its collision or other me tort has traditionally been called "detendetention is allowed when profits have y been, or may reasonably be shown to een, lost, and the amount of such profits is with reasonable certainty; burden of estabthat profits lost is upon the shipowner. County Gravel Co., Inc. v. Thomas Ma-., C.A.Miss. 1978, 585 F.2d 1306.

ds bordering nonnavigable creek, which into navigable river which flowed into navigable river on which dam was built, ot within beds of those rivers or subject to ion easement and government was liable, manent flooding of lands which previously noded only in wet season while producing and timber in dry season. Goose Creek g Club, Inc. v. U.S., 1975, 518 F.2d 579, Cl. 323.

ir navigation of waters generally

immunity in that Congress retained soversmunity as to river and harbor works; thus ions enacted pursuant to this section aung regulations by Secretary of Army govnavigable waters generally requiring clause nit that United States shall not be held or damage done to works or projects in nent operations relating to navigable to do not violate Federal Tort Claims Act. Edison Co. v. Great Lakes Dredge & Co., C.A.Mass.1970, 423 F.2d 891.

alpatory clause, in permit issued by governo power company to lay cables under navitream, providing that United States should liable for damages or injuries to structure k authorized which might be caused by or rom future operations undertaken for conon or improvement of navigation, which was neither negotiated for nor sold, but ued by Secretary of the Army acting under onary authority, was not void as violative lic policy. Id.

ed States breached no duty with respect to ng depth and contours of narrow area of nannel and it could not be held liable for on which occurred when inbound vessel exed a sheer after passing outbound vessel in ea of the channel and veered across the and struck a dock and a properly moored Philtankers, Inc. v. M/V Don Carlos, ex.1981, 526 F.Supp. 34.

nty-five mile navigable stretch of Missouri g resembling traditional maritime activity was not the type of water with respect to law of admiralty should be held to govern e Montana courts could plainly exercise tion over it and apply familiar concepts of

Montana tort law. Adams v. Montana Power 7. Confiscation of private rights and property

Violation of regulations

Federal Tort Claims Act, sections 1346(b) and 2671 et seq. of Title 28, does not waive all governmental immunity in that Congress retained sovereign immunity as to river and harbor works; thus regulations enacted pursuant to this section authorizing regulations by Secretary of Army governing navigable waters generally requiring clause in permit that United States shall not be held liable for damage done to works or projects in subsequent operations relating to navigable streams do not violate Federal Tort Claims Act, sections 1346(b) and 2671 et seq. of Title 28. Boston Edison Co. v. Great Lakes Dredge & Dock Co., C.A.Mass.1970, 423 F.2d 891.

6. Applicable situations

Issuance of navigation regulation did not preclude reliance by government on defense of dominant navigation servitude in action for damage to oyster grounds resulting from dredging and pier construction operations. York Cove Corp. v. U.S., D.C.Va.1970, 317 F.Supp. 799.

Where tug with barge in tow attempted to cross from cove on north side of Chesapeake and Delaware Canal in front of oncoming cargo vessel to south side of canal, regulation prescribed by Secretary of War for navigation of canal that vessels proceeding with the current should have right of way over those proceeding against the current was not applicable, though cargo vessel was proceeding against the tide. Boyer v. Holland-American Line, D.C.Pa.1959, 176 F.Supp. 550.

Co., D.C.Mont. 1973, 354 F.Supp. 1111. Where fishing nets and equipment and property rights in fishing locations in Chesapeake Bay were taken by declaration of the Secretary of War of a danger zone during wartime, the Secretary's action constituted an actual "taking" within U.S.C. A.Const. Amend. 5, where the Secretary permanently deprived plaintiffs of property from which they earned their living and which they had a right to sell or devise. Todd v. U.S., 1961, 292 F.2d 841, 151 Ct.Cl. 87.

Claimants for value of fishing nets and equipment and property rights in fishing locations in Chesapeake Bay allegedly taken by Secretary of War in issuing wartime danger zone regulations governing navigation in the Bay were not barred from recovering compensation on ground of an agreement not to fish more than three-pound nets

below the area involved subsequent to 1943. Id.

Where plaintiffs' fishing nets and equipment and property rights in fishing locations in Chesapeake Bay were taken by the Secretary of War during wartime by the issuance of danger zone regulations governing navigation in the Bay, plaintiffs were entitled to \$20,000 for the value of their fishing rights plus \$2,400 for the depreciated value of certain nets and \$840 for the value of poles for the sections between such nets Id

Claims of plaintiffs for the value of fishing nets and equipment and property rights in fishing locations in Chesapeake Bay which were taken by declaration of the Secretary of War of danger zone regulations were not barred by laches notwithstanding lack of diligence where the government did not show prejudice by the delay sufficient to bar the action. Id.

§ 2. Regulations for navigation of "South and Southwest Passes" of Mississippi River; penalties

West's Federal Forms Sentence and fine, see § 7531 et seq.

§ 3. Regulations to prevent injuries from target practice

Air Force. For transfer of certain functions insofar as they pertain to the Air Force, and to the extent that they were not previously transferred to the Secretary of the Air Force and Department of the Air Force from the Secretary of the Army and Department of the Army, see Secretary of Defense Transfer Order No. 40 [App.A. (55)], July 22, 1949.

West's Federal Forms Sentence and fine, see § 7531 et seq. Library References Navigable Waters @2. C.J.S. Navigable Waters § 10 et seq.

Notes of Decisions

Fishing Generally 1 Recovery of damages 2 Jurisdiction 3 Remand 5 Sufficiency of evidence 4


1. Fishing-Generally

Where fishing nets and equipment and property rights in fishing locations in Chesapeake Bay were taken by deciaration of the Secretary of War of a danger zone during wartime, the Secretary's action constituted an actual "taking" within U.S.C. A.Const. Amend. 5, where the Secretary permanently deprived plaintiffs of property from which they earned their living and which they had a right to sell or devise. Todd v. U.S., 1961, 292 F.2d 841, 155 Ct.Cl. 87.

Claimants for value of fishing nets and equipment and property rights in fishing locations in Chesapeake Bay allegedly taken by Secretary of War in issuing wartime danger zone regulations governing navigation in the Bay were not barred from recovering compensation on ground of an agreement not to fish more than three-pound nets below the area involved subsequent to 1943. Id.

2. - Recovery of damages

Claims of plaintiffs for the value of fishing nets and equipment and property rights in fishing locations in Chesapeake Bay which were taken by



(ii) The areas described in paragraph. (b)(1) (iii), (iv), and (v) of this section will be used as bombing, rocket firings. and strafing areas. Practice and dummy ammunition will be used. All operations, will be conducted during daylight hours, and the areas will be open to navigation at night. No vessel shall enter these areas during the hours of daylight without special permission from the enforcing agency. The areas will be patrolled and vessels "buzzed" by the patrol plane prior to the conduct of operations in the areas. Vessels which have inadvertently entered the danger zones upon being so warned shall leave the areas immedi-

(c) Enforcing agency. The regulations of this section shall be enforced by the Commander, Marine Corps Air Bases, East, Cherry Point; North Carolina, or his authorized representatives.

[26 FR 9673, Oct. 13, 1961]

\$ 204.56 New_River, N.C., and vicinity;

(a) Atlantic Ocean east of New River.

The waters of the Atlantic Ocean within a sector bounded on the north by a line bearing 105° from latitude 34°37′25″, longitude 77°10′35″; on the east and south by the arc of a circle having a radius of 25,000 yards centered at latitude 34°34′15″, longitude 77°16′10″, on the west by a line bearing 205° from latitude 34°32′37″, longitude 77°18′34″, and on the northwest by the shore

Note: All bearings in this section are referred to true meridian.

(b) New River. The firing ranges include all waters to the high waterline within eight sections described as follows:

(1) Trap Bay Sector. Bounded on the south by a line running from Cedar Point 280° to New River Light 70, thence 254° to Hatch Point; and on the northwest by a line running from Wilkins Bluff 232° to Hall Point.

(2) Courthouse Bay Sector. Bounded on the southeast by the northwest boundary of the Traps Bay Sector and on the west by Sneads Ferry Bridge.

(3) Stone Bay Sector. Bounded on the east by Sneads Ferry Bridge and on the north by a line running from a

point on the east side of New River opposite the head of Sneads Creek 291°30 to the south side of the mouth of Stone Creek.

(4) Stone Creek Sector. The north-west portion of Stone Bay, bounded on the south by the north boundary of the Stone Bay Sector; and on the east by longitude 77°26'.

the south by the north boundary of the Stone Bay Sector; on the west by the east boundary of the Stone Creek Sector; and on the northeast by a line running from Town Point 113° to the south side of the mouth of French Creek.

the south by the northeast boundary of the Grey Point Sector, including French Creek up to longitude 77°20'; and on the north by a line running from Hadnot Point 285°30' to Holmes Point and line was a first and line and

the south by the north boundary of the Farnell Bay Sector, including Walacce Creek up to longitude 77°22'; and on the northwest by a line running from Paradise Point 243°30' to-Ragged Point.


the southeast by the northwest boundary of the Morgan Bay Sector, including Southwest Creek up to the point where it narrows to 200 feet in width, and Northeast Creek up to longitude 77°23'30"; and on the north by an eastwest line passing through New River Day Beacon 41.

c) The regulations. (1) Sailing vessels and any watercraft having a speed of less than 5 knots shall keep clear of any closed sector at all times after notice of firing therein has been given. Vessels propelled by mechanical power at a speed greater than 5 knots may enter the sectors without restriction except when the firing signals are being displayed. When these signals are displayed, vessels shall clear the closed sectors immediately and no vessels shall enter such sectors until the signals indicate that firing has ceased.

(2) Firing will take place both day and night at irregular periods throughout the year. Insofar as training requirements will permit, underwater explosions will be restricted in

J 14

33 * × pour (a) (6) - apparently the



the Atlantic Ocean sector (described in paragraph (a) of this section) during the periods May 1 and June 5, inclusive, and November 22 to December 15. inclusive. A series were described

(3) Two days in advance of the day when firing in any sector except the Stone Creek sector is scheduled to begin, the enforcing agency will warn the public of the contemplated firing, stating the sector or sectors to be closed, through the public press and the United States Coast Guard and, in the case of the Atlantic Ocean sector, the Cape Fear Pilots Association at Southport, and the Pilots Association at Moorehead City, North Carolina. The Stone Creek sector may be closed without advance notice. To there was

(4) Towers at least 50 feet in height will be erected near the shore at the northeast and southwest limits of the Atlantic Ocean sector; and towers at least 25 feet in height will be erected near the easterly shore at the upper and lower limits of each New River sector. On days when firing is to take place a red flag will be displayed on each of the towers marking the sector or sectors to be closed. These flags will be displayed by 8:00 a.m., and will be removed when firing ceases for the day. Suitable range markers will be erected indicating the bearings of the north and west limits of the Atlantic Ocean sector. Vis ca suggrand and se

(5) During the night firing, red lights will be displayed on the towers; and, in the case of the Atlantic Ocean sector, searchlights will be employed as barrier lights to enable safety observers to detect vessels which may attempt to enter the danger zone.

(d) Target and bombing area in Atlantic Ocean in vicinity of Bear Inlet. (1) The water within an area described as follows: Beginning at latitude 34°37'32", longitude: 77°12'03"; thence latitude 34°36'58"; longitude 77°11'25"; thence to latitude 34°37'44", longitude 77°10'35": thence t.O 34°32'27", longitude 77°06'30"; thence 34°28'55", longitude 77°15'05"; thence to latitude 34°34'50", longitude 77°15'10"; thence to the point of beginning.

(2) The regulations. Vessels may proceed along established waterways except during military training periods. Warning of military training periods will be given through Notices to Mariners and by displaying one hour prior to commencement a red danger streamer during daylight hours or a red light at night, from a flag pole 40 feet in height located at the U.S. Coast Guard Life Boat Station, Bogue Inlet, Swansboro, North Carolina, and from observation tower 40 feet in height located at the northern end of Onslow (Hurst) Beach. Prior to bombing and firing operations, the area will be searched by plane. Watercraft in the area will be warned by aircraft "buzzing" of the impending target practice. Upon being so warned, vessels shall leave the area as quickly as possible by the most direct route.

(e) Inland waters in the Browns: Inlet area between Bear Creek and Onslow Beach Bridge over the Atlantic; Intracoastal Waterway-(1) The area Navigable waters between Bear Creek and Onslow Beach Bridge to include all inlets, streams, bays, and water therein contained, bounded on the north by Bear Creek, on the east and south by the Atlantic Ocean, to the meridian 77°16'20"; thence by this meridian to latitude 34°34'31"; and thence by a line bearing 44° from this point until the line intersects Bear Creek.

(2) The regulations. (i) Vessels may proceed through the Atlantic Intracoastal Waterway in the area without stopping except in cases of extreme emergencies.

(ii) All navigable waters in the area between the south bank of Bear Creek and the north bank of the north connecting channel between the Atlantic Intracoastal Waterway and Browns Inlet shall be closed to navigation at all times. There are highly sensitive unexploded projectiles within the limits of this area.

(iii) Vessels may proceed through the north connecting channel and the south connecting channel (Banks Channel) in the area between the Atlantic Intracoastal Waterway and Browns Inlet to the Atlantic Ocean without stopping during periods of nonmilitary use. Caution should be used when proceeding through these waters due to the presence of unexploded projectiles lying in this area.

(iv) Navigable waters in the area between the south connecting channel (Banks Channel) leading to Browns Inlet and Onslow Beach Bridge on both sides of the Atlantic Intracoastal Waterway are open to unrestricted navigation during periods of nonmilitary use. An unknown element of risk exists in this area due to the possible presence of unexploded projectiles.

(v) Warning-of impending military use of the area will be contained in weekly Notice to Mariners.

(vi) Vessels having specific authority from the Commanding General, Marine Corps Base, Camp Lejeune, North Carolina, may enter the area.

(f) Enforcing agency. The regulations of this section shall be enforced by the Commanding General, Marine Corps Base, Camp Lejeune, North Carolina, or his authorized representatives.

[26 FR 9673, Oct. 13, 1961, as amended at 48 FR 41160, Sept. 14, 1983)

§ 204.80 Archers Creek, Ribbon Creek and Broad River, S.C.; U.S. Marine Corps Recruit Depot Rifle and Pistol Ranges, Parris Island.

(a) During periods when the rifle and pistol ranges on Parris Island are in use, the following areas will be restricted to navigation:

(1) At the rifle range. Archers Creek between Broad River and Beaufort River and Ribbon Creek from Broad Creek entrance. The area is inclosed by the following points:

Latitude	Longitude
32'21'40"	
32'21'51"	80'44'52
32'21'54"	80"44"38"
32*22:01"	80"44"41"
32,55,06	80'44'21
22.55.12.	80"44"15"
22.22.12.1	80'44'07'
2.55.50	80'44'05
2.55.14.	80'43'52'
7100.10	80'43'48
2.51 44	80'43'47'
5,51,30.	80'43'28'
5.50.22	80'43'13'
	80'42'23'
	80'42'24'
	80'42'43"
	80'43'01"
220.28	80'43'22"
5,50.30	80'43'33"
	80'43'37"

eighting attend.

L'X Plags moved to poles in worter.

