LEHD Data for Local Workforce Analysis

LEHD/State Partner Workshop January 29-30, 2003

Florida Agency for Workforce Innovation

Labor Market Statistics

Local Workforce Analysis

Simple and understandable

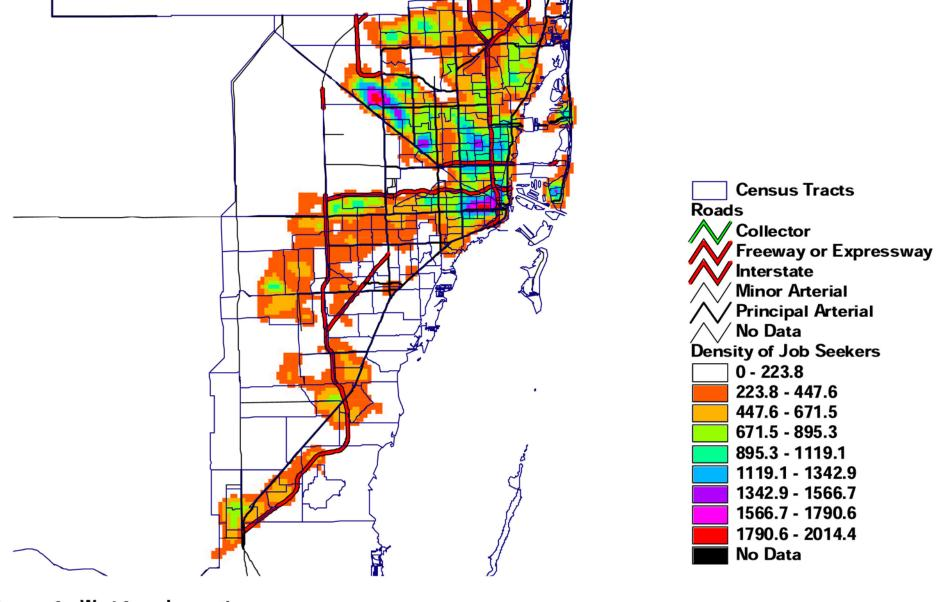
Clear and attractive presentation

Practical for One-Stop operations

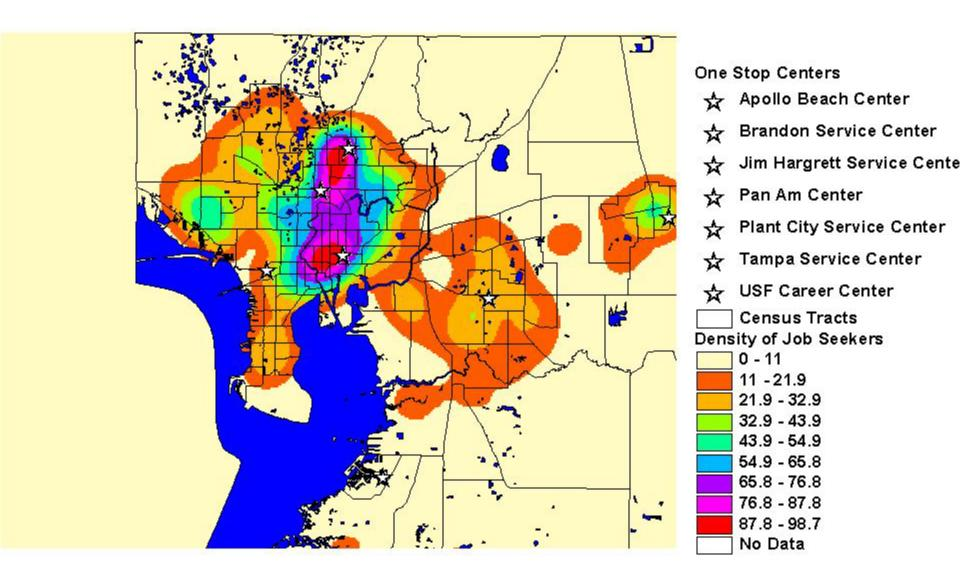
Optimal Site Location

Geocoded density maps of job seekers and job orders

Job Seekers Miami-Dade County



Hillsborough County, Florida



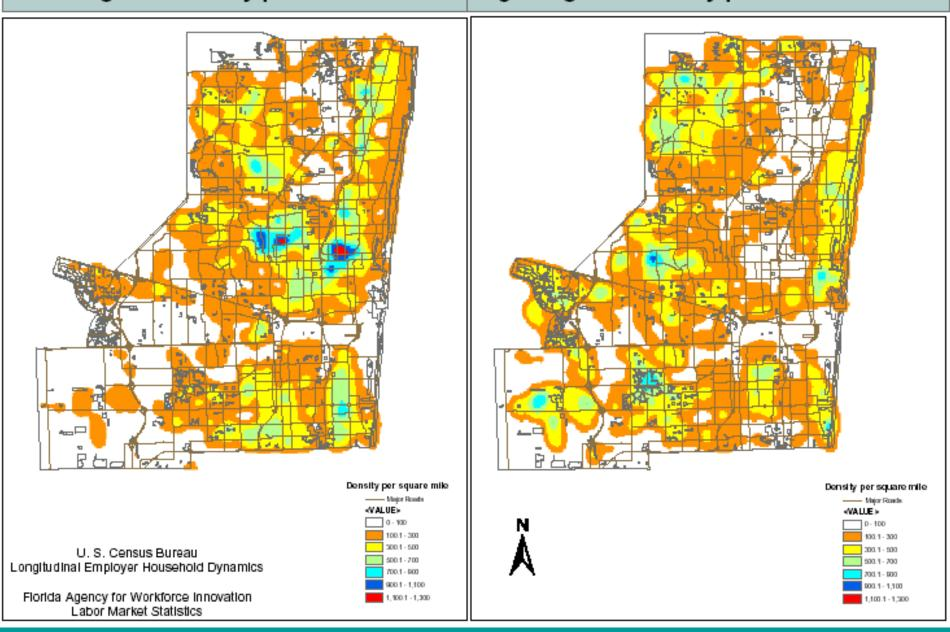
Prepared by : Agency for Workforce Innovation Labor Maket Statistics

Spatial Mismatch of Jobs and Workers


- High and low wage workers by place of residence
- High and low wage workers by place of work
- Childcare facilities and low wage workers by place of residence

Broward County, Florida (1998)

Low wage workers by place of residence High wage workers by place of residence



Broward County, Florida (1998)

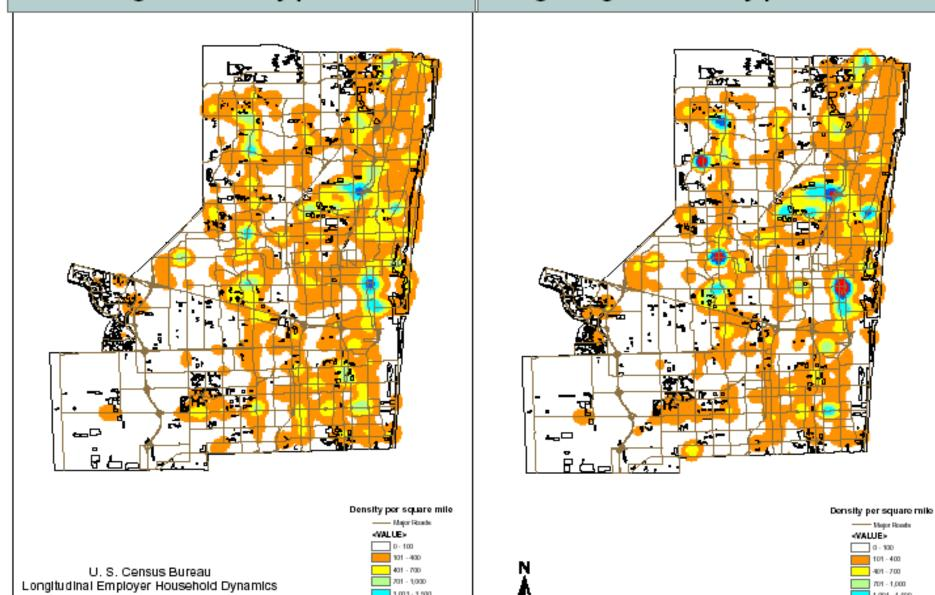


Florida Agency for Workforce Innovation

Labor Market Statistics

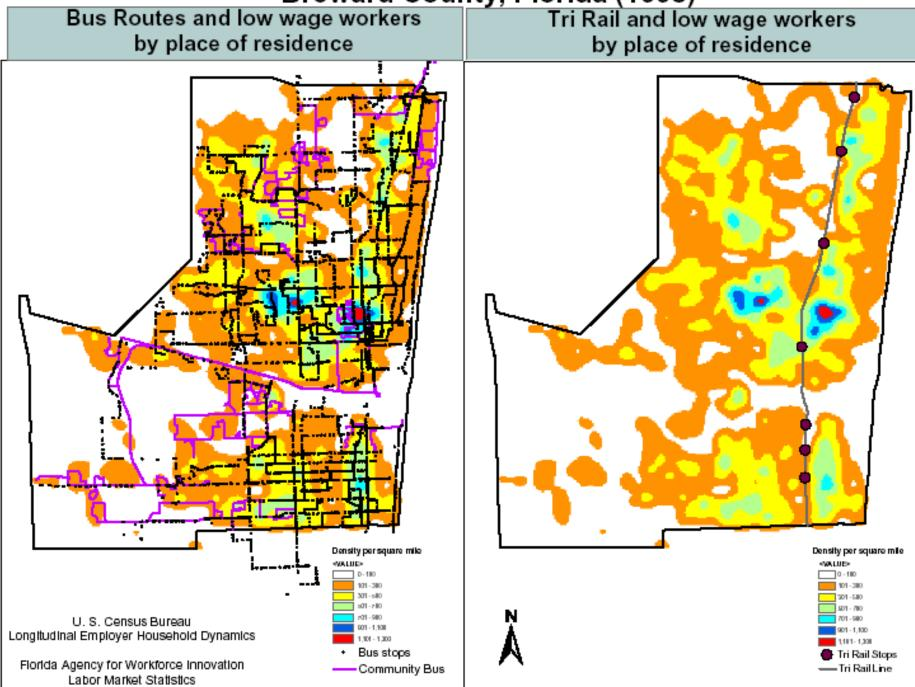
High wage workers by place of work

2,001 - 3,500



2,001 - 3,500

Broward County, Florida (1998)





<u>Current Project</u>

- 1. Local (Department of Transportation District and Metropolitan Planning Organizations) and State partnership
- 2. Origin/destination data by Traffic Analysis Zones
- 3. Local workforce application
- 4. Secondary use

Mike O'Connell

Labor Market Statistics

Florida Agency for Workforce Innovation

107 East Madison St.

Tallahassee, Florida, 32399

850-245-7250

Mike.O'Connell@awi.state.fl.us