Mapping Applications of LEHD Data

Who are we?

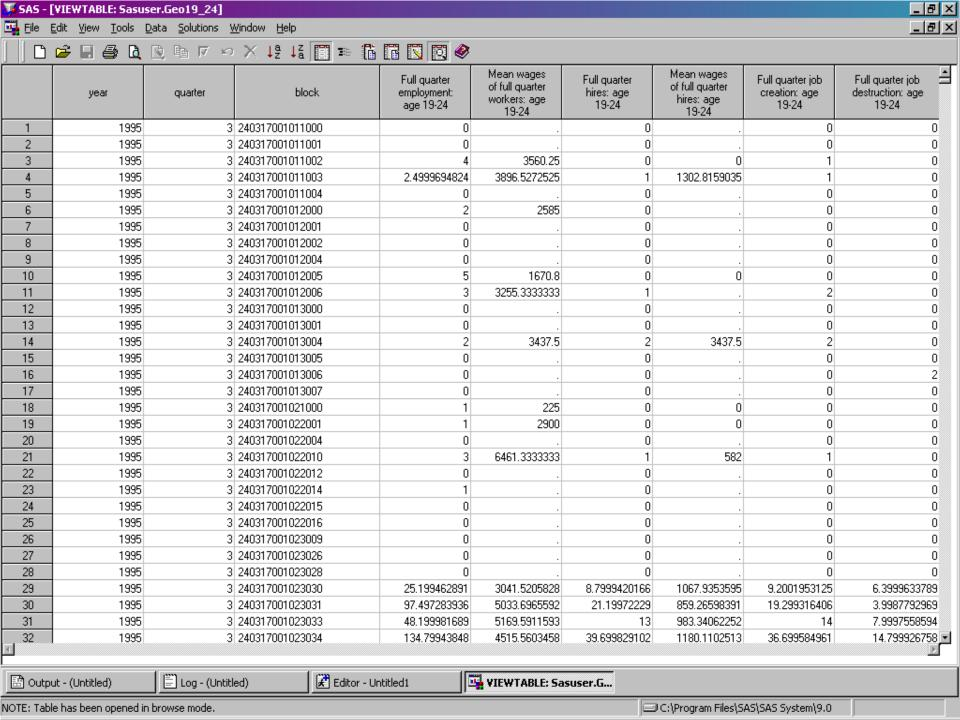
- U.S. Census Bureau
 - -Geography Division
 - Cartographic Products Management Branch (CPMB)
- Working with:
 - -LEHD staff
 - -University of Maryland

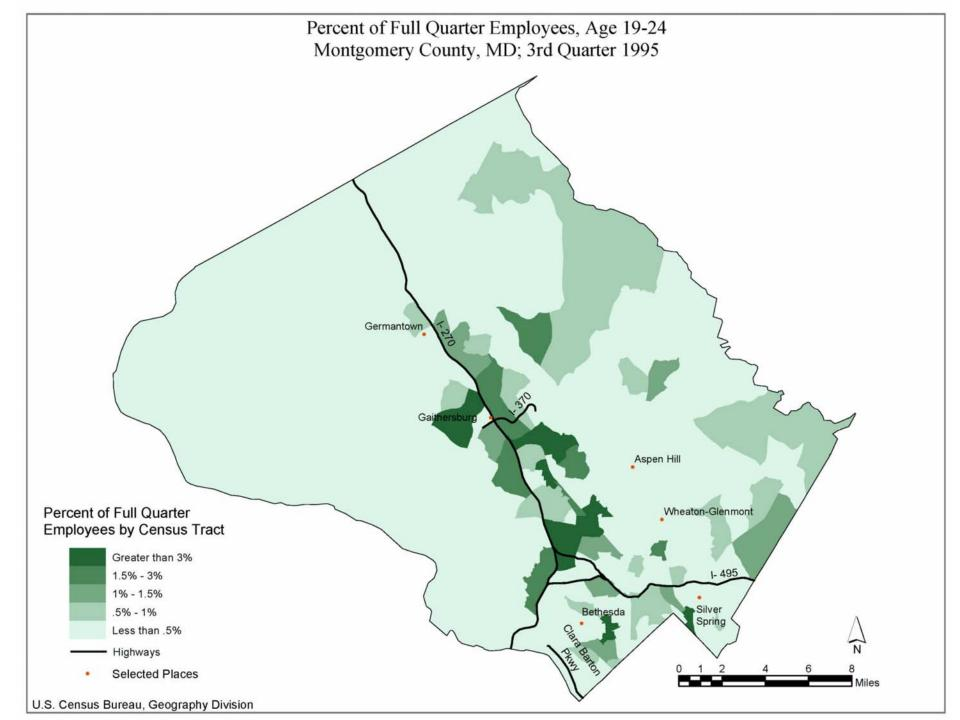
What does the website do?

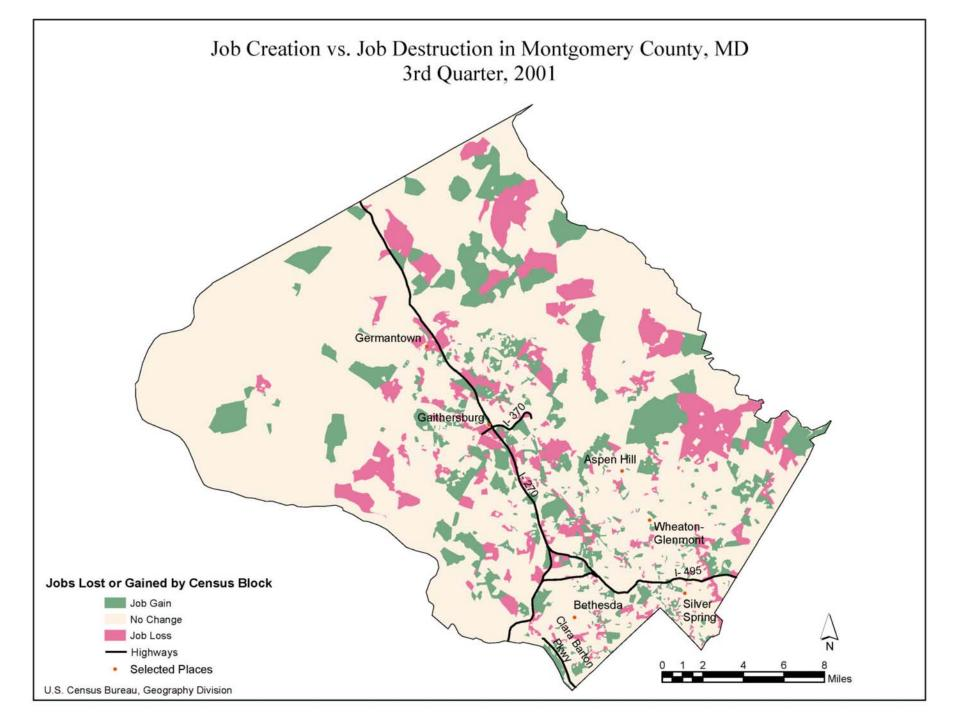
- Allows users a new and immediate view of the complex, detailed data
- Delivers pre-determined visualizations of data
- Allows user customized maps

What you can expect for interactive options

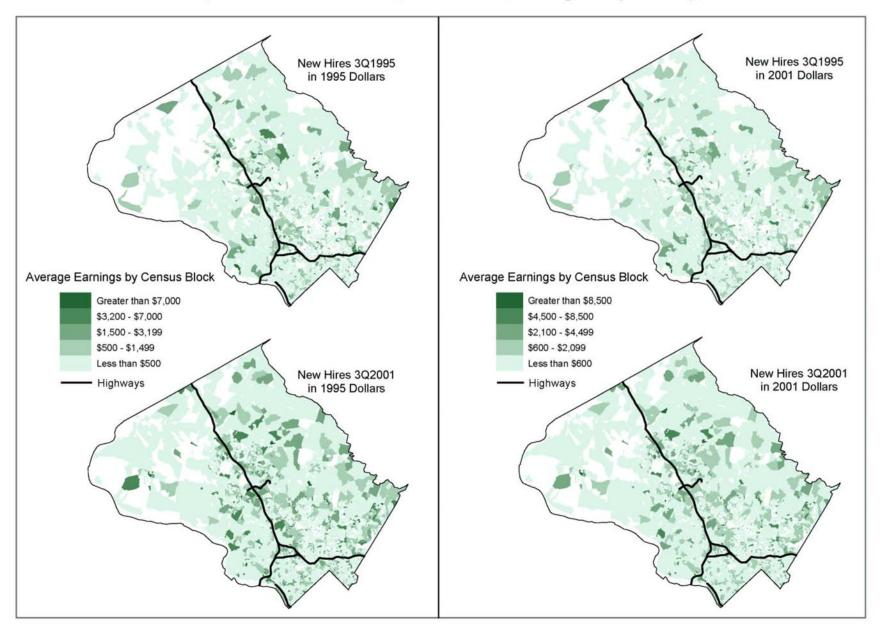
- Choice of:
 - Data
 - Geography
 - Mapping techniques
 - Choropleth maps
 - Proportional symbol maps
 - Dot density maps
 - Classification schemes
 - Colors
 - Animated vs. Static



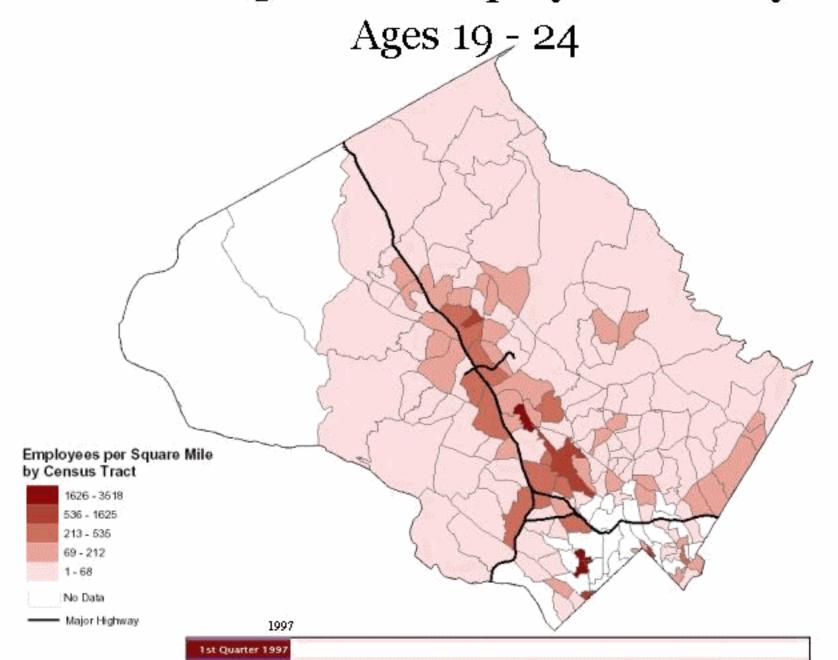




Average Earnings for Full Quarter New Hires, Ages 19-24 3rd Quarter 1995 and 3rd Quarter 2001; Montgomery County, MD

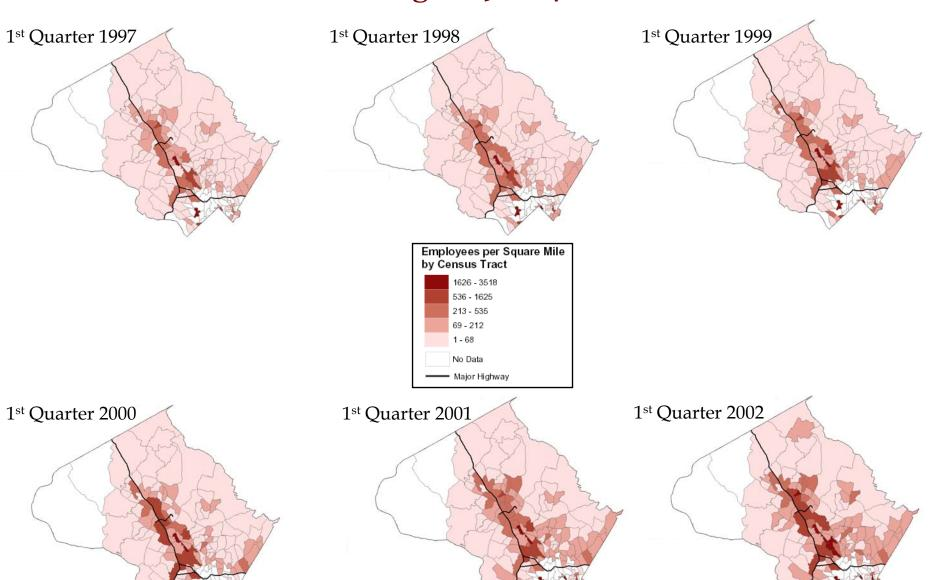


Full Quarter Employee Density



Full Quarter Employee Density

Ages 19 - 24



Things to think about

Data Themes

• Pre-determined vs. Interactive

Amount of Interactivity

• Anything else?