Battelle The Business of Innovation

Mercedes-Benz

Research & Development North America, Inc.

Integrated Trucks Safety Applications Development



Mercedes-Benz RDNA

Expertise with 5.9 GHz safety applications for light vehicles:

- Vehicle Infrastructure Integration (VII) Proof-of-Concept
- Cooperative Intersection Collision Avoidance Violations (CICAS-V)
- Vehicle Safety Communications Applications (VSC-A)
- V2V Interoperability, Security, and Scalability(V2V-I)
- V2V Safety Pilot: Driver Acceptance Clinics & Model Deployment

Our role in this project:

- Develop & Implement V2V Platform on Heavy Trucks (DENSO DIAM)
- Develop Safety Applications for V2V Safety Pilot
- 2011 ITS World Congress
- Refine On-board Systems and Applications



Freightliner "Cascadia" Tractors

2 high-roof sleepers, 1 mid-roof sleeper, and 1 day cab











CCV OBE Functional Description

OBE enables applications for Cascadia trucks by supporting:

- Safety and other applications' processes
- V2X communications
- Vehicle positioning
- Communications security
- J1939 interface for vehicle data
- Data acquisition and recording
- Input of vehicle configuration
- Visual and audible driver notifications



Development Hardware Platform

DENSO Wireless Safety Unit 1.5 (WSU)

- Single board computer and 5.9 GHz DSRC radio
- Supports IEEE 802.11p, P1609.3, P1609.4, P1609.2
- Single automotive connector: power, ignition sense, RS-232 (GPS/PPS/serial data), CAN, Ethernet, USB, GPIO
- Dual RF FAKRA connectors for antenna diversity
- WSU 1.0 software base (Linux 2.6.11 OS)
- Hosts application and framework modules
- Provides an API for additional applications
- Startup on ignition, graceful shutdown



Power, IGN sense, RS-232, GPS Serial Ethernet, 2xUSB1.1, GPIO (3 in, 1 out), Ground, 2xCAN – 38 pin automotive 5.9 GHz DSRC (RX diversity) FAKRA Z – coaxial RF bulkhead



Supporting Devices

CAN Gateway

- Netway 72 used in past DOT projects
- Up to 10 CAN channels with physical layer for J1939 29-bit header
- Programmable via USB to PC

DGPS Receiver

- Novatel OEMV-1 FlexPak-G2-L1
- used in V2V Safety Pilot
- DGPS accuracy
- Standard NMEA messages
- PPS timing

Driver Vehicle Interface

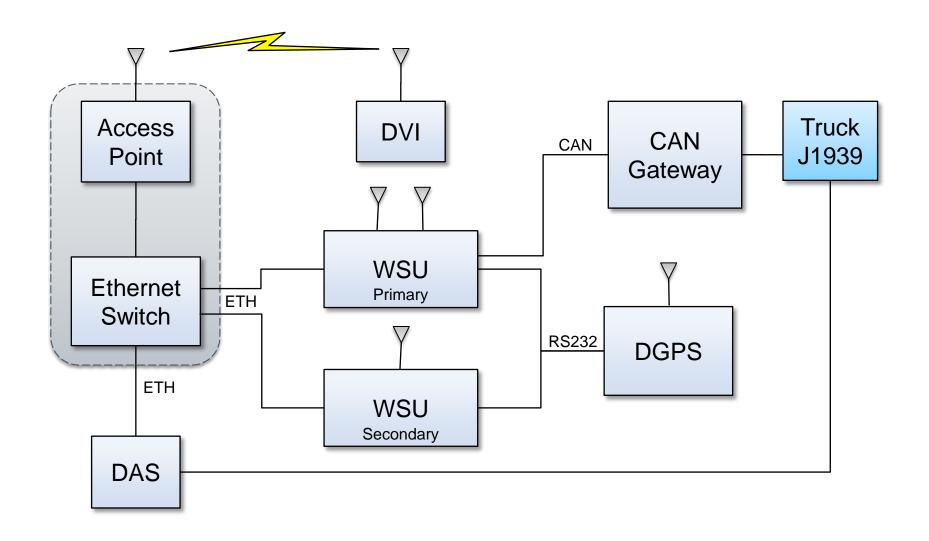






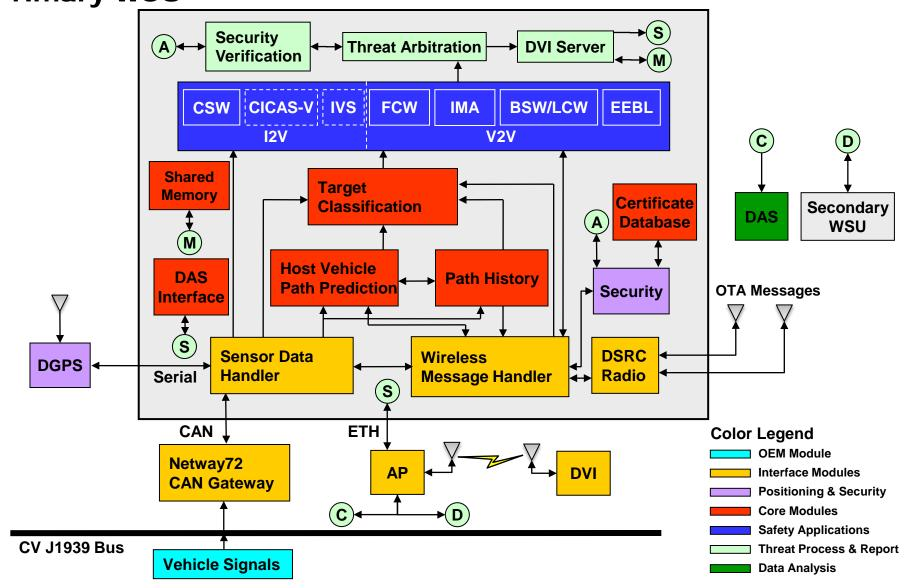


CCV OBE System Architecture



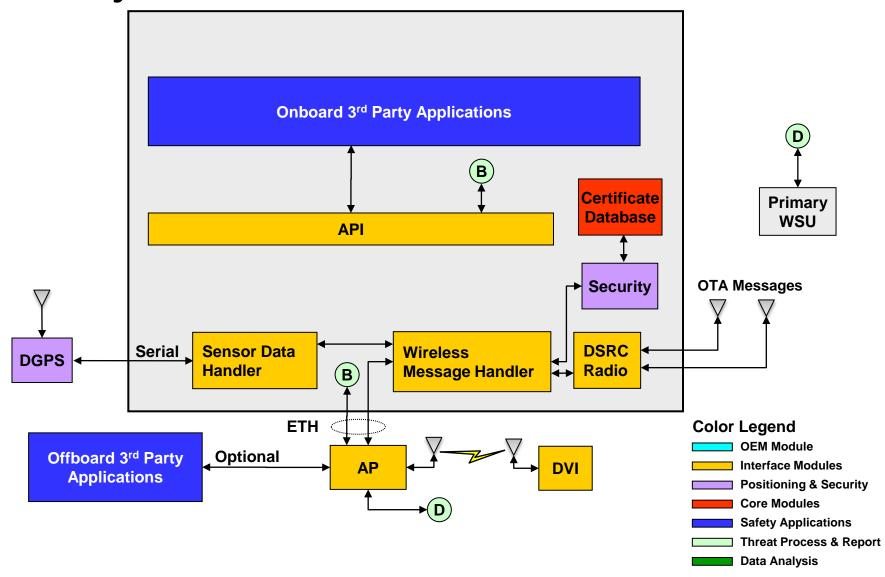


Primary WSU





Secondary WSU





Safety Applications

Vehicle to Vehicle (V2V)

- Forward Collision Warning
- Lane Change Assist
- Intersection Movement Assist
- Electronic Emergency Brake Light (EEBL)

Vehicle to Infrastructure (V2I)

- Curve Overspeed Warning (spline, speed distribution, or min curve speed methods)
- In-vehicle signage applications (speed limit, construction zone, or other)

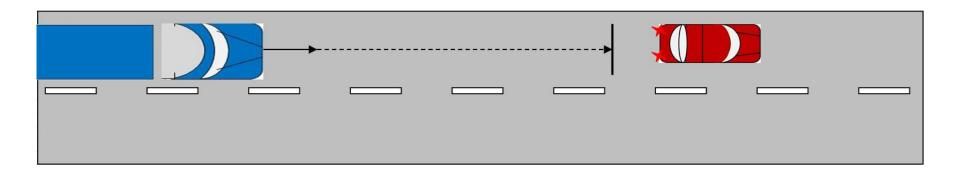




Forward Collision Warning

Helps drivers avoid or mitigate rear-end vehicle collisions in the forward path of travel

- Remote vehicle (RV) must be ahead of host vehicle (HV)
- HV above minimum speed threshold
- Two threat levels when range less than threshold
- Warning suppressed if HV brake applied

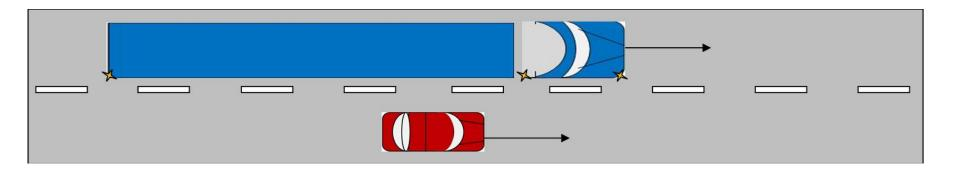




Blind Spot Warning/Lane Change Warning

Helps drivers avoid or mitigate collisions with vehicles in or approaching blind spot

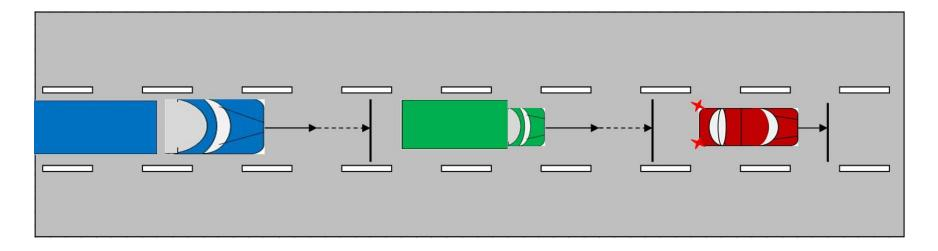
- RV must be behind left or behind right to be in blind spot zone
- HV and RV must be above minimum speed threshold
- Two threat levels depending on use of turn signal and RV in or approaching applicable blind spot



Emergency Electronic Brake Lights

Helps drivers avoid or mitigate rear-end collisions with braking vehicles in the forward path of travel

- RV broadcasts hard brake event and must be ahead, ahead left, or ahead right of HV to be potential threat
- HV must be above minimum speed threshold
- Two threat levels depending on range, RV deceleration, and zone
- Warning suppressed if sufficient HV brake applied



Intersection Movement Assist

Helps drivers avoid or mitigate vehicle collisions at stop sign controlled and uncontrolled intersections

- Vehicles must be intersecting left or right
- Vehicle 1 braking or creeping forward
- Two threat levels depending on scenario
- Warning suppressed if speeds or paths altered enough to avoid collision

