# The National Map Users Conference & USGS Geographic Information Science (GIS) Workshop

#### Welcome to Denver!

#### Schedule at a Glance

#### Tuesday May 10 - GIS Workshop, National Training Center DFC

```
08:00 Session 1
```

09:45 Break

10:15 Session 2

12:00 Lunch

01:30 Session 3

03:15 Break

03:45 Session 4

05:30 Break

07:00 GIS Olympics - Denver Marriott West

#### Wednesday May 11 - GIS Workshop, National Training Center DFC

08:00 Session 1

09:45 Break

10:15 Session 2

12:00 Lunch

01:30 Session 3

03:15 Break

03:45 Session 4

05:30 Break

06:00 Poster Session - Denver Marriott West

#### Thursday May 12 - TNM Users Conference, Denver Marriott West

08:30 Plenary Session

11:00 Panel Discussions

12:00 Lunch

01:30 Concurrent Session Presentations

05:00 Break

05:30 Award Presentation

06:00 Post-Award Ceremony

#### Friday May 13 – TNM Users Conference, Denver Marriott West

08:00 Plenary Session

10:00 Concurrent Session Presentations

11:30 Lunch

12:45 Concurrent Session Presentations

02:15 Break & Closing

03:30 Golf Tournament – Homestead Golf Course

#### **Conference Hotel**

Denver Marriott West 1717 Denver West Boulevard Golden, CO 80401

303-279-9100, toll free: 1-888-238-1803

http://www.marriott.com/hotels/travel/denwe-denver-marriott-west/

#### Shuttle from airport to hotel

SuperShuttle is offering a discount for conference attendees. One-way: \$25, Round-trip: \$50. The discount will be available from May 6 to May 16. Go to this website <a href="http://www.supershuttle.com/Sales/USGS.html">http://www.supershuttle.com/Sales/USGS.html</a> and use the code **UDLSC**.

#### **Driving directions from Denver International Airport (approx. 35 miles)**

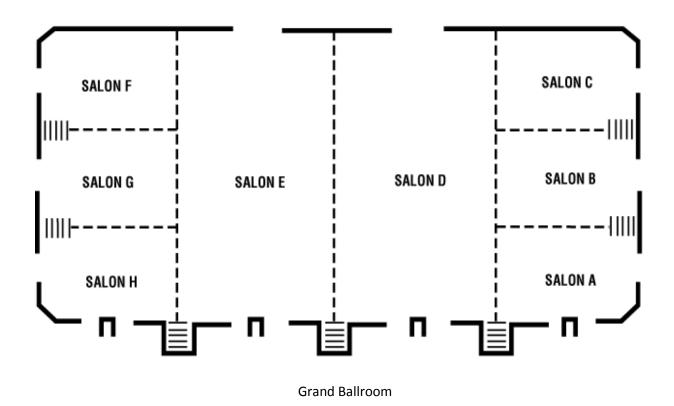
Take I-70 West to Exit 263 (Denver West/Colorado Mills Parkway). From the off-ramp turn right onto Denver West Marriott Blvd. Turn left at the next light onto Denver West Parkway. Turn left into hotel parking lot



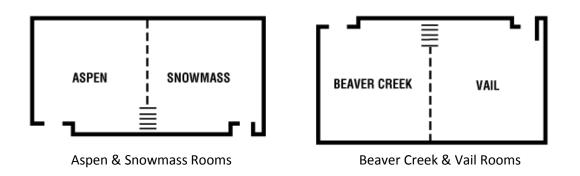


# **Floor Plan for Hotel Meeting Rooms**

## **Lobby Level (entrance level)**



# First Floor (one level below lobby)



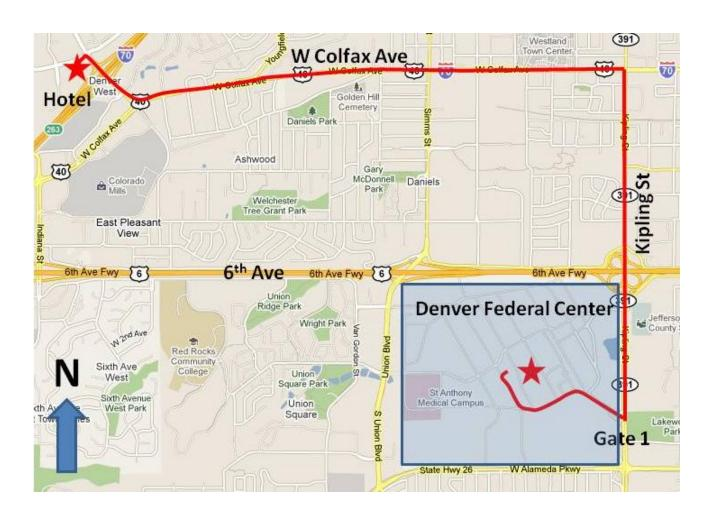
## From the Denver Marriott West to the Denver Federal Center (DFC)

## **Entry to the Denver Federal Center (DFC)**

The DFC is a secure site and identification is required for all persons entering. Federal employees with valid IDs may enter through any gate. All other visitors must enter through **Gate 1** and show a valid ID such as a driver's license.

#### **Shuttle**

There will be a complimentary shuttle from the hotel to the DFC at **7:00am, 7:20am,** and **7:40am** on Tuesday and Wednesday (May 10 - 11). A return shuttle from the DFC to the hotel will run those two days at **5:35pm** and **5:45pm**.



## National Training Center (Building 53), Denver Federal Center

#### **Shuttle**

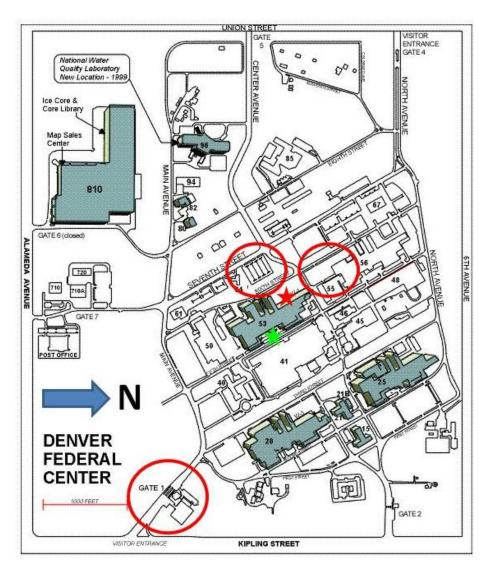
There will be a complimentary shuttle from the hotel to the DFC at **7:00am**, **7:20am**, and **7:40am** on Tuesday and Wednesday (May 10 - 11). The shuttle will drop off by entrance **W4**. A return shuttle from the DFC to the hotel will run those two days at **5:35pm** and **5:45pm** which will depart from the east side of Building 53, between doors **E18** and **E19** (located by the green star on the map below).

#### Parking and Entry into Building 53

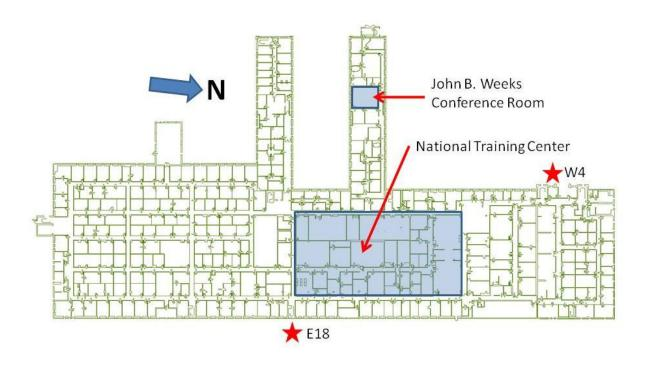
The closest parking lots to Building 53 (identified by the two smaller red circles) are north (accessible from 7<sup>th</sup> Street) and northeast (accessible from 6<sup>th</sup> Street). Visitors must enter through door **W4** (located by the red star on the map below) and sign in with the guard.

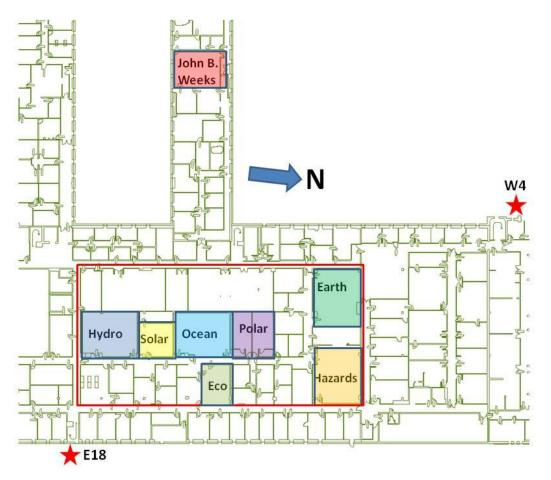
#### Registration

Registration for the USGS GIS Workshop will be in the **Eco** room at the National Training Center starting at **7:00am** both Tuesday and Wednesday.



# Floor Plan for Building 53, 2nd Floor





## **Nearby Restaurants to the Hotel**

#### **Denver Marriott West**

Allie's American Grill Starbucks Coffee Café Blue Mesa Sports Grill

#### **Denver West**

 $\frac{\text{http://www.denverwest.com/knowlet/knowlet.cfm?action=viewvision\&knowletID=1206\&root$ 

Macaroni Grill Outback Steakhouse On the Border Mimi's Café

#### **Colorado Mills Mall**

http://www.simon.com/mall/?id=1237

The Keg Steakhouse & Bar California Pizza Kitchen Chili's Too Johnny Rockets McGrath's Fish House Yard House



## **Nearby Restaurants to the Denver Federal Center**

## **Union Blvd (just west of the Denver Federal Center)**

Lonestar Steakhouse

El Corazon

Union 240

Café Bisque

Ghin/TukTuk Thai

Subway

Jason's Deli

Chads

Jose O'Shea's

Le Peep

Wendy's

**Good Times** 

**Mad Greens** 

Anthony's Pizza

El Jimador

Union Brasserie

## Belmar (SW corner of Wadsworth Blvd & Alameda Ave) http://www.belmarcolorado.com/

P.F. Changs

Baker Street Pub & Grill

**Elephant Bar Restaurant** 

Las Margaritas Restaurant & Cantina

Little India Restaurant & Bar

Ted's Montana Grill

The Rock Wood Fired Pizza & Spirits

Wasabi Sushi Bar



### Things to Do

Red Rocks Amphitheatre - <a href="http://www.redrocksonline.com/">http://www.redrocksonline.com/</a>

MillerCoors Brewery Tour - www.millercoors.com/golden-brewery-tour.aspx

Colorado Mills Mall - <a href="http://www.simon.com/mall/?id=1237">http://www.simon.com/mall/?id=1237</a>

Rocky Mountain National Park - <a href="http://www.nps.gov/romo/index.htm">http://www.nps.gov/romo/index.htm</a>

Air Force Academy - <a href="http://www.usafa.af.mil/information/visitors/">http://www.usafa.af.mil/information/visitors/</a>

Denver Zoo - http://www.denverzoo.org/visitors/index.asp

Colorado Rockies Baseball - http://colorado.rockies.mlb.com/index.jsp?c id=col

Downtown Denver - <a href="http://www.denver.org/">http://www.denver.org/</a>

Heritage Square Village & Music Hall - http://www.heritagesquare.info/

#### The Weather in Denver

May is the wettest month of the year in Denver (average 2.32 inches of precipitation). It can be 80+ degrees one day and snowing the next. It is not unusual to use the heater and the air conditioner in the same day. We recommend layers, lots of layers...

Average Temperatures for May:

Low 44° High 71°

You can check out the forecast for Denver at the National Weather Service (<a href="http://www.nws.noaa.gov/">http://www.nws.noaa.gov/</a>).

## The Mile High City

The Mile High City really is a mile high (5280 ft). Adjusting to the higher altitude may be difficult for out-of-town visitors. Here are a few tips for staying healthy during your trip:

- **Slow down and breathe** The air is thinner here and you may find yourself short of breath doing even the simplest of things. Just take it slow and breathe deeply.
- **Stay hydrated!** The air is much drier in Denver than many other places. Be sure to stay hydrated. Your body may need twice as much water as you are used to while you are here.
- **Use that sunscreen** At higher altitudes the sun's rays are not filtered as much by the atmosphere. Consequently it is deceptively easy to get a sunburn here, even in cooler weather. Be prepared to use sunscreen if you plan on being outside for any length of time.